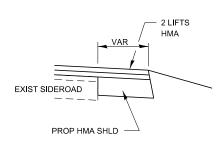
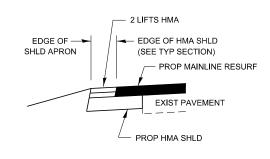


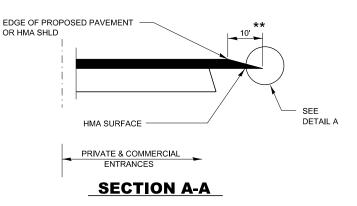
# END OF RADIUS 20' VAR PROP MAINLINE RESURF EXIST SIDEROAD EXIST PAV'T SEE DETAIL A SECTION B-B



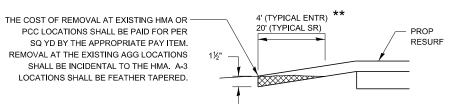
### **SECTION C-C**



SECTION D-D



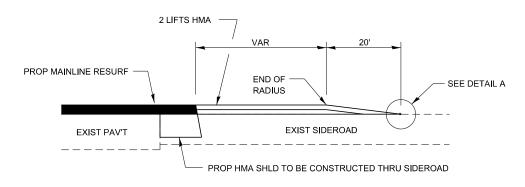
# **DETAILS AT ENTRANCES**



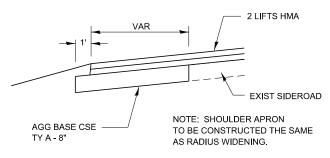
**DETAIL A** 

\*\* PROPOSED HMA RESURFACING AT PUBLIC EDUCATIONAL FACILITY ENTRANCES SHALL BE EXTENDED TO THE RIGHT-OF-WAY LIMITS.

### SIDEROAD DETAIL



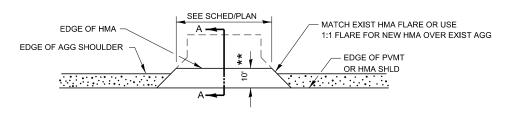
### **SECTION E-E**



**SECTION F-F** 

## **DESIGNER NOTES:**

- 1. THIS IS FOR USE ON RURAL RESURFACINGS WHEN SIDEROAD RADII ARE TO BE RECONSTRUCTED.
- 2. THE ADEQUACY OF SIDEROADS SHALL BE VERIFIED IN THE FIELD. SIDEROAD RECONSTRUCTION MAY BE REQUIRED.
- 3. INCREASING THE HMA SHOULDER THICKNESS MAY BE REQUIRED AT HIGH VOLUME SIDEROADS.
- 4. ALL ENTRANCE AND SIDEROAD WIDTHS, EXISTING MATERIAL TYPE, AND QUANTITIES MUST BE SHOWN IN THE SCHEDULE OR ON THE PLAN VIEW SHEETS.



### **PLAN AT PRIVATE & COMMERCIAL ENTRANCES**

(DO NOT RESURFACE FIELD ENTRANCES)

406-3

USER NAME = ronald.pohar	DESIGNED -	REVISED -							F.A. RTF	SECTION	COUNTY TOTAL SHEET
	DRAWN -	REVISED -	STATE OF ILLINOIS						1112		5/122/3 //3/
PLOT SCALE = 100.000 ' / in.	CHECKED -	REVISED -	DEPARTMENT OF TRANSPORTATION								CONTRACT NO.
PLOT DATE = 3/15/2024	DATE -	REVISED -		SCALE:	SHEET	OF	SHEETS STA.	TO STA.		ILLINOIS FED. AID PROJECT	