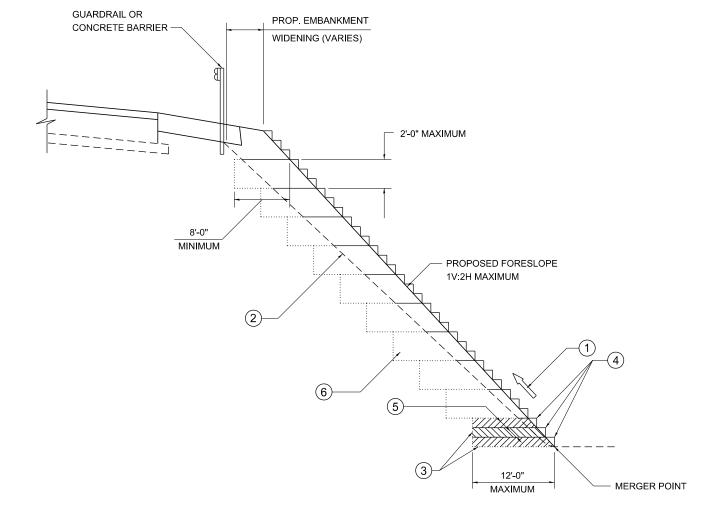


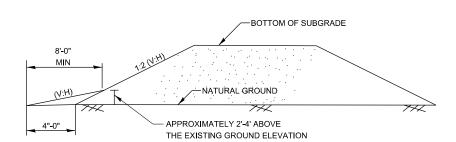
## **SETTLEMENT PLATFORM DETAIL**



## TYPICAL BENCHING DETAIL FOR EMBANKMENT

#### NOTES:

- CONSTRUCT SUCCEEDING BENCH CUTS AND EMBANKMENT PLACEMENT AND COMPACTION FROM BOTTOM TO TOP IN STAIRSTEP FASHION.
- 2 EXISTING FORESLOPE PREPARED IN ACCORDANCE WITH ARTICLE 205.03 OF THE STANDARD SPECIFICATIONS.
- (3) BENCH CUT EXISTING SLOPE TYPICAL FOR EACH STEP.
- (4) TRIM TO FINAL SLOPE.
- (5) EQUAL 8-INCH LIFTS OF EMBANKMENT COMPACTED IN ACCORDANCE WITH ARTICLE 205.05 OF THE STANDARD SPECIFICATIONS.
- 6 EXCAVATION OF BENCH CUTS WITHIN EXISTING EMBANKMENT WILL BE INCLUDED IN THE COST OF FURNISHED EXCAVATION.
- SLOPES SHALL BE BENCHED ACCORDING TO THIS DETAIL WHEN THE SLOPE IS STEEPER THAN 1V:4H AND THE HEIGHT IS GREATER THAN 5'.



#### **SECTION A-A**

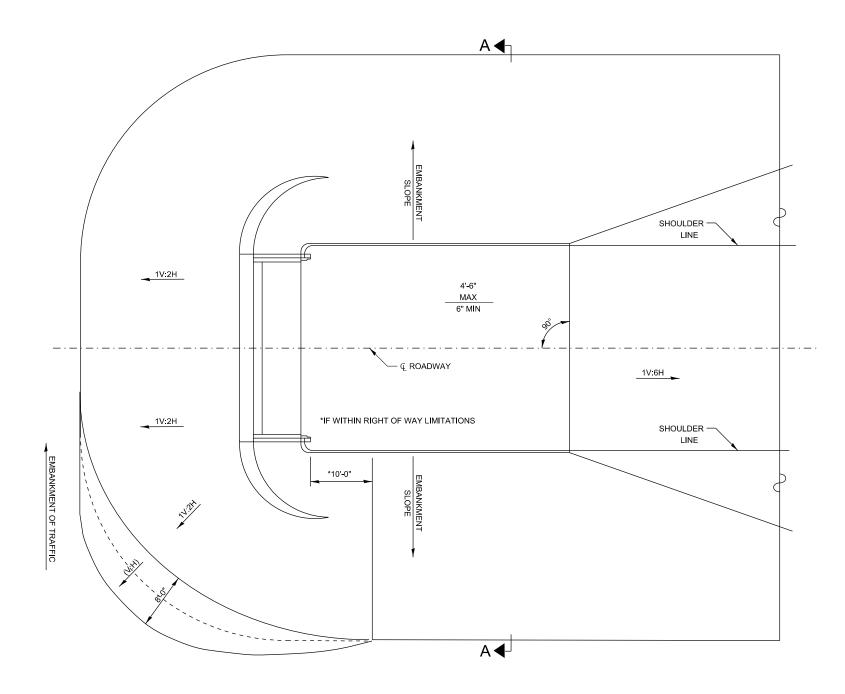
#### NOTES

- APPLIES TO STRAIGHT OR SKEWED SINGLE STRUCTURES.
- UNDER RESTRICTIVE CONDITIONS, A 1:4 CAN BE USED FOR ANY FACILITY TYPE. SEE FIGURES 3.14.1-1 AND 3.14.1-2 OF THE BRIDGE MANUAL
- BRIDGE MANUAL.

   PER BDE 38-4.C, THE RECOMMENDED TRANSVERSE SLOPES ARE AS FOLLOWES.

TYPE OF FACILITY	DESIRABLE (V:H)	ACCEPTABLE (V:H)
FREEWAYS	1:10	1:6
RURAL NON-FREEWAYS*	1:10	1:6
URBAN NON-FREEWAYS*	1:6	1:4
URBAN NON-FREEWAYS**	1:6	1:4

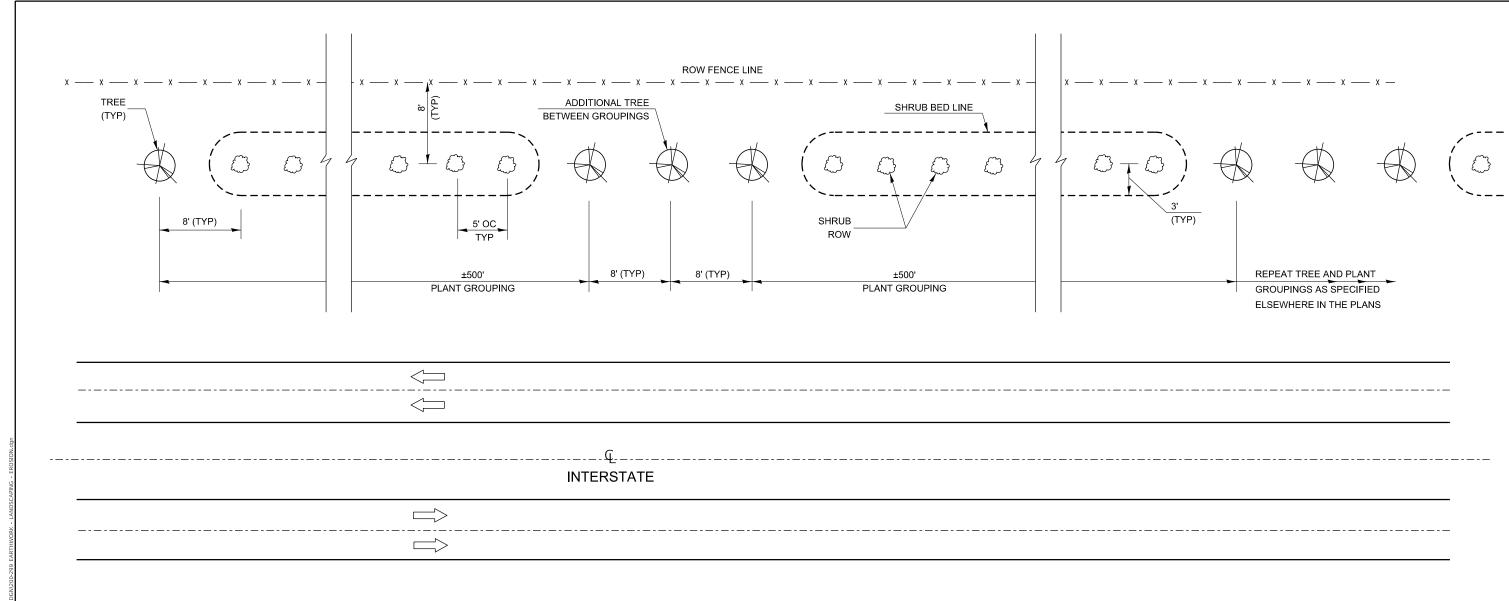
- \* DESIGN SPEED (V) GREATER THAN OR EQUAL TO 50 MPH.
- \*\* DESIGN SPEED (V) LESS THAN OR EQUAL TO 45 MPH.



#### **EMBANKMENT CONE DETAIL**

205-5

USER NAME = ronald.pohar	DESIGNED -	REVISED -								F.A. RTE	SECTION	COUNTY	TOTAL SHEET
	DRAWN -	REVISED -	STATE OF ILLINOIS							IVIE.			SHEETS NO.
PLOT SCALE = 100.000 / in.	CHECKED -	REVISED -	DEPARTMENT OF TRANSPORTATION									CONTRACT	NO.
PLOT DATE = 3/14/2024	DATE -	REVISED -		SCALE:	SHEET	OF	SHEETS	STA.	TO STA.		ILLINOIS FED. 4	ID PROJECT	



## TREE AND SHRUB PLACEMENT DETAIL

#### **NOTES**

FOR E-W ROADWAYS, PLACE PLANTINGS NORTH OF HIGHWAY FOR N-S ROADWAYS, PLACE PLANTINGS WEST OF HIGHWAY

PLACEMENT OF SHRUBS AND TREES SHALL NOT INTERFERE WITH EXISTING PREVIOUSLY DEPARTMENT PLANTED SHRUB OR TREE LINES

EXACT LOCATIONS TO BE DETERMINED BY THE ENGINEER

USE EXISTING SNOW FENCE LOCATIONS AS A GUIDE FOR PROPOSED PLANTING LOCATIONS

ONE  $\pm 500^{\circ}$  PLANT GROUPING SHALL CONSIST OF 2 TREES AND APPROXIMATELY 97 SHRUBS

ONLY ONE TYPE OF SHRUB SHALL BE USED PER EACH  $\pm 500^{\circ}$  PLANT GROUPING

**DESIGNER NOTE:** 

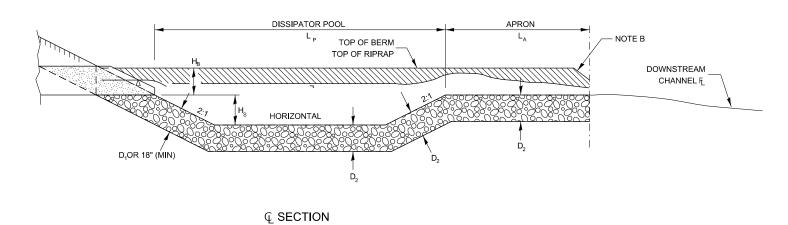
PLANS MUST INCLUDE A PLANTING SCHEDULE

253-3

## **NOT TO SCALE**

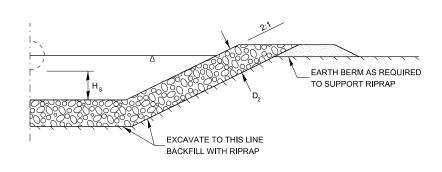
USER NAME = ronald.pohar	DESIGNED -	REVISED -								F.A.	SECTION	COUNTY TOTAL SHEET
	DRAWN -	REVISED -	STATE OF ILLINOIS							TATE:		SHEETS NO.
PLOT SCALE = 100.000 ' / in.	CHECKED -	REVISED -	DEPARTMENT OF TRANSPORTATION									CONTRACT NO.
PLOT DATE = 3/14/2024	DATE -	REVISED -		SCALE:	SHEET	OF	SHEETS	STA.	TO STA.		ILLINOIS FED. A	D PROJECT

FILE NAME: pw://lidot.pw/bentley.com

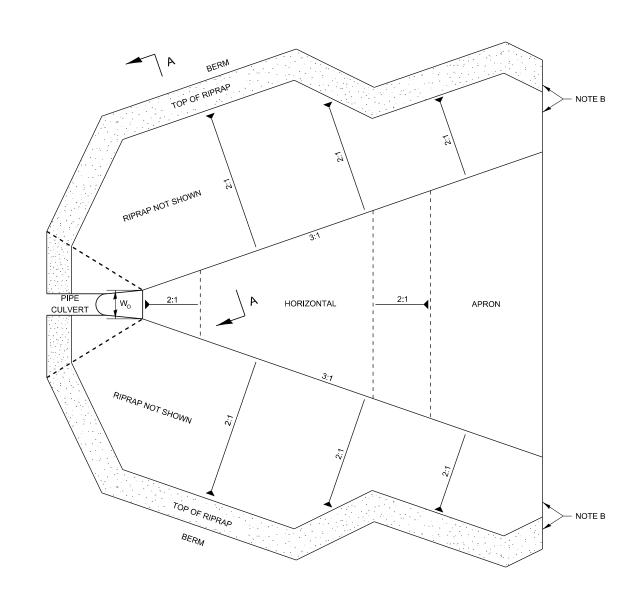


STATION	W <sub>o</sub>	L <sub>P</sub>	LA	Hs	Нв	D <sub>1</sub>	D <sub>2</sub>

NOTE B: WARP BASIN TO CONFORM TO NATURAL STREAM CHANNEL.



SECTION A-A

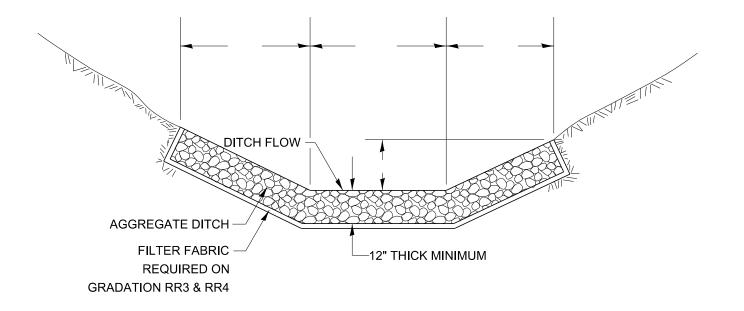


TOP VIEW

### RIPWRAPPED CULVERT ENERGY BASIN DETAIL

281-1

USER NAME = ronald.pohar	DESIGNED -	REVISED -								F.A. RTF	SECTION	COUNTY	TOTAL SHEET
	DRAWN -	REVISED -	STATE OF ILLINOIS							NIL.			3112213 1131
PLOT SCALE = 100.000 ' / in.	CHECKED -	REVISED -	DEPARTMENT OF TRANSPORTATION									CONTRACT	NO.
PLOT DATE = 3/14/2024	DATE -	REVISED -		SCALE:	SHEET	OF	SHEETS ST	TA.	TO STA.		ILLINOIS FED. A	ID PROJECT	



CLASS WILL BE REQUIRED ON THIS PROJECT AT THE LOCATION SHOWN ON THE PLANS.

# AGGREGATE DITCH FOR FLEXIBLE DITCH LINING

#### **DESIGNER NOTES:**

- 1) CLASS A3 OR A4 CAN BE USED FOR DITCH LINING. USE A4 FOR VELOCITIES GREATER THAN 12 FPS. A3 MAY BE USED AS AN ALTERNATE TO FIBERMAT.
- 2) INCLUDE PAY ITEM FOR FILTER FABRIC FOR USE WITH RIPRAP. NOTE THE SPECIFICATION BOOK DOES NOT REQUIRE FABRIC ON A3 BUT INCLUDE IT WHEN USING THIS STANDARD.
- 3) EXAMPLE: CLASS A4 MEANS A QUALITY AND GRADATION RR 3. SEE ARTICLE 1005.01 FOR SIZE.
- 4) REMEMBER TO FILL IN THE DIMENSIONS ON THE DITCH SECTION ABOVE.
- 5) ADD THE CLASS A3 OR A4 TO THE NOTE ON THE BOTTOM RIGHT.