INDEX OF SHEETS				
SHT NO	TITLE			
1	COVER SHEET			
2	HIGHWAY STANDARDS & UTILITIES			
3	GENERAL NOTES			
4-6	SUMMARY OF QUANTITIES			
7-12	SCHEDULES OF QUANTITIES			
13-16	TYPICAL SECTIONS			
17-23	TYPICAL DETAILS			
24	HORIZONTAL AND VERTICAL CONTROL			
25-30	RIGHT-OF-WAY PLANS			
31-41	TRAFFIC CONTROL PLANS			
42-44	RFMOVAL PLANS			
45-55	PLAN AND PROFILES			
56-61	INTERSECTIONS DETAILS			
62-70	ADA DETAILS			
71-72	PAVEMENT MARKING & SIGNING PLANS			
73-81	UTILITY PLAN AND PROFILES			
82	GRANT ST. WATER MAIN REPLACEMENT			
83-84	STORM WATER POLLUTION CONTROL			
85-107	CROSS SECTIONS			

081-005060 FULL SIZE PLANS HAVE BEEN PREPARED USING STANDARD LICENSED ENGINEERING SCALES, REDUCED SIZED PLANS WILL NOT CONFORM STRUCTURAL TO STANDARD SCALES. IN MAKING MEASUREMENTS ON REDUCED ENGINEER PLANS, THE ABOVE SCALES MAY BE USED EAST MOLINE JOINT UTILITY LOCATION INFORMATION FOR EXCAVATION

1-800-892-0123 OR 811



provide professional engineering and surveying services. A copy of these procedures is available from the safety officer. IMEG CORP. personnel are not trained in contractor (construction) safety and CATALOG NO. 03156-00 compliance procedures. The methods and means to comply with

IMEG CORP. has adopted safety procedures for its employees who

STATE OF ILLINOIS

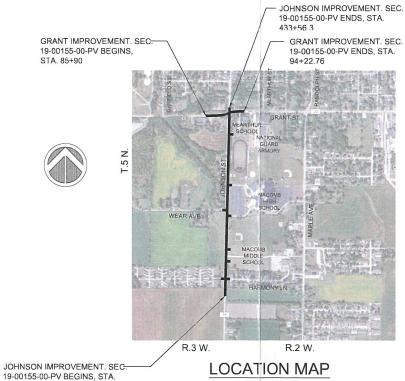
DEPARTMENT OF TRANSPORTATION

PROPOSED HIGHWAY PLANS

JOHNSON STREET RECONSTRUCTION SECTION 19-00155-00-PV PROJECT #11SC(152)

MACOMB, ILLINOIS

McDONOUGH COUNTY --- C-94-042-21



LOCATION MAP

(NOT TO SCALE) GROSS LENGTH OF PROJECT = 4149.06 FT = 0.785 MILE NET LENGTH OF PROJECT = 4149.06 FT = 0.785 MILE

DESIGN ADT: 4640 (2042) RTE CLASS: (JOHNSON) MAJOR COLLECTOR

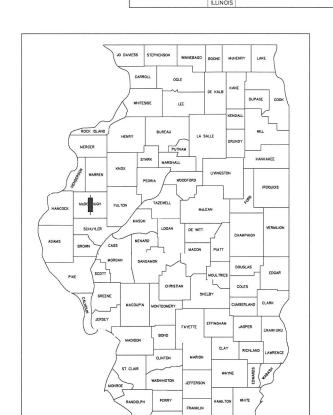
(GRANT) MINOR ARTERIAL

DESIGN SPEED: 30 MPH

DIVISION of HIGHWAYS
Dept. of Transportation JAN 24 2023

06-16-2023 LETTING ITEM 095






SECTION 19-00157-00-SW

McARTHUR ST & GRANT ST

McDONOUGH 107

CONTRACT NO. 89809



LOCATION OF SECTION INDICATED THUS: -



PRINTED BY THE AUTHORITY OF THE STATE OF ILLINOIS



714 F., Jackson Street Macomb, Illinois 61455 PH. (309) 833-4594 www.imegcorp.com

CONTRACT NO. 89809 construction site safety are the sole responsibility of the contractor

HIGHWAY STANDARD

No.	LIST OF STATE HIGHWAY STANDARDS No. Standard				
000001-08	Standard Symbols, Abbreviations and Patterns				
001001-02	Areas of Reinforcement Bars				
001006	Decimal of an Inch and of a Foot				
280001-07	Temporary Erosion Control System				
420001-10	Pavement Joints				
420106-07	36' Jointed PCC Pavement				
420111-04	PCC Pavement Roundouts				
424001-11	Perpendicular Curb Ramps for Sidewalks				
424011-04	Corner Parallel Curb Ramps for Sidewalks				
542301-03	Precast Reinforced Concrete Flared End Section				
542306-03	Precast Reinforced Concrete Elliptical Flared End Section				
542401-04	Metal Flared End Sections for Pipe Culverts				
542546-01	Flush Inlet Box for Median				
602006-04	Catch Basin, Type B				
602301-04	Inlet, Type A				
602306-03	Inlet, Type B				
602401-07	Precast Manhole, Type A, 4' Diameter				
602402-03	Precast Manhole, Type A, 5' Diameter				
602406-11	Precast Manhole, Type A, 6' Diameter				
602411-09	Precast Manhole, Type A, 7' Diameter				
602416-09	Precast Manhole, Type A, 8' Diameter				
602601-06	Precast Reinforced Concrete Flat Slab Top				
602701-02	Manhole Steps				
604001-05	Frame and Lids, Type 1				
604006-05	Frame and Grate, Type 3				
604036-03	Grate, Type 8				
604106-01	Median Inlet for 36 in RC Pipe				
606001-08	Concrete Curb Type B and Combination Concrete Curb and Gutter				
606006-04	Outlet for Concrete Curb and Gutter, Type B-6.24				
664001-02	Chain Link Fence				
665001-02	Woven Wire Fence				
667101-02					
701001-02	Permanent Survey Markers Off Bood Operations, 21, 234, More Than 15' Away				
	Off-Road Operations, 2L, 2W, More Than 15' Away				
701006-05 701301-04	Off-Road Operations, 2L, 2W, 15' to 24" From Pavement Edge				
	Lane Closure, 2L, 2W, Short Time Operations				
701311-03	Lane Closure, 2L, 2W, Moving Operations - Day Only				
701501-06	Urban Lane Closure, 2L, 2W, Undivided				
701701-10	Urban Lane Closure, Multilane Intersection				
701801-06	Sidewalk, Corner or Crosswalk Closure				
701901-08	Traffic Control Devices				
720001-01	Sign Panel Mounting Details				
720006-04	Sign Panel Erection Details				
720011-01	Metal Posts for Signs, Markers and Delineators				
729001-01	Applications of Types A and B Metal Posts (For Signs & Markers)				
780001-05	Typical Pavement Markings				
BLR 21-9	Typical Application of Traffic Control Devices for Construction on Rural Local Highways				

	LIST OF DISTRICT 4 STANDARDS		
No.	DISTRICT STANDARD		
423001-D4	SUBURBAN ENTRANCES WITH CURBED RADII		
542016-D4	PIPE CULVERT EXTENSION COLLAR (WITHOUT END SECTION)		
602021-D4	INLET-MANHOLE, TYPE G-1		
602101-D4	PRECAST REINFORCED CONCRETE FLAT TOP FOR INLET-MANHOLE TYPE G-1 AND TYPE G-1, SPECIAL		
604001-D4	FRAME AND GRATES FOR TYPE G-1 AND TYPE G-1, SPECIAL DRAINAGE STRUCTURES		
780001-D4	TYPICAL PAVEMENT MARKINGS		

WATER:

CITY OF MACOMB

SANITARY SEWER:

CITY OF MACOMB

COMMUNICATIONS

(309) 836-3916

(309) 833-2088

TELEPHONE:

(217) 243-0299

(888) 659-4540

TELEPHONE /

McDONOUGH TELEPHONE (309) 776-3211

ELECTRIC: **AMEREN**

CABLE

(888) 789-2477

TELEVISION: COMCAST

(309) 833-4539

FRONTIER

GAS

AMEREN

FIBER:

STATE OF ILLINOIS DEPARTMENT OF TRANSPORTATION

HIGHWAY STANDARDS & UTILITIES JOHNSON STREET RECONSTRUCTION SHEET NO. 2 OF 107 SHEETS

19-00155-00-PV JOHNSON ST & GRANT ST ILLINOIS PROJECT NO. 11SC(152)

— CONSTRUCTION LIMITS

UTILITY NOTE PROPOSED THE locations of those buried and above ground utilities shown are approximate, are shown for contractor informational use only, and are not to be referenced for construction purposes. The implied presence or absence of utilities is not to be construed by the owner, engineer, contractor, or subcontractors to be an accurate and complete representation of utilities that may or may not exist on the construction site. Buried and above ground utility location, identification, and marking are the sole responsibility of the contractor. Rerouting, disconnection, protection, etc. of any utility <u>must</u> be coordinated between the contractor, utility company and owner. Site safety, including the avoidance of hazards associated with buried and aboveground utilities, remains the sole responsibility of the contractor. **T**

EXISTING	
	STORM MANHOLE
	STORM INLET
\bigcirc	STORM INLET
\triangleleft	FLARED END SECTION
\bigcirc	SANITARY MANHOLE
0	SANITARY/STORM CLEANOUT
\bowtie	WATER VALVE
\nearrow	HYDRANT
W	WATER METER
₩	WATER SERVICE
-0-	POWER POLE
	POWER POLE W/ LIGHT
\leftarrow	GUY WIRE
Н	HANDHOLE
\otimes	GAS VALVE
	MAIL BOX
	SIGNS
12"	CONIFER TREE
12"	DECIDUOUS TREE
	BUSH/SHRUB
	CONTROL POINT
	RAILROAD SPIKE, FOUND
•	5/8" DIA. REBAR, FOUND
	1/2" SQ. PIN, FOUND
•	P.K. NAIL, FOUND
	PIPE, FOUND
	CONCRETE MONUMENT, FOUND

BENCHMARK

SOIL BORING HOLE

SECTION CORNER

SPOT ELEVATION

DRAINAGE SLOPE

LEGEND

		LOT LINE
		CENTERLINE
		UNDERLYING LOT LINE
		EASEMENT LINE
		SECTION LINE
		R.O.W. LINE
	—(—(—	SANITARY SEWER
		STORM SEWER
		PIPE UNDERDRAIN
	W	WATER LINE
	— w — w — w —	ABANDONED WATER LINE
	——E ———E ———	UNDERGROUND ELECTRIC
		GAS LINE
	—TV —TV —	TELEVISION LINE
	—	TELEPHONE LINE
	FOCFOC	FIBER OPTIC CABLE
		WIRE FENCE
//		SILT FENCE
100		CONTOUR
	. ~ .	TREE LINE
		TRACKS

×100.00

|/80001-D4 |TYPICAL PAVEIMENT MAKKINGS

USER NAME = TAB	DESIGNED — LRR/MJC	REVISED — -
	DRAWN — TAB	REVISED — ·
PLOT SCALE =	CHECKED — MJR/TAB	REVISED — ·
PLOT DATE = $01/11/2023$	DATE - 01/11/2023	REVISED - ·

AVAILABILITY OF ELECTRONIC FILES

after contract award. If there is a conflict between the electronic files and the printed contract plans and documents, the printed contract plans and documents shall take precedence over the electronic files. The Contractor shall accept all risk associated with using the electronic files and shall hold the Department harmless for any errors or omissions in the electronic files and the data contained therein. Errors or delays resulting from the use of the electronic files by the Contractor shall not result in an extension of time for any interim or final completion date or shall not be considered cause for additional compensation. The Contractor shall not use, share, or distribute these electronic files except for the purpose of constructing this contract. Any claims by third parties due to use or errors shall be the sole responsibility of the Contractor. The Contractor shall include this disclaimer with the transfer of these electronic files to any other parties and shall include appropriate language binding them to similar responsibilities.

Autocad Civil 3D files of this project will be made available to the Contractor

TREE REMOVAL - UTILITY RELOCATION

Tree removal may be necessary prior to utility companies being able to relocate their facilities outside the construction limits. The Contractor should coordinate any contract tree removal activities with the utility companies to eliminate conflicts and potential delays caused by utility tree removal activities or incomplete utility relocations.

TREE REMOVAL RESTRICTIONS

Due to the potential presence of endangered bats, no tree removal will be allowed on this project between April 1st and September 30th.

PLAN ELEVATIONS - U.S.G.S. MEAN SEA LEVEL DATUM

Use one of the following two options.

- 1. All elevations shown on the plans are established from U.S.G.S. mean sea level datum.
- 2. All elevations shown refer to U.S.G.S. datum at mean sea level unless otherwise noted.

TEMPORARY MATERIAL REQUIREMENTS - UTILITY AND DRIVEWAY CROSSINGS

Incidental hot—mix asphalt surface shall be used for all temporary side road crossings. Aggregate surface course may be used for all driveway crossings except during winter shutdown in accordance with Article 107.09.

ENVIRONMENTAL REVIEWS

Prior to the use of any proposed borrow areas, use areas (temporary access roads, detours, run—arounds, etc.) and/or waste areas, the Contractor shall file the required environmental resource request surveys according to Section 107.22 of the Standard Specifications. These surveys are required in order for the Department to conduct cultural and biological resource surveys for the proposed site.

The required environmental resource documentation shall include the following:

- •BDE Form 2289 (Borrow Site Review)
- •BDE Form 2290 (Waste/Use Area Review)
- A location map showing the size limits and location of the use area
- •Color photographs depicting the use area
- •Borrow Area Entry Agreement form -D4 Pl0101

Prior to any waste materials being removed from the construction site the required environmental resource surveys shall be obtained and filed by the Contractor. Excess waste products removed from the construction site shall be disposed of as required in Section 202.03 of the Standard Specifications.

Any protruding metal bars shall be removed prior to the disposal of broken concrete at approved disposal sites.

Please note that a minimum of four weeks shall be allowed for the District to obtain the required waste site environmental clearances and six weeks for the required borrow site environmental clearances

AGGREGATE FOR DRIVEWAY REPLACEMENT

The material used for construction of permanent aggregate driveways shall be gravel or crushed stone, as directed by the Engineer, to replace in kind the existing aggregate driveways. No additional compensation shall be provided for this requirement but shall be considered as included in the cost of the pay item for the aggregate as specified on the plans.

POLYMERIZED BITUMINOUS MATERIALS (TACK COAT) RATES

Surface Type Residual Rate
Milled (HMA or PCC) 0.08 lb/sf
Existing Pavement 0.08 lb/sf
Fog Coat (between lifts) 0.08 lb/sf

BUTT JOINT CUTTING TIME RESTRICTION

Butt joints shall not be milled more than three (3) days prior to placement of the HMA surface course.

FINAL FINISH ON P.C. CONCRETE PAVEMENT, TYPE B

A Type "B" final finish, obtained in accordance with Article 420.09(e)(2) of the Standard Specifications, shall be provided for the Portland Cement Concrete Payement

ORDERING LENGTH CONFIRMATION - DRAINAGE ITEMS

The Contractor shall consult with the Engineer in regard to the exact length of the box/pipe culverts, storm sewers, and/or pipe drains required prior to ordering these items.

EXISTING DRAINAGE PIPES CONNECTED TO NEW STRUCTURES

In accordance with Section 602 of the Standard Specifications, the connecting of existing drain tiles, pipe culverts, or storm sewers to the proposed drainage system structures will not be paid for separately but shall be considered as included in the pay items provided.

TRANSITION PAYMENT METHOD - NEW/OLD CONSTRUCTION

Ten feet (10 ft.) (3 m) transitions shall be used to match proposed items of work to existing items in the field unless otherwise shown. The transition shall be paid for at the contract unit price for the proposed item of work specified.

WOVEN WIRE FENCE REPLACEMENT COMMITMENT

The woven wire fence shall be installed prior to the removal of the existing farm fences. The Contractor shall provide a pull post at the intersection of new and existing fences. When so directed by the Engineer, the Contractor shall install the woven wire fence prior to commencing any other work in the area. The Contractor shall perform any clearing and minor grading as directed by the Engineer to provide a smooth ground surface for the proposed fence.

SETTING OF SECTION CORNER MONUMENTATION

All section corner locations on this project shall be located and verified by a licensed Land Surveyor prior to any removal work being performed. The Land Surveyor shall locate the existing section corners through courthouse research, personal knowledge or through the assistance of local firms performing Land Surveying in the area. If the section corner does not exist through either its physical location or through ties in the field it shall not be reset, there shall be no calculating of section corners onto a project required.

Once the paving and striping operations have been performed the section corner shall be reset at the direction of a licensed Land Surveyor. If any dimensions have been changed, it shall be the responsibility of the surveyor to file a new monument record in the appropriate courthouse.

A copy of all drawings or monument records produced from this project shall be sent to the Chief of Surveys, Illinois Department of Transportation, Region Three/District Four, Peoria, Illinois.

The supplying, drilling, setting of disks, professional services, labor and any other additional work required to perform this work shall be paid for under pay item for Permanent Survey Markers, Type I.

Refer to District Four CADD Standard 667101 for details

HOT-MIX ASPHALT REQUIREMENTS

MIXTURE USES	SURFACE COURSE
PG	64-22
DESIGN AIR VOIDS	4.0% @Ndes = 50
MIXTURE COMPOSITION	1 1 4 5
(GRADATION MIXTURE)) 12 9.5
FRICTION AGGREGATE	MIXTURE C
TRIGITON AGGREGATE	DOLOMITE OR 1/4")
MIXTURE WEIGHT	112 lb/SQ. YD./INCH
QUALITY MGMT PROGRA	M QCQA
SUBLOT SIZE	N/A

SCALE:

GENERAL NOTES

- 1. ALL IMPROVEMENTS SHOWN ON THESE ENGINEERING PLANS SHALL COMPLY WITH THE STANDARD SPECIFICATIONS FOR ROAD AND BRIDGE CONSTRUCTION IN ILLINOIS, ADOPTED JANUARY 1, 2022, SUPPLEMENTAL SPECIFICATIONS AND RECURRING SPECIAL PROVISIONS, STANDARDS OF THE ILLINOIS DEPARTMENT OF NATURAL RESOURCES, LATEST EDITION AND THE SPECIAL PROVISIONS PREPARED FOR THIS PROJECT..
- 5. ALL DEBRIS RESULTING FROM CONSTRUCTION OPERATIONS SHALL BE PROPERLY DISPOSED OF OFF-SITE AND IN ACCORDANCE WITH ALL APPLICABLE LAWS AND REGULATIONS.
- 6. LOCATION OF EXISTING UNDERGROUND UTILITIES ARE SHOWN ON PLANS FOR THE CONVENIENCE OF THE BIDDER ONLY. THE OWNER OR ENGINEER ASSUMES NO RESPONSIBILITY WHATSOEVER IN RESPECT TO THE ACCURACY OF THE INFORMATION SHOWN ON THE PLANS RELATIVE TO THE LOCATION OR SIZE. IT SHALL BE THE CONTRACTOR'S RESPONSIBILITY TO DETERMINE THE ACTUAL LOCATION OF ALL FACILITIES.
- 7. ALL WORK AND MATERIALS SHALL BE IN ACCORDANCE WITH CODE REQUIREMENTS.
- 8. THE CONTRACTOR SHALL BE REQUIRED TO MAKE ARRANGEMENTS FOR THE PROPER BRACING, SHORING AND OTHER REQUIRED PROTECTION OF ALL ROADWAYS, STRUCTURES, POLES, CABLES AND PIPE LINES, BEFORE CONSTRUCTION BEGINS.
- 9. TRENCH BACKFILL SHELL BE REQUIRED FOR ALL UTILITIES THAT ARE CONSTRUCTED UNDER OR WITHIN 2 FEET (2') OF THE EDGE OF PAVEMENTS, SIDEWALKS OR CURB AND GUTTER, TRENCH BACKFILL WILL BE CONSIDERED INCIDENTAL.
- 10. THE EDGES OF ALL IMPROVED SURFACES WHICH ARE DISTURBED DURING CONSTRUCTION SHALL BE SAW CUT PRIOR TO RESTORATION. ANY SAW CUTTING OR PAVEMENT PATCHES, BUTT JOINTS, CONCRETE CURBS, SIDEWALKS, OR ANY OTHER AREAS NECESSARY TO COMPLETE THIS PROJECT WILL NOT BE PAID FOR SEPARATELY BUT SHALL BE CONSIDERED INCIDENTAL TO CONSTRUCTION, UNLESS OTHERWISE SPECIFIED.
- 11. THE CONTRACTOR SHALL EXERCISE PROPER CAUTION TO PROTECT THE EXISTING IMPROVEMENTS.
 THE CONTRACTOR SHALL BE RESPONSIBLE FOR REPAIRING ANY DAMAGE.

ABBRE	BVIATIONS	SURVE	<u>Y</u>
AC B-B BIT BLDG C&G	ACRES BACK TO BACK BITUMINOUS BUILDING CURB AND GUTTER	BM PL ROW SEC UE	BENCHMARK PROPERTY LINE RIGHT OF WAY SECTION UTILITY EASEMENT
CL CONC CY DIA DRV E-E EL EX FL GRVL GUT L LF LS PCC PR PVMT R SF SHLD	CENTERLINE CONCRETE CUBIC YARD DELTA ANGLE DIAMETER DRIVEWAY EDGE TO EDGE ELEVATION EXISTING FLOWLINE GRAVEL GUTTER LENGTH LINEAL/LINEAR FEET LANDSCAPING PORTLAND CEMENT CONCRETE PROPOSED PAVEMENT RADIUS SQUARE FEET SHOULDER	UTILITII CO FES FH MH SAN STM UTIL WM PIPES CMP DIP HDPE INV PVC RCP	CLEANOUT FLARED END SECTION FIRE HYDRANT MANHOLE SANITARY STORM UTILITY WATER MAIN CORRUGATED METAL PIPE DUCTILE IRON PIPE HIGH DENSITY POLYETHYLENE PIPE INVERT POLYVINYL CHLORIDE PIPE REINFORCED CONCRETE PIPE
ST SW SY TC	STREET SIDEWALK SQUARE YARD TOP OF CURB	ALIGNNOS PC PI PT STA XSEC	MENT/PROFILE/XSECTIONS OFFSET POINT OF CURVATURE POINT OF INTERSECTION OF HORIZONTAL CURVE POINT OF TANGENCY STATION CROSS SECTION

RATE OF APPLICATION TABLE		
AGGREGATE (SURFACE, SHOULDERS, BASE COURSE OR BACKFILL)	1.8 TONS/CU YD	
STONE RIPRAP	1.35 TONS/CU YD	
SEEDING AREAS NITROGEN FERTILIZER NUTRIENT PHOSPHORUS FERTILIZER NUTRIENT POTASSIUM FERTILIZER NUTRIENT MULCH TEMPORARY EROSION CONTROL SEEDING	90 LBS/ACRE 90 LBS/ACRE 90 LBS/ACRE 2 TONS/ACRE 100 LBS/ACRE	



USER NAME = TAB	DESIGNED — LRR/MJC	REVISED — ·
	DRAWN — TAB	REVISED — -
PLOT SCALE =	CHECKED — MJR/TAB	REVISED — -
PLOT DATE = $01/11/2023$	DATE - 01/11/2023	REVISED — ·

STATE OF ILLINOIS
DEPARTMENT OF TRANSPORTATION

GENERAL NOTES
JOHNSON STREET RECONSTRUCTION
MACOMB, ILLINOIS

SHEET NO. 3 OF 107 SHEETS

F.A.U. RTE. SECTION COUNTY TOTAL SHEETS NO. 6926 19-00155-00-PV McDONOUGH 107 3

JOHNSON ST & GRANT ST CONTRACT NO. 89809

| ILLINOIS | PROJECT NO. 11SC(152)

	Pay Item	Description	Unit	Quantity	
Δ	20100110	TREE REMOVAL (6 TO 15 UNITS DIAMETER)	UNIT	124	
Δ	20100210	TREE REMOVAL (OVER 15 UNITS DIAMETER)	UNIT	632	
	20200100	EARTH EXCAVATION	CU YD	12,715	
	20400800	FURNISHED EXCAVATION	CU YD	1,446	
	20800150	TRENCH BACKFILL	CU YD	731	
	20900110	POROUS GRANULAR BACKFILL	CU YD	59	***
	21001000	GEOTECHNICAL FABRIC FOR GROUND STABILIZATION	SQ YD	20,491	
	21101505	TOPSOIL EXCAVATION AND PLACEMENT	CU YD	1,582	
Δ	25000110	SEEDING CLASS 1A	ACRE	4.4	
Δ	25000210	SEEDING CLASS 2A	ACRE	1.1	
Δ	25000400				
		NITROGEN FERTILIZER NUTRIENT	POUND	496	
Δ	25000500	PHOSPHORUS FERTILIZER NUTRIENT	POUND	496	
Δ	25000600	POTASSIUM FERTILIZER NUTRIENT	POUND	496	
Δ	25100125	MULCH, METHOD 3	ACRE	5.5	
Δ	25100630	EROSION CONTROL BLANKET	SQ YD	2,732	
Δ	25100900	TURF REINFORCEMENT MAT	SQ YD	206	
	28000250	TEMPORARY EROSION CONTROL SEEDING	POUND	550	
	28000400	PERIMETER EROSION BARRIER	FOOT	9,370	
	28000500	INLET AND PIPE PROTECTION	EACH	8	
	28000510	INLET FILTERS	EACH	35	
	28200200	FILTER FABRIC	SQ YD	713	
	28300400	AGGREGATE DITCH	TON	17	***
	28500200	PRECAST BLOCK REVETMENT MAT	SQ YD	672	***
,	35100500	AGGREGATE BASE COURSE, TYPE A 6"	SQ YD	21,023	
	40200500	AGGREGATE SURFACE COURSE, TYPE A 6"	SQ YD	71	
	40200700	AGGREGATE SURFACE COURSE, TYPE A 8"	SQ YD	159	
	40201000	AGGREGATE FOR TEMPORARY ACCESS	TON	1,211	
	40600295	POLYMERIZED BITUMINOUS MATERIALS (TACK COAT)	POUND	135	

Pay Item	Description	Unit	Quantity	
4000000	UOT ANY ASSUALT SUBSACE PERACUAL DUTT ION'T	COVD	407	
40600982	HOT-MIX ASPHALT SURFACE REMOVAL - BUTT JOINT	SQ YD	187	
40604050	HOT-MIX ASPHALT SURFACE COURSE, IL-9.5, MIX "C", N50	TON	22	
42000201	PORTLAND CEMENT CONCRETE PAVEMENT 7" (JOINTED)	SQ YD	1,868	
42000201	DODE AND CEMENT CONCRETE DAVIMENT OF LIGHTED	50.1/0	15.647	
42000301	PORTLAND CEMENT CONCRETE PAVEMENT 8" (JOINTED)	SQ YD	15,647	
42300200	PORTLAND CEMENT CONCRETE DRIVEWAY PAVEMENT, 6 INCH	SQ YD	237	
42300300	PORTLAND CEMENT CONCRETE DRIVEWAY PAVEMENT, 7 INCH	SQ YD	364	
42400100	PORTLAND CEMENT CONCRETE SIDEWALK 4 INCH	SQ FT	2,874	
42400200	PORTLAND CEMENT CONCRETE SIDEWALK 5 INCH	SQ FT	22,588	
44000100	PAVEMENT REMOVAL	SQ YD	12,588	
4400000				
44000200	DRIVEWAY PAVEMENT REMOVAL	SQ YD	2,217	
44000500	COMBINATION CURB AND GUTTER REMOVAL	FOOT	911	
44000600	SIDEWALK REMOVAL	SQ FT	1,497	
48100500	AGGREGATE SHOULDERS, TYPE A 6"	SQ YD	234	
50105220	PIPE CULVERT REMOVAL	FOOT	649	***
50300254	RUBBED FINISH	SQ FT	430	
50800105	REINFORCEMENT BARS	POUND	54	
50800205	REINFORCEMENT BARS, EPOXY COATED	POUND	2,940	
30000203	The first of the street of the	FOOND	2,310	
50901760	PIPE HANDRAIL	FOOT	52	***
52200900	CONCRETE STRUCTURES (RETAINING WALL)	CU YD	35	
54213657	PRECAST REINFORCED CONCRETE FLARED END SECTIONS 12"	EACH	1	
54213687	PRECAST REINFORCED CONCRETE FLARED END SECTIONS 42"	EACH	2	
		2,1011		
54213693	PRECAST REINFORCED CONCRETE FLARED END SECTIONS 48"	EACH	1	
54214527	PRECAST REINFORCED CONCRETE FLARED END SECTIONS, EQUIVALENT ROUND-SIZE 42"	EACH	2	
54244405	FLUSH INLET BOX FOR MEDIAN STANDARD 542546	EACH	1	
54248510	CONCRETE COLLAR	CU YD	0.9	
54262715	METAL FLARED END SECTIONS 15"	EACH	2	
5-7202/13		EACH	2	
542A5497	PIPE CULVERTS, CLASS A, TYPE 1 EQUIVALENT ROUND-SIZE 48"	FOOT	68	

Δ SPECIALTY ITEMS

♦ M	EG
714 E. JACKSON STREET MACOMB, IL 61455	PH: 309.833.4594 www.lmegcorp.com
Illnois Design Firm Registratio	

SUMMARY OF QUANTITIES
JOHNSON STREET RECONSTRUCTION
MCOMB, ILLINOIS
SHEET NO. 4 OF 107 SHEETS

F.A.U. RTE.	SECTION	COUNTY	TOTAL SHEETS	SHEET NO.
6926	19-00155-00-PV	McDONOUGH	107	4
JOH	INSON ST & GRANT ST	CONTRACT NO	0. 89809	
ILLINOIS PROJECT NO. 11SC(152)				

^{***} DENOTES SPECIAL PROVISION INCLUDED WITH THIS PROJECT

54200220 PIPE CULVERTS, CLASS D, TYPE 1 15" FOOT 56		Pay Item	Description	Unit	Quantity	
S50A0070 STORM SEWERS, CLASS A, TYPE 118" FOOT 66 S50A0090 STORM SEWERS, CLASS A, TYPE 118" FOOT 101 S50A0120 STORM SEWERS, CLASS A, TYPE 124" FOOT 78 550A0120 STORM SEWERS, CLASS A, TYPE 124" FOOT 464 550A0180 STORM SEWERS, CLASS A, TYPE 148" FOOT 23 550A0190 STORM SEWERS, CLASS A, TYPE 212" FOOT 207 550A0380 STORM SEWERS, CLASS A, TYPE 218" FOOT 162 550A04010 STORM SEWERS, CLASS A, TYPE 2 24" FOOT 578 550A04030 STORM SEWERS, CLASS A, TYPE 2 30" FOOT 463 550A0470 STORM SEWERS, CLASS A, TYPE 2 36" FOOT 463 550A0470 STORM SEWERS, CLASS A, TYPE 2 42" FOOT 175 550A2320 STORM SEWERS, RUBBER GASKET, CLASS A, TYPE 112" FOOT 61 550A2330 STORM SEWERS, RUBBER GASKET, CLASS A, TYPE 1 15" FOOT 173 550A2400 STORM SEWERS, RUBBER GASKET, CLASS A, TYPE 2 36" FOOT 95 550A2600 STORM SEWER REM		542D0220	PIPE CULVERTS, CLASS D, TYPE 1 15"	FOOT	56	
S50A0090 STORM SEWERS, CLASS A, TYPE 1 18" FOOT 78		550A0050	STORM SEWERS, CLASS A, TYPE 1 12"	FOOT	460	
S50A0120 STORM SEWERS, CLASS A, TYPE 1 24" FOOT 78		550A0070	STORM SEWERS, CLASS A, TYPE 1 15"	FOOT	66	
S50A0180 STORM SEWERS, CLASS A, TYPE 1 42" FOOT 464		550A0090	STORM SEWERS, CLASS A, TYPE 1 18"	FOOT	101	
550A0190 STORM SEWERS, CLASS A, TYPE 1 48" FOOT 23 550A0340 STORM SEWERS, CLASS A, TYPE 2 12" FOOT 207 550A0380 STORM SEWERS, CLASS A, TYPE 2 18" FOOT 162 550A0410 STORM SEWERS, CLASS A, TYPE 2 24" FOOT 578 550A0410 STORM SEWERS, CLASS A, TYPE 2 30" FOOT 60 550A0430 STORM SEWERS, CLASS A, TYPE 2 36" FOOT 463 550A0470 STORM SEWERS, CLASS A, TYPE 2 42" FOOT 175 550A02300 STORM SEWERS, CLASS A, TYPE 2 42" FOOT 61 550A02320 STORM SEWERS, RUBBER GASKET, CLASS A, TYPE 1 12" FOOT 61 550A2340 STORM SEWERS, RUBBER GASKET, CLASS A, TYPE 1 18" FOOT 62 550A2340 STORM SEWERS, RUBBER GASKET, CLASS A, TYPE 1 36" FOOT 173 550A2340 STORM SEWERS, RUBBER GASKET, CLASS A, TYPE 2 36" FOOT 95 550A23600 STORM SEWER REMOVAL 12" FOOT 46 55100500 STORM SEWER REMOVAL 12" FOOT 46 55100900 STORM SEWER REM		550A0120	STORM SEWERS, CLASS A, TYPE 1 24"	FOOT	78	
550A0340 STORM SEWERS, CLASS A, TYPE 2 12" FOOT 207 550A0380 STORM SEWERS, CLASS A, TYPE 2 18" FOOT 162 550A0410 STORM SEWERS, CLASS A, TYPE 2 24" FOOT 578 550A0430 STORM SEWERS, CLASS A, TYPE 2 30" FOOT 60 550A0450 STORM SEWERS, CLASS A, TYPE 2 36" FOOT 463 550A0470 STORM SEWERS, CLASS A, TYPE 2 42" FOOT 175 550A03230 STORM SEWERS, RUBBER GASKET, CLASS A, TYPE 1 12" FOOT 61 550A2330 STORM SEWERS, RUBBER GASKET, CLASS A, TYPE 1 18" FOOT 173 550A2340 STORM SEWERS, RUBBER GASKET, CLASS A, TYPE 1 36" FOOT 173 550A2410 STORM SEWERS, RUBBER GASKET, CLASS A, TYPE 2 36" FOOT 95 55100500 STORM SEWER REMOVAL 12" FOOT 63 55100700 STORM SEWER REMOVAL 15" FOOT 46 55100900 STORM SEWER REMOVAL 15" FOOT 46 55100900 STORM SEWER REMOVAL 15" FOOT 187 56100000 DUCTILE IRON WATER MAIN TEE, 8" X 8		550A0180	STORM SEWERS, CLASS A, TYPE 1 42"	FOOT	464	
S50A0380 STORM SEWERS, CLASS A, TYPE 2 18" FOOT 162 S50A0410 STORM SEWERS, CLASS A, TYPE 2 24" FOOT 578 S50A0430 STORM SEWERS, CLASS A, TYPE 2 30" FOOT 60 S50A0430 STORM SEWERS, CLASS A, TYPE 2 36" FOOT 463 S50A0470 STORM SEWERS, CLASS A, TYPE 2 42" FOOT 175 S50A2320 STORM SEWERS, RUBBER GASKET, CLASS A, TYPE 1 12" FOOT 61 S50A2330 STORM SEWERS, RUBBER GASKET, CLASS A, TYPE 1 15" FOOT 173 S50A2340 STORM SEWERS, RUBBER GASKET, CLASS A, TYPE 1 36" FOOT 62 S50A2410 STORM SEWERS, RUBBER GASKET, CLASS A, TYPE 1 36" FOOT 95 S50A2600 STORM SEWER REMOVAL 12" FOOT 63 S5100500 STORM SEWER REMOVAL 15" FOOT 46 S5100900 STORM SEWER REMOVAL 18" FOOT 187 Δ S6100010 DUCTILE IRON WATER MAIN TEE, 8" X 4" EACH 1 Δ S6100500 WATER MAIN 4" FOOT 87 Δ S6100480		550A0190	STORM SEWERS, CLASS A, TYPE 1 48"	FOOT	23	
S50A0410 STORM SEWERS, CLASS A, TYPE 2 24" FOOT 578		550A0340	STORM SEWERS, CLASS A, TYPE 2 12"	FOOT	207	
S50A0430 STORM SEWERS, CLASS A, TYPE 2 30" FOOT 60		550A0380	STORM SEWERS, CLASS A, TYPE 2 18"	FOOT	162	
S50A0450 STORM SEWERS, CLASS A, TYPE 2 36" FOOT 463		550A0410	STORM SEWERS, CLASS A, TYPE 2 24"	FOOT	578	
S50A0470 STORM SEWERS, CLASS A, TYPE 2 42" FOOT 175		550A0430	STORM SEWERS, CLASS A, TYPE 2 30"	FOOT	60	
550A2320 STORM SEWERS, RUBBER GASKET, CLASS A, TYPE 1 12" FOOT 61		550A0450	STORM SEWERS, CLASS A, TYPE 2 36"	FOOT	463	
S50A2330 STORM SEWERS, RUBBER GASKET, CLASS A, TYPE 1 15" FOOT 173		550A0470	STORM SEWERS, CLASS A, TYPE 2 42"	FOOT	175	
550A2340 STORM SEWERS, RUBBER GASKET, CLASS A, TYPE 1 18" FOOT 62 550A2410 STORM SEWERS, RUBBER GASKET, CLASS A, TYPE 1 36" FOOT 173 550A2600 STORM SEWERS, RUBBER GASKET, CLASS A, TYPE 2 36" FOOT 95 55100500 STORM SEWER REMOVAL 12" FOOT 63 55100700 STORM SEWER REMOVAL 15" FOOT 46 55100900 STORM SEWER REMOVAL 18" FOOT 187 △ 56100010 DUCTILE IRON WATER MAIN TEE, 8" X 4" EACH 1 △ 56100020 DUCTILE IRON WATER MAIN TEE, 8" X 8" EACH 1 △ 56100500 WATER MAIN 4" FOOT 87 *** △ 56100700 WATER MAIN 8" FOOT 332 △ 56101150 DUCTILE IRON WATER MAIN REDUCER, 8" X 6" EACH 1 △ 56104800 WATER VALVES 4" EACH 1		550A2320	STORM SEWERS, RUBBER GASKET, CLASS A, TYPE 1 12"	FOOT	61	
550A2410 STORM SEWERS, RUBBER GASKET, CLASS A, TYPE 1 36" FOOT 173 550A2600 STORM SEWERS, RUBBER GASKET, CLASS A, TYPE 2 36" FOOT 95 55100500 STORM SEWER REMOVAL 12" FOOT 63 55100700 STORM SEWER REMOVAL 15" FOOT 46 55100900 STORM SEWER REMOVAL 18" FOOT 187 △ 56100010 DUCTILE IRON WATER MAIN TEE, 8" X 4" EACH 1 △ 56100020 DUCTILE IRON WATER MAIN TEE, 8" X 8" EACH 1 △ 56100500 WATER MAIN 4" FOOT 87 *** △ 56100700 WATER MAIN 8" FOOT 332 △ 56101150 DUCTILE IRON WATER MAIN REDUCER, 8" X 6" EACH 1 △ 56104800 WATER VALVES 4" EACH 1		550A2330	STORM SEWERS, RUBBER GASKET, CLASS A, TYPE 1 15"	FOOT	173	
550A2600 STORM SEWERS, RUBBER GASKET, CLASS A, TYPE 2 36" FOOT 95 55100500 STORM SEWER REMOVAL 12" FOOT 63 55100700 STORM SEWER REMOVAL 15" FOOT 46 55100900 STORM SEWER REMOVAL 18" FOOT 187 △ 56100010 DUCTILE IRON WATER MAIN TEE, 8" X 4" EACH 1 △ 56100020 DUCTILE IRON WATER MAIN TEE, 8" X 8" EACH 1 △ 56100500 WATER MAIN 4" FOOT 87 **** △ 56100700 WATER MAIN 8" FOOT 332 △ 56101150 DUCTILE IRON WATER MAIN REDUCER, 8" X 6" EACH 1 △ 56104800 WATER VALVES 4" EACH 1		550A2340	STORM SEWERS, RUBBER GASKET, CLASS A, TYPE 1 18"	FOOT	62	
55100500 STORM SEWER REMOVAL 12" FOOT 63		550A2410	STORM SEWERS, RUBBER GASKET, CLASS A, TYPE 1 36"	FOOT	173	
55100700 STORM SEWER REMOVAL 15" FOOT 46 55100900 STORM SEWER REMOVAL 18" FOOT 187 △ 56100010 DUCTILE IRON WATER MAIN TEE, 8" X 4" EACH 1 △ 56100020 DUCTILE IRON WATER MAIN TEE, 8" X 8" EACH 1 △ 56100500 WATER MAIN 4" FOOT 87 **** △ 56100700 WATER MAIN 8" FOOT 332 △ 56101150 DUCTILE IRON WATER MAIN REDUCER, 8" X 6" EACH 1 △ 56104800 WATER VALVES 4" EACH 1		550A2600	STORM SEWERS, RUBBER GASKET, CLASS A, TYPE 2 36"	FOOT	95	
55100900 STORM SEWER REMOVAL 18" FOOT 187 △ 56100010 DUCTILE IRON WATER MAIN TEE, 8" X 4" EACH 1 △ 56100020 DUCTILE IRON WATER MAIN TEE, 8" X 8" EACH 1 △ 56100500 WATER MAIN 4" FOOT 87 *** △ 56100700 WATER MAIN 8" FOOT 332 △ 56101150 DUCTILE IRON WATER MAIN REDUCER, 8" X 6" EACH 1 △ 56104800 WATER VALVES 4" EACH 1 ****		55100500	STORM SEWER REMOVAL 12"	FOOT	63	
Δ 56100010 DUCTILE IRON WATER MAIN TEE, 8" X 4" EACH 1 56100020 DUCTILE IRON WATER MAIN TEE, 8" X 8" EACH 1 56100500 WATER MAIN 4" FOOT 87 *** Δ 56100700 WATER MAIN 8" FOOT 332 Δ 56101150 DUCTILE IRON WATER MAIN REDUCER, 8" X 6" EACH 1 EACH 1 FOOT 1 342 EACH 1 EACH 1 EACH 1		55100700	STORM SEWER REMOVAL 15"	FOOT	46	
Δ 5610020 DUCTILE IRON WATER MAIN TEE, 8" X 8" EACH 1 Δ 56100500 WATER MAIN 4" FOOT 87 *** Δ 56100700 WATER MAIN 8" FOOT 332 Δ 56101150 DUCTILE IRON WATER MAIN REDUCER, 8" X 6" EACH 1 Δ 56104800 WATER VALVES 4" EACH 1 ***		55100900	STORM SEWER REMOVAL 18"	FOOT	187	
Δ 56100500 WATER MAIN 4" FOOT 87 *** Δ 56100700 WATER MAIN 8" FOOT 332 Δ 56101150 DUCTILE IRON WATER MAIN REDUCER, 8" X 6" EACH 1 Δ 56104800 WATER VALVES 4" EACH 1 ***	Δ	56100010	DUCTILE IRON WATER MAIN TEE, 8" X 4"	EACH	1	
Δ 56100700 WATER MAIN 8" FOOT 332 Δ 56101150 DUCTILE IRON WATER MAIN REDUCER, 8" X 6" EACH 1 Δ 56104800 WATER VALVES 4" EACH 1 ***	Δ	56100020	DUCTILE IRON WATER MAIN TEE, 8" X 8"	EACH	1	
Δ 56101150 DUCTILE IRON WATER MAIN REDUCER, 8" X 6" EACH 1 Δ 56104800 WATER VALVES 4" EACH 1 ***	Δ	56100500	WATER MAIN 4"	FOOT	87	***
Δ 56104800 WATER VALVES 4" EACH 1 ***	Δ	56100700	WATER MAIN 8"	FOOT	332	
	Δ	56101150	DUCTILE IRON WATER MAIN REDUCER, 8" X 6"	EACH	1	
Δ 56105000 WATER VALVES 8" EACH 1 ***	Δ	56104800	WATER VALVES 4"	EACH	1	***
	Δ	56105000	WATER VALVES 8"	EACH	1	***

	Pay Item	Description	Unit	Quantity	
	56109420	DUCTILE IRON WATER MAIN FITTINGS 8" 45.00 DEGREE BEND	EACH	2	
Δ	56109430	DUCTILE IRON WATER MAIN FITTINGS 4" 90.00 DEGREE BEND	EACH	2	
Δ	56109434	DUCTILE IRON WATER MAIN FITTINGS 8" 90.00 DEGREE BEND	EACH	1	
Δ	56200300	WATER SERVICE LINE 1"	FOOT	116	***
Δ	56400100	FIRE HYDRANTS TO BE MOVED		1	***
Δ	56400500	FIRE HYDRANTS TO BE REMOVED	EACH	1	***
Δ	56400810	FIRE HYDRANT EXTENSION	FOOT	2	
Δ	56400820	FIRE HYDRANT WITH AUXILIARY VALVE AND VALVE BOX	EACH	1	***
Δ	56500300	DOMESTIC METER VAULTS TO BE ADJUSTED	EACH	3	***
Δ	56500500	DOMESTIC METER VAULTS	EACH	1	***
Δ	56500600	DOMESTIC WATER SERVICES BOXES TO BE ADJUSTED	EACH	3	***
Δ	56500800	DOMESTIC WATER SERVICE BOXES	EACH	2	***
	60100905	PIPE DRAINS 4"	FOOT	20	
	60146304	PIPE UNDERDRAINS FOR STRUCTURES 4"	FOOT	160	
	60218400	MANHOLES, TYPE A, 4'-DIAMETER, TYPE 1 FRAME, CLOSED LID	EACH	2	
	60221100	MANHOLES, TYPE A, 5'-DIAMETER, TYPE 1 FRAME, CLOSED LID	EACH	4	
	60223700	MANHOLES, TYPE A, 6'-DIAMETER, TYPE 1 FRAME, OPEN LID	EACH	1	
	60223800	MANHOLES, TYPE A, 6'-DIAMETER, TYPE 1 FRAME, CLOSED LID	EACH	1	
	60224071	MANHOLES, TYPE A, 6'-DIAMETER, WITH MEDIAN INLET (604106)	EACH	1	
	60224446	MANHOLES, TYPE A, 7'-DIAMETER, TYPE 1 FRAME, CLOSED LID	EACH	2	
	60224459	MANHOLES, TYPE A, 8'-DIAMETER, TYPE 1 FRAME, CLOSED LID	EACH	5	
	60235700	INLETS, TYPE A, TYPE 3 FRAME AND GRATE	EACH	2	
	60236200	INLETS, TYPE A, TYPE 8 GRATE	EACH	2	
	60240210	INLETS, TYPE B, TYPE 1 FRAME, OPEN LID	EACH	3	
	60240220	INLETS, TYPE B, TYPE 3 FRAME AND GRATE	EACH	1	
	60255500	MANHOLES TO BE ADJUSTED	EACH	2	
	60266600	VALVE BOXES TO BE ADJUSTED	EACH	7	***

♦IM	EG
714 E. JACKSON STREET MACOMS, IL 61455	PH: 309.833.4594 www.bregcorp.com
Illinois Design Firm Registratio	

ER NAME = TAB	DESIGNED - LRR/MJC	REVISED	
	DRAWN — TAB	REVISED	STATE OF ILLINOIS
OT SCALE =	CHECKED — MJR/TAB	REVISED — -	DEPARTMENT OF TRANSPORTATION
OT DATE = 01/11/2023	DATE - 01/11/2023	REVISED	

(SUMM	AR۱	Y OF	QU	ANTITIES
J	OHNSO	N STF	REET I		NSTRUCTION
	CLIEFT NO	5 00	107.0	LIEUTO	

F.A.U. RTE.	SECTION	COUNTY	TOTAL SHEETS	SHEET NO.	
6926	19-00155-00-PV	McDONOUGH	107	5	
JOHNSON ST & GRANT ST CONTRACT NO. 89809					
III INOIS PROJECT NO. 11SC(152)					

	Pay Item	Description	Unit	Quantity	
	60500050	REMOVING CATCH BASINS	EACH	1	
	60500060	REMOVING INLETS	EACH	3	
		NEIVIOVING INTELS	LACIT	3	
	60500105	FILLING MANHOLES	EACH	1	
	60600095	CLASS SI CONCRETE (OUTLET)	CU YD	6	
	60605000	COMBINATION CONCRETE CURB AND GUTTER, TYPE B-6.24	FOOT	7,700	
Δ	66400505	CHAIN LINK FENCE, 8'	FOOT	115	
Δ	66500105	WOVEN WIRE FENCE, 4'	FOOT	1,099	***
	66300103	WOVEN WINE FENCE, 4	FOOT	1,099	
	66700205	PERMANENT SURVEY MARKERS, TYPE I	EACH	3	
	66700305	PERMANENT SURVEY MARKERS, TYPE II	EACH	1	
	67100100	MOBILIZATION	L SUM	1	
Δ	72000100	SIGN PANEL - TYPE 1	SQ FT	168	
Δ	72800100	TELESCOPING STEEL SIGNISUPPORT	FOOT	270	
Δ	72800100	TELESCOPING STEEL SIGN SUPPORT	FOOT	378	
Δ	78009000	MODIFIED URETHANE PAVEMENT MARKING - LETTERS AND SYMBOLS	SQ FT	900	
Δ	78009004	MODIFIED URETHANE PAVEMENT MARKING - LINE 4"	FOOT	10,208	
Δ	78009006	MODIFIED URETHANE PAVEMENT MARKING - LINE 6"	FOOT	991	
Δ	78009008	MODIFIED URETHANE PAVEMENT MARKING - LINE 8"	FOOT	760	
Δ	78009012		5007	205	
Δ		MODIFIED URETHANE PAVEMENT MARKING - LINE 12"	FOOT	305	
Δ	78009024	MODIFIED URETHANE PAVEMENT MARKING - LINE 24"	FOOT	267	
Δ	X0120014	WATER MAIN ABANDONMENT	EACH	3	***
Δ	X0324636	WATER VALVE BOXES TO BE ABANDONED	EACH	1	***
	X1200036	SANITARY SERVICE CLEANOUT	EACH	2	***
	X1200050	BOX CULVERT REMOVAL	FOOT	22	***
	X1200030	BOA CULVENT REIVIOVAL	F001		
	X4230720	PORTLAND CEMENT CONCRETE DRIVEWAY PAVEMENT, 7 INCH, SPECIAL	SQ YD	654	***
	X4240450	PORTLAND CEMENT CONCRETE SIDEWALK 7 INCH, SPECIAL	SQ FT	1,536	***
	X4240800	DETECTABLE WARNINGS (SPECIAL)	SQ FT	298	***
	X4404700	SIDEWALK REMOVAL (SPECIAL)	SQ FT	261	***

Pay Ite	m Description	Unit	Quantity	
X56200	30 WATER SERVICE CONNECTION 1"	EACH	2	***
X56201	28 ADJUSTING WATER SERVICE LINES	EACH	2	***
X56307	CONNECTION TO EXISTING WATER MAIN 4"	EACH	1	***
X56307	D8 CONNECTION TO EXISTING WATER MAIN 8"	EACH	2	***
X60218	24 INLET-MANHOLE, TYPE G-1, 4' DIAMETER, SPECIAL	EACH	1	***
X60242	42 INLETS, SPECIAL, NO. 1	EACH	30	***
X70102	16 TRAFFIC CONTROL AND PROTECTION, (SPECIAL)	L SUM	1	***
Z00124	50 CONCRETE STEPS	CU YD	4	***
200124.	CONCRETE STEPS	CO YD	4	4.4.4
Z001379	OS CONSTRUCTION LAYOUT	L SUM	1	
Z007660	DO TRAINEES	HOURS	500	***
Z007660	04 TRAINEES TRAINING PROGRAM GRADUATE	HOURS	500	***

Δ SPECIALTY ITEMS

#0042

*** DENOTES SPECIAL PROVISION INCLUDED WITH THIS PROJECT

♦ M	IEG
714 E. JACKSON STREET MACOMS, IL 61455	PH: 309.833.4594 www.lmegoorp.com
illnois Design Firm Registral	

USER NAME = TAB	DESIGNED — LRR/MJC	REVISED — -	
	DRAWN — TAB	REVISED	
PLOT SCALE =	CHECKED — MJR/TAB	REVISED	DE
PLOT DATE = $01/11/2023$	DATE - 01/11/2023	REVISED	

	EA	RTHWORK TABU	LATION			
	2020	0100	20400800	21101505		
	EARTH EX	CAVATION				
	EXCAVATION BELOW TOPSOIL	TOPSOIL EXCAVATION	FURNISHED EXCAVATION	TOPSOIL EXCAVATION AND PLACEMENT	EMBANKMENT	TOPSOIL EXCAVATION USED IN EMBANKMENT
LOCATION	CU YD	CU YD	CU YD	CU YD	CU YD	EARTH EXCAVATION
STAGE 1 - 400+40 TO 407+00	1193	976	182	328	1565	652
STAGE 2 - 407+00 TO 414+75	947	917	1313	320	2487	619
STAGE 3 - 414+75 TO 423+75	1598	1215	-48	419	1736	781
STAGE 4 - 423+75 TO 431+52.7	1244 **	873	0	211	779	0
STAGE 5 - 431+52.7 TO 433+66.3 & GRANT ST. EAST	1287 **	410	0	146	60	0
STAGE 6 - GRANT ST 85+90 TO 90+45.84	1600 **	455	0	158	187	0
SUB TOTALS	7869	4846				
TOTALS	12	715	1446	1582	6814	2052

FURNISHED EXCAVATION =

EMBANKMENT - [(EXCAVATION BELOW TOPSOIL + TOPSOIL EXCAVATION USED IN EMBANKMENT) x 0.75)]

TOPSOIL EXCAVATION =
TOTAL VOLUME OF STRIPPED
MATERIAL — TOPSOIL EXCAVATION
AND PLACEMENT

EARTH EXCAVATION =
EXCAVATION BELOW TOPSOIL +
TOPSOIL EXCAVATION

** EXCESS SUITABLE EXCAVATED
MATERIAL FROM STAGES 4, 5 & 6
MAY BE USED TO COMPLETE OFF
ROAD EMBANKMENT NEEDED FOR
STAGE 1 & 2 IN LIEU OF WASTING
OFF SITE. FURNISHED EXCAVATION
QUANTITY WILL BE REDUCED BASED
ON VOLUME OF STAGE 4, 5, & 6
MATERIAL USED.

	TREE REM	10VAL	
		20100110	20100210
STATION	OFFSET	6 to 15	OVER 15
OHNSON STREET		UNIT	UNIT
403+54	42' RT		24
403+90	42' RT		18
408+64	44' LT	8	
414+93	67' LT		24
415+41	57' LT		24
415+51	31' LT		24
415+85	33' LT		24
415+97	35' LT		24
420+05	201'LT	12	
420+13	201'LT	14	
424+69 *	44' RT	12	
425+17 *	44' RT	12	
425+34 *	44' RT	20	
425+68	44' RT	12	
428+14	45' RT	12	
428+96	44' RT		30
429+11	43' RT		30
429+19	43' RT	12	
429+27	43' RT		18
429+27 *	44' LT		48
429+43	43' RT		24
429+51	43' RT		30
429+95	44' RT		30
431+03 *	33' LT		48
431+47	32' LT		36
433+22*	32' RT		24
433+41*	31'RT		30
GRANT STREET			1
90+00	47' RT		24
90+37	41' LT		24
90+65	42' LT		26
92+27 *	51' RT		24
92+51	51' RT		24
93+20	36' LT	10	
	TOTALS	124	632
	* DENOTES	STUMP	

TEMPORARY EROSION CONTROL									
	28000250	28000400	28000500	28000510					
	TEMPORARY EROSION CONTROL SEEDING	PERIMETER EROSION BARRIER	INLET AND PIPE PROTECTION	INLET FILTERS					
LOCATION	POUND	FOOT	EACH	EACH					
400+00 TO 410+00	160	1,895	3	12					
410+00 TO 420+50	180	2,500	4	10					
420+50 TO 431+00	90	2,430	1	6					
431+00 & 86+00 TO 94+50 (GRANT									
ST)	120	2,545		7					
TOTALS	550	9,370	8	35					

PERMANENT EROSION PROTECTION								
	28500200	28300400						
	PRECAST BLOCK REVETMENT MAT	FILTER FABRIC	AGGREGATE DITCH					
LOCATION	SQ YD	SQ YD	TON					
400+89.7 TO 401+06.7 RT		19	8					
401+06.7 TO 401+25 RT	40	40						
401+25 TO 401+33.6 RT		9	3					
401+30 TO 401+41.6 LT		13	6					
401+41.6 TO 401+80.4 LT	96	96						
409+40 TO 409+59 LT	92	92						
419+95, 210' TO 271' LT	444	444						
TOTALS	672	713	17					

			PAVEMENT	SCHEDULE		
		35100500	42000201	42000301	21001000	48100500
ST	ATION	AGGREGATE BASE COURSE, TYPE A, 6"	PCC PAVEMENT, 7" (JOINTED)	PCC PAVEMENT, 8" (JOINTED)	GEOTECHNICAL FABRIC F/GRND STAB	AGGREGATE SHOULDER TYPE A, 6"
FROM	то	SQ YD	SQ YD	SQ YD	SQ YD	SQ YD
JOHNSON ST	TREET			1		
400+50	407+00	2,461		2,259	2,461	208
407+00	414+75	3,280		2,842	3,280	
414+75	423+75	3,846		3,300	3,846	
423+75	431+52.70	3,365		2,882	3,365	
431+52.70	433+46.28	1,673		1,541	1,673	
HARMONY L	ANE			1		
402+93 RT		302			302	
GREENVIEW	ENTRANCE	'				
403+03 LT		180	143		180	
NEW SCHOO	L ENTRANCE	-				
405+02 RT		274	230		274	
408+27 RT		329	277		329	
нідн schoo	L ENTRANCE	'				
414+14 RT		492	405		492	
419+61 RT		409	329		409	
WEAR AVEN	UE	1		1		
415+12 LT		244		210	244	
McARTHUR	SCHOOL	'				
428+57 RT		422	345		422	
GRANT STRE	ET	'				
86+00	90+45.84	1,885		1,604	1,885	26
91+75.91	94+21.76	1,152		1,009	1,152	
McARTHUR	SCHOOL	•	•	•		•
93+00 RT		177	139		177	
T	OTALS	20,491	1,868	15,647	20,491	234

SEEDING SCHEDULE									
	25000110	25000210	25100125	25000400	25000500	25000600	25100630	25100900	
LOCATION	SEEDING CLASS 1A ACRE	SEEDING CLASS 2A ACRE	MULCH METHOD 3 ACRE	NITROGEN FERT NUTRIENT POUND	PHOSPHORUS FERT NUTRIENT POUND	POTASSIUM FERT NUTRIENT POUND	EROSION CONTROL BLANKET SQ YD	TURF REINF MAT SQ YD	
LT STA 400+00 TO 401+40		0.08	0.08	7.2	7.2	7.2	303		
RT STA 400+00 TO 401+38		0.09	0.09	8.1	8.1	8.1	228		
LT STA 401+40 TO 405+18	0.37		0.37	33.3	33.3	33.3		206	
RT STA 401+38 TO 405+00	0.21		0.21	18.9	18.9	18.9	230		
LT STA 405+18 TO WEIR AVE		0.90	0.90	81.0	81.0	81.0	242		
RT STA 405+00 TO SOUTH HIGH SCHOOL DR	0.68		0.68	61.2	61.2	61.2			
LT STA WEIR AVE TO 419+90	0.31		0.31	27.9	27.9	27.9	190		
RT STA S HIGH SCHOOL DR TO NORTH DR	0.50		0.50	45.0	45.0	45.0	984		
LT STA 419+90 TO 425+31	0.40		0.40	36.0	36.0	36.0			
RT STA N HIGH SCHOOL DR TO MCARTHUR DR	0.30		0.30	27.0	27.0	27.0			
LT STA 425+31 TO 430+00	0.28		0.28	25.2	25.2	25.2	355		
RT STA McARTHUR DR TO 94+50 GRANT	0.37		0.37	33.3	33.3	33.3			
RT STA 85+89 TO JOHNSON ST	0.69		0.69	62.1	62.1	62.1	200		
LT STA 85+89 TO JOHNSON ST	0.25		0.25	22.5	22.5	22.5			
NORTH SIDE GRANT - EAST OF JOHNSON	0.08		0.08	7.2	7.2	7.2			
TOTALS	4.4	1.1	5.5	496	496	496	2732	206	

SCALE:

	EG
714 E. JACKSON STREET	PH: 309.833.4594
MACOMB, IL 61455	www.imegcorp.com

USER NAME = TAB	DESIGNED	_	LRR/MJC	REVISED - ·	_
	DRAWN	_	TAB	REVISED - ·	
PLOT SCALE =	CHECKED	_	MJR/TAB	REVISED - ·	
PLOT DATE = 01/11/2023	DATE	_	01/11/2023	REVISED - ·	

STATE OF ILLINOIS
DEPARTMENT OF TRANSPORTATION

S	CHE	ΞD	Ul	_E	S (OF (Qί	JANTITIES
J	OHNS	102	۱S			REC		NSTRUCTION
	CHEET	NO	7	OF	107	CHEET	_	

F.A.U. RTE.	SEC	TION		COUNTY	SHEETS	SHEET NO.
6926	19-00155	5-00-P	V	McDONOUGH	107	7
JOH	INSON ST & G	RANT S	T	CONTRACT NO	D. 89809	
		ILLINOIS	PROJE	CT NO. 11SC(152)	

			42400100	42400200	V42404E0	V424004
			42400100	42400200	X4240450	DET WARN
STA	TION	4" 5"		7" SPL	SPECIA	
FROM	то	LT / RT	SQ FT	SQ FT	SQ FT	SQ FT
			JOHNSON S			I
402+51	402+65	RT		109		
402+65	402+75	RT			81	
402+71		RT				16
403+15	403+36	RT			144	
403+22		RT				30
403+36	404+65	RT		1,054		
404+65	404+78	RT			99	
404+72		RT				16
405+30	405+43	RT			99	
405+38		RT				19
405+44	407+91	RT		1,979		
407+78	407+88	RT		95		
407+91	408+02	RT			83	
497+96		RT				16
408+53	408+67	RT			98	
408+58		RT				18
408+67	409+28	RT		475		
409+43	413+77	RT		3,457		
413+77	413+89	RT			88	
413+85		RT				16
414+34	414+49	RT			105	
414+39		RT				20
414+49	419+26	RT		3,812		
419+26	419+38	RT			88	
419+33		RT				16
419+82	419+97	RT			105	
419+88		RT				20
419+97	420+71	RT		590		
420+95	428+22	RT		5,822		
428+22	428+33	RT			88	
428+29		RT				16
428+79	428+94	RT			105	
428+84		RT				20
428+94	431+85	RT		2,612		
431+85	432+04	RT			42	
432+03		RT				16
432+55	432+71	LT			39	
432+62		LT				16
432+71	433+00	LT	309			
432+72	432+84	RT	309		57	
432+74		RT	309		57	16
			GRANT ST	REET		
87+50	87+71	LT		194		
88+28	90+62	LT		2,195		
92+63	92+78	RT			83	
92+74		RT				13
93+21	93+36	RT			75	
93+27		RT				14
93+50	93+50	RT		82		
91+65	92+63	RT	496			
91+75	92+03	LT	162			
92+22	93+67	LT	739			
92+88	92+88	LT	15			
93+36	94+22	RT	499			
93+50		RT	36	112		
55.50		1 111	, 50	1	ı	I .

		DRIVEW	AY SCHEDULE				
	40200500	40200700	42300200	42300300	X4230720	35100500	
LOCATION	AGGREGATE SURFACE COURSE, TYA, 6" COURSE, TYA 8"		PCC DRIVEWAY PAVEMENT, 6"	PCC DRIVEWAY PAVEMENT, 7"	PCC DRIVEWAY PAVEMENT 7" SPECIAL	AGGREGATE BASE COURSE TYA, 6"	
	SQ YD	SQ YD	SQ YD	SQ YD	SQ YD	SQ YD	
JOHNSON STREET							
400+64 RT.		74					
409+35 RT		20		39			
416+31 LT			23				
417+75 LT			24				
419+16 LT			30				
419+70 LT			26				
420+83 RT				90			
421+32	31		45				
422+14 LT			25				
423+21 LT	12		14				
423+47 LT		39					
423+49 LT				33			
424+16 LT		3		42			
424+17 LT		3					
425+18 LT	28		16				
430+09 LT					168		
GRANT STREET							
87+83 RT		20		40			
87+99 LT				120			
88+75 RT					486	532	
92+13 LT			34				
TOTALS	71	159	237	364	654	532	

44000200						
DRIVEWAY PAVEMENT REMOVAL						
STATION LT / RT SQ YD						
JOHNSON STREE	<u>T</u>					
RT	14.1					
RT	343.5					
LT	29.1					
LT	35.5					
LT	34.5					
RT	283.2					
LT	32.6					
RT	91.9					
LT	42.2					
LT	32.3					
LT	72.6					
RT	255.9					
LT	166.4					
GRANT STREET						
LT	146.7					
RT	460.8					
LT	20.9					
RT	154.3					
TOTAL	2216.5					
	EWAY PAVEMENT R LT / RT JOHNSON STREE RT RT LT LT LT RT LT LT RT LT L					

X4404700					
SIDE	WALK REMOVAL (SE	PECIAL)			
LOCATION SQ FT					
JOHNSON / GRANT INTERSECTION					
431+38.1	108				
GRANT STREET					
93+53.5	153				
TOTAL 261					

44000600							
SIDEWALK REMOVAL							
STATION							
FROM	то	LT / RT	SQ FT				
JOHNSON / GI	RANT INTERSECT	ION					
433+46 (J)	93+66 (G)	LT	631				
432+36	433+00	LT	248				
GRANT STREE	<u></u>						
92+00		LT	39				
93+24	94+21	RT	494				
93+53	95+53	RT	85				
		TOTAL	1497				

	4400	0500	
	CURB & GUTTI	R REMOVAL	
STAT	ION		
FROM	то	LT / RT	FOOT
IOHNSON STREET			
431+62	431+66	LT	31
432+36	433+46	LT	126
IOHNSON / GRANT I	NTERSECTION		
421+63 (J)	92+70 (G)	RT	173
433+46 (J)	93+66 (G)	LT	370
GRANT STREET			
92+70	92+83	RT	60
93+08	93+34	RT	64
93+34	94+21	RT	87
		TOTAL	911

		40201000		
	AGGREGA	TE FOR TEMPORA	RY ACCESS	
STATI	ON			
FROM	то	LT / RT	DEPTH	TONS
•		JOHNSON STREET		
403+00	404+00	LT	8"	120
414+00	415+00	LT	8"	140
417+82	424+00	LT	6"	204
424+00	425+11	LT	6"	37
•		GRANT STREET		
87+00	87+75	LT	8"	85
Driveways			6"	425
Storm Sewers			12"	200
		TOTAL		1,211

COMBINATION CONCRETE CURB & GUTTER						
			60605000	60600095		
	STATION		B6.24	CLASS SI CONCRETE (OUTLET)		
FROM	то	LT / RT	FOOT	CU YD		
JOHNSON S	STREET					
402+50	402+87	LT	64			
402+50	402+76	RT	32			
403+16	414+96	LT	1,225			
403+09	404+80	RT	213			
405+26	408+07	RT	315			
408+48	413+98	RT	626			
414+27	419+46	RT	660			
415+25	431+89	LT	1,699			
419+76	428+42	RT	969			
428+72 (J)	91+78 (G)	RT	422			
432+40	433+46	LT	136			
432+66	433+46	RT	99			
GRANT STE	REET					
85+89	86+24	RT		2.9		
86+24	90+42	RT	423			
87+11	87+50	LT		2.9		
87+50	90+45	LT	294			
91+78	94+22	LT	247			
91+78	92+81	RT	139			
93+10	94+22	RT	137			
		TOTALS	7,700	5.8		

	44000100						
	PAVEMENT REMOVAL						
		•					
STATION							
FROM	то	SQ YD					
JOHNSON STREET							
400+50	407+00	1,659					
407+00	414+75	1,954					
414+75	423+75	2,306					
423+75	431+52.70	2,195					
431+52.70	1,346						
GRANT STREET							
86+00	90+45.84	1,445					
91+75.91	94+21.76	1,041					
HARMONY LANE							
402+92	66' RT	214					
403+02 57' LT 222							
WEAR AVENUE							
415+11	95' LT	206					
	TOTAL	12,588					

	EG
714 E. JACKSON STREET	PH: 309.833.4594
MACOMB, IL 61455	www.imegcorp.com

SER NAME = TAB	DESIGNED - LRR/MJC	REVISED - ·
	DRAWN — TAB	REVISED - ·
LOT SCALE =	CHECKED — MJR/TAB	REVISED - ·
LOT DATE = 01/11/2023	DATE - 01/11/2023	REVISED - ·

STATE OF ILLINOIS
DEPARTMENT OF TRANSPORTATION

SCHEDULES OF QUANTITIES							
JOHNSON STREET RECONSTRUCTION							
	CHEET NO	8	OF	107	CHEETC		

A.U. TE.	SECTION			COUNTY	SHEETS	SHEET NO.
926	19-00155-00-PV			McDONOUGH	107	8
JOH	OHNSON ST & GRANT ST			CONTRACT NO	D. 89809	
	ILLINOIS PROJ			CT NO. 11SC(152)	

		CULVERT REMOVA	L	
		50105220	X1200050	20800150
STATION	LT / RT	PIPE CULVERT REMOVAL	BOX CULVERT REMOVAL (SPL)	TRENCH BACKFILL
		FOOT	FOOT	CU YD
OHNSON STREET				
402+95	RT	58		
403+00	LT	58		
404+37	CL	41		
407+00	RT	79		
409+15	CL	46		
409+33	RT	32		
414+15	RT	41		
416+06	C/L		32	19
416+32	LT	20		
417+75	LT	24		
420+83	RT	41		
421+43	LT	46		
422+14	LT	32		
423+38	LT	43		
424+13	LT	37		
428+58	RT	51		
,	TOTALS	649	32	19

66500105					
WOV	'EN WIRE FENCE, 4'				
LOCA					
FROM	то	FOOT			
405+15.8, 45' LT	409+00, 45' LT	384			
409+00, 45' LT	409+75, 40' LT	75			
409+75, 40' LT	414+70.7, 40' LT	496			
414+70, 40' LT	01+20.2, 25.4' RT	144			
TOTAL	1099.00				

66400505					
CHAIN LINK FENCE, 8'					
LOCATION					
FROM	то	FOOT			
419+80.12, 100' RT	419+98.1, 40.65' RT	62			
427+65, 40.78' RT	53				
TOTAL		115			

STORM SEWER STRUCTURE REMOVAL					
	60500050	60500060			
	REMOVING MANHOLES	REMOVING INLETS			
LOCATION	EACH	EACH			
420+49, 23.3' RT		1			
431+55, 24' RT		1			
431+67, 24' LT		1			
432+18, 24.9' RT	1				
TOTALS	1	3			

Н	MA TRANSITIONS		
	40600982	40604050	40600295
	HMA SURFACE REMOVAL (BUTT JOINT)	HMA SURFACE COURSE IL-95 MIX C N50	POLYMERIZED BIT MATLS (TACK COAT)
LOCATION	SQ YD	TON	POUND
JOHNSON STREET			
400+40 TO 400+50	24	3	18
433+46.28 TO 433+56.23	41	5	29
HARMONY LANE			
402+93, 65.9' RT TO 75.9' RT	36	4	26
WEAR AVENUE			
01+95.4 TO 02+05.4	18	2	13
GRANT STREET			
85+90 TO 86+00	28	3	20
94+21.76 TO 94+31.76	40	5	29
TOTA	ALS 187	22	135

STORM SEWER REMOVAL								
	55100500	55100500 55100700		20800150				
	12"	15"	18"	TRENCH BACKFILL				
OCATION	FOOT	FOOT	FOOT	CU YD				
OHNSON STREET								
131+55, 22' RT TO 431+67, 22' LT		46		15				
131+55, 22' RT TO 432+17, 25' RT			61					
132+17, 25' RT TO 433+44, 22' RT			126					
GRANT STREET								
91+34, 18' RT TO 91+74, 67' RT	63			11				
TOTALS	63	46	187	26				

CONCRETE STRUCTURES								
	52200900	Z0012450	50800205	50901760	20900110	50300254	60146304	60100905
LOCATION	CONCRETE STRUCTURES (RETAINING WALL)	CONCRETE STEPS	REINFORCEMENT BARS EPOXY COATED	PIPE HANDRAIL	POROUS GRANULAR BACKFILL	RUBBED FINISH	PIPE UNDERDRAINS FOR STRUCTURES 4"	PIPE DRAINS 4"
	CU YD	CU YD	POUND	FOOT	CU YD	SQ FT	FOOT	FOOT
329+95 TO 431+55.84 RT	35		2690		59	430	160	20
93+51.7 RT (GRANT ST)		4	250	52				
TOTALS	35	4	2940	52	59	430	160	20

CONCRETE COLLAR					
54248510 50800105					
		CONCRETE COLLAR	REINFORCEMENT BARS		
LOCATION	SIZE	CU YD	POUND		
409+07.5, 39.8' RT	18"	0.5	30		
431+77, 74.8' RT	12"	0.4	24		
TOTALS		0.9	54		

		MODIFIED	URETHANE PAVEMEN	T MARKING TABULA	ΓΙΟΝ		
	78009000	7800	9004	78009006	78009008	78009012	78009024
LOCATION	LETTERS & SYMBOLS, WHITE (LARGE)	LINE, 4" DOUBLE YELLOW	LINE, 4" SKIP DASH YELLOW	LINE, 6" WHITE	LINE, 8" WHITE	LINE, 12" DIAGONAL YELLOW	LINE, 24" WHITE (STOP BAR)
JOHNSON STREET	SQ FT	FOOT	FOOT	FOOT	FOOT	FOOT	FOOT
400+50 to 402+70		848				75	
402+95 LT (Greenview Ent.)							14
403+02 RT (Harmony Lane)				96			18
403+32 to 404+75	31.2		364				
405+05 RT (New School)		10		115	5		26
405+31 to 407+95	31.2	808			115	48	
408+29 RT (New School)		32		113	16		25
408+55 to 414+87	124.8	742	964		114	48	
414+13 RT (MHS South Ent.)				103			18
415+05 LT (Wear Ave.)							12
415+37 to 428+25	249.6		3,236				
419+62 RT (MHS North Ent.)				103			18
428+58 RT (McArthur Ent.)				103			
428+86 to 431+70	124.4	570			185		26
432+59 to 433+54	38.4	297		136		4	18
GRANT STREET							
86+00 to 90+48	150.2	1,490			150	99	30
91+52 to 94+75	150.2	847		126	175	31	31
93+00 RT (McArthur Ent.)				96			31
		5,644	4,564				
TOTALS	900.0	10,	208	991	760	305	267

♦IM	EG
714 E. JACKSON STREET MACOMB, IL 61455	PH: 309.833.4594 www.imegcorp.com
Illinois Design Firm Registration © COPYRIGHT 2023 ALL I	

USER NAME = TAB	DESIGNED — LRR/MJC	REVISED — -
	DRAWN — TAB	REVISED — -
PLOT SCALE =	CHECKED — MJR/TAB	REVISED — -
PLOT DATE = $01/11/2023$	DATE - 01/11/2023	REVISED — -

F.A.U. RTE.	SECTION	COUNTY	TOTAL SHEETS	SHEE NO.	
6926	19-00155-00-P	McDONOUGH	107	9	
JOH	INSON ST & GRANT S	Τ	CONTRACT NO	D. 89809	
	ILLINOIS	PROJE	CT NO. 11SC(152))	

	WATER MAIN & FITTINGS SCHEDULE																				
	56100500	56100700	X5630704	56400100	56400500	X5630708	56104800	56105000	56100010	56100020	56109420	56109430	56109434	56101150	X0120014	56400820	X5620030	X0324636	56500800	56500500	56200300
	WATER MAIN 4"	WATER MAIN 8"	CONNECT TO EXISTING WATER MAIN 4"	FIRE HYDRANT TO BE MOVED	FIRE HYDRANT TO BE REMOVED	CONNECT TO EXISTING WATER MAIN 8"	WATER VALVE 4"	WATER VALVE 8"	8"X8"X4" TEE	8"x8"x8" TEE	8"-45 DEGREE BEND	4"-90 DEGREE BEND	8"-90 Degree Bend	8"x6" Reducer	WATER MAIN ABANDONMEN T	FIRE HYDRANT WITH AUX. VALVE	WATER SERVICE CONNECTION 1"	WATER VALVE BOXES TO BE ABANDONED	DOMESTIC WATER SERVICE BOXES	DOMESTIC METER VAULT	WATER SERVICE LINE 1"
LOCATION	FOOT	FOOT	EACH	EACH	EACH	EACH	EACH	EACH	EACH	EACH	EACH	EACH	EACH	EACH	EACH	EACH	EACH	EACH	EACH	EACH	FOOT
22' RT, 86+75					1																
18.8' RT, 87+40		13				1							1		1						
32' RT, 87+31																1					
32' RT, 87+31								1		1				1							
32' RT, 87+40 TO 53.5' RT 90+58.5		319																			
33.9' RT, 88+54.9																	1		1	1	116
24' RT, 89+23																		1			
39.2' RT, 89+25							1		1												
39.8' RT 89+31 TO 47' RT, 89+37	87																				
44.2' LT, 89+33.4																	1		1		
47' LT, 89+37			1									2			1						
55.4' RT, 90+47.7											1										
52.1' RT, 90+55.2											1										
59.3' LT, 90+56				1																	
53.6' RT, 90+58.5						1															
49.6' RT, 90+60.2															1						
TOTAL	LS 87	332	1	1	1	2	1	1	1	1	2	2	1	1	3	1	2	1	2	1	116

		WATER ADJU	JSTMENTS		
	56400810	56500300	56500600	60266600	X5620128
	FIRE HYDRANT EXTENSION	DOMESTIC METER VAULTS TO BE ADJUSTED	DOMESTIC WATER SERVICE BOXES TO BE ADJUSTED	VALVE BOXES TO BE ADJUSTED	ADJUSTING WATER SERVICE LINES
LOCATION	FOOT	EACH	EACH	EACH	EACH
400+72 TO 401+25 RT					1
403+05.06, 36.4' RT				1	
403+08.2, 35.1' RT				1	
403+23.6, 36.4' RT				1	
412+40.8, 40.4' RT				1	
416+40.3, 28.5' RT	1				
416+40.3, 32.6' RT				1	
420+22.7, 25.4' RT	1				
420+22.7, 27.5' RT				1	
420+97.8, 38.4' LT		1			
420+98.5, 34.5' LT			1		
421+87.0, 32.7' LT			1		
421+87.0, 35.5' LT		1			
424+95.0, 30.3' LT			1		
424+95.4, 33.5' LT		1			
429+00.8, 29.3' RT				1	
432+90, 24.9' RT					1
TOTALS	2	3	3	7	2

60255500		60500105	
MANHOLE TO BE AD	DJUSTED	FILLING MANHO	LE:
LOCATION	EACH	LOCATION	
HNSON STREET		GRANT STREET	
1+62.4, 57.7' LT	1	431+62.4, 57.7' LT	
1+64.3, 80.1' LT	1		
TOTAL	2	TOTAL	

X1200036						
SANITARY SERVICE CLEANOUT						
LOCATION	EACH					
JOHNSON STREET						
430+80.7, 21.75' RT	1					
GRANT STREET						
90+44, 48.3' LT	<u>1</u>					
TOTAL	2					

PERMANENT SURVEY MARKERS							
	66700205	66700305					
	PERMANENT SURVEY MARKER TYPE I	PERMANENT SURVEY MARKER TYPE II					
LOCATION	EACH	EACH					
405+18.61, 21.81' RT	1						
406+03.51, 21.96' RT		1					
432+00.79, 12.71' RT	1						
432+77.41, 12.27' RT	1						
TOTALS	3	1					

SIGN SCHEDULE							
			72000100			72800100	
		SIG	N PANEL TY	PE 1			
	R1-1	R3-6	R3-8	R3-9b	R4-7	TELES STEEL SIGN SUPPORT	
LOCATION	SF	SF	SF	SF	SF	FT	
400+00 TO 407+50	18.75			12	6	84	
407+50 TO 415+50	18.75		12.5	6		84	
415+50 TO 422+00	6.25			12		42	
422+00 TO 429+50				6		14	
429+50 TO 433+60	25	7.5	12.5			98	
GRANT ST WEST			6.25		6	28	
GRANT ST EAST	6.25		6.25			28	
SUB-TOTALS	75	7.5	37.5	36	12		
TOTALS	378						

60255500					
MANHOLE TO BE ADJUSTED					
LOCATION	<u>EACH</u>				
JOHNSON STREET					
431+62.4, 57.7' LT	1				
431+64.3, 80.1' LT	<u>1</u>				
TOTAL	2				

60500105						
FILLING MANHOLES						
LOCATION	EACH					
GRANT STREET						
431+62.4, 57.7' LT	1					
TOTAL	1					

♦ IM	EG
714 E. JACKSON STREET MACOMB, IL 61455	PH: 309.833.4594 www.imegcorp.com
Illinois Design Firm Registration © COPYRIGHT 2023 ALL f	

USER NAME = TAB	DESIGNED — LRR/MJC	REVISED — -	
	DRAWN — TAB	REVISED — -	
PLOT SCALE =	CHECKED — MJR/TAB	REVISED	ſ
PLOT DATE = $01/11/2023$	DATE - 01/11/2023	REVISED	
		<u> </u>	

STATE OF ILLINOIS	
DEPARTMENT OF TRANSPORTATION	
	SCALE:

			EET	•	ANTITIES NSTRUCTION
SHEET N	10. 10	OF	107	SHEETS	

F.A.U. RTE.	SECTION		COUNTY	TOTAL SHEETS	SHEET NO.
6926	19-00155-00-P	٧	McDONOUGH	107	10
JOH	INSON ST & GRANT S	Τ	CONTRACT NO	D. 89809	
	ILLINOIS	PROJE	CT NO. 11SC(152)	
	<u> </u>		·		

			X6024242	60235700	60236200	60240210	60240220	60218400	X6021824	60221100	60223800	60223700	60224071	60224446	60224459	54244405
NAME	STATION	STATION OFFSET				INLET TY B 3' DIA TY 1 FR & OL	INLET TY B 3' DIA TY 3 FR & GR			MH TY A 5' DIA			MH TY A 6' DIA M IN 604106	MH TY A 7' DIA TY 1 FR & CL		FLUSH INLET BOX FOR
03-1.1 INLET	410+55.41 JOHNSON SOUTH	28.01' L				1										MEDIANS
03-1 INLET	410+96.50 JOHNSON SOUTH	28.00' L				1										
03-2 INLET	410+96.50 JOHNSON SOUTH	17.75' L	1													
03-3 INLET	410+96.50 JOHNSON SOUTH	17.75' R	1													
04-1 MANHOLE	409+23.68 JOHNSON SOUTH	28.00' L													1	
04-2 INLET	409+08.00 JOHNSON SOUTH	17.83' L	1													
04-4 INLET	409+08.00 JOHNSON SOUTH	18.24' R	1													
04-5 MANHOLE	409+07.68 JOHNSON SOUTH	26.73' R								1						
05-1 MANHOLE	407+91.55 JOHNSON SOUTH	28.00' L												1		
05-2 INLET	409+91.50 JOHNSON SOUTH	17.76' L	1													
05-3 INLET	407+88.56 JOHNSON SOUTH	23.25' R	1													
06-1 MANHOLE	405+83.54 JOHNSON SOUTH	28.00' L												1		
06-2 INLET	405+83.49 JOHNSON SOUTH	17.75' L	1													
06-3 INLET	405+83.50 JOHNSON SOUTH	18.20' R	1													
07-1 INLET	404+52.52 JOHNSON SOUTH	18.51' R	1													
07-2 INLET	404+52.53 JOHNSON SOUTH	34.18' L			1											
08-2 MANHOLE	404+52.53 JOHNSON SOUTH	30.00' L													1	
08-4 MANHOLE	402+72.00 JOHNSON SOUTH	30.00' L													1	
08-5 INLET	403+15.32 JOHNSON SOUTH	44.20' L		1												
08-6 INLET	402+88.21 JOHNSON SOUTH	45.11' L					1									
08-7 INLET	402+71.31 JOHNSON SOUTH	38.28'L				1										
09-2 MANHOLE	402+62.60 JOHNSON SOUTH	20.36' R							1							
09-3 INLET	403+07.70 JOHNSON SOUTH	51.71' R	1													
01-2 MANHOLE	420+00.00 JOHNSON SOUTH	24.58' L													1	
01-3 MANHOLE	421+11.86 JOHNSON SOUTH	24.08' L								1						
01-3.1 INLET	421+11.86 JOHNSON SOUTH	17.79' L	1													
01-3.2 INLET	421+11.86 JOHNSON SOUTH	17.79' R	1													
01-4 MANHOLE	424+70.86 JOHNSON SOUTH	24.08' L								1						
01-4.1 INLET	424+70.86 JOHNSON SOUTH	17.79' L	1													
01-4.2 INLET	424+70.86 JOHNSON SOUTH	17.79' R	1													
01-4.3 INLET	424+70.86 JOHNSON SOUTH	31.80' L			1											
01-5 MANHOLE	425+59.99 JOHNSON SOUTH	24.07' L						1								
01-6 INLET	425+92.00 JOHNSON SOUTH	17.79' L	1													
01-7 INLET	425+92.00 JOHNSON SOUTH	17.79' R	1													
02-1 INLET	420+00.00 JOHNSON SOUTH	17.79' L	1													
02-2 INLET	420+01.92 JOHNSON SOUTH	24.59' R	1													
02-3 MANHOLE	419+27.25 JOHNSON SOUTH	46.15' R													1	
02-3.1 INLET	419+26.48 JOHNSON SOUTH	24.36' R	1													
02-4 MANHOLE	417+56.00 JOHNSON SOUTH	47.93' R											1			
02-4.1 INLET	417+56.00 JOHNSON SOUTH	17.79' R	1													
02-4.2 INLET	417+56.00 JOHNSON SOUTH	17.79' L	1													
02-5 MANHOLE	414+51.62 JOHNSON SOUTH	47.46' R									1					
02-5.1 INLET	414+51.62 JOHNSON SOUTH	25.19' R	1													
02-5.2 INLET	414+51.62 JOHNSON SOUTH	17.79' L	1													
02-6 MANHOLE	413+86.03 JOHNSON SOUTH	50.18' R								1						
02-6.1 INLET	413+80.67 JOHNSON SOUTH	26.18' R	1													
02-7 INLET	413+50.07 JOHNSON SOUTH	52.45' R														1
11-1 MANHOLE	432+18.34 JOHNSON SOUTH	24.89' R										1				
11-1.1 INLET	432+16.49 JOHNSON SOUTH	63.15' R	1													
11-2 INLET	431+67.43 JOHNSON SOUTH	18.92' R	1													
11-3 MANHOLE	431+63.90 JOHNSON SOUTH	33.10' L	1													
11-4 INLET	431+88.36 JOHNSON SOUTH	59.53' L	1													
12-1 INLET	432+94.97 JOHNSON NORTH	25.11' R	1													
12-2 INLET	432+94.95 JOHNSON NORTH	18.77' L	1													
12-3 MANHOLE	433+43.40 JOHNSON NORTH	21.85' R						1								
13-1 INLET	92+68.38 GRANT STREET EAST	20.52' R		1												
	LS		30	2	2	3	1	2	1	4	1	1	1	2	5	1

714 E. JACKSON STREET
MACOMB, IL 61455

Www.imegcorp.com

Illinois Design Firm Registration #184.007637-0014

 USER NAME = TAB
 DESIGNED — LRR/MJC
 REVISED —

 DRAWN — TAB
 REVISED —

 PLOT SCALE = CHECKED — MJR/TAB
 REVISED —

 PLOT DATE = 01/11/2023
 DATE — 01/11/2023
 REVISED —

STATE OF ILLINOIS
DEPARTMENT OF TRANSPORTATION

SCHEDULES OF QUANTITIES
JOHNSON STREET RECONSTRUCTION
MACOMB, ILLINOIS

SHEET NO. 11 OF 107 SHEETS

SCALE:

F.A.U. RTE. SECTION COUNTY TOTAL SHEET NO. 6926 19-00155-00-PV McDONOUGH 107 11

JOHNSON ST & GRANT ST CONTRACT NO. 89809

ILLINOIS PROJECT NO. 11SC(152)

												STORM S	EWER PIPE												
	550A0050	550A2320	550A0070	550A2330	550A0090	550A2340	550A0120	550A0180	550A2410	550A0190	550A0340	550A0380	550A0410	550A0450	550A2600	550A0430	550A0470	542A5497	542D0220	54213657	54213687	54213693	54214527	54262715	20800150
		RG CLASS A, TYPE 1, 12"		RG CLASS A, TYPE 1, 15"		RG CLASS A, TYPE 1, 18"			RG CLASS A, TYPE 1, 42"		CLASS A, TYPE 2, 12"	CLASS A, TYPE 2, 18"	CLASS A, TYPE 2, 24"		RG CLASS A, TYPE 2, 36"		CLASS A, TYPE 2, 42"	PIPE CULVERT CLASS A, TYPE 1 EQRS 42"	PIPE CULVERT CLASS D, TYPE 1, 15"	PRECAST CONC FLAR END SEC 12"	PRECAST CONC FLAR END SEC 42"	PRECAST CONC FLAR END SEC 48"			TRENCH BACKFILL
STRUCTURE-STRUCTURE	FOOT	FOOT	FOOT	FOOT	FOOT	FOOT	FOOT	FOOT	FOOT	FOOT	FOOT	FOOT	FOOT	FOOT	FOOT	FOOT	FOOT	FOOT	3, 3	EA	EA	EA	EA	EA	CY
01-7 INLET - 01-6 INLET	1001	1001	33	1001	1001	1001	1001	1001	1001	1001	1001	1001	1001	1001	1001	1001	1001	1001		LA	LA	LA.	LA.	LA	8.2
01-6 INLET - 01-5 MANHOLE			33									29													3.8
01-5 MANHOLE - 01-4 MANHOLE												85													16.6
01-4 MANHOLE - 01-3 MANHOLE													354												167.5
01-3 MANHOLE - 01-2 MANHOLE													106												207.5
01-2 MANHOLE - FE 01-2.1																	175								
01-4.2 INLET - 01-4.1 INLET	33																								6.4
01-3.2 INLET - 01-3.1 INLET	33																								6.7
01-3.1 INLET - 01-3 MANHOLE	2																								0.5
02-7 INLET - 02-6 MANHOLE							32																		
02-6 MANHOLE - 02-5 MANHOLE																60									36.3
02-5 MANHOLE - 02-4 INLET														298											
02-4 MANHOLE - 02-3 MANHOLE														165											
02-3 MANHOLE - 01-2 MANHOLE															95										119.8
02-2 INLET - 02-1 INLET	39																								10
02-1 INLET - 01-2 MANHOLE	2																								0.6
02-6.1 INLET - 02-6 MANHOLE	_			20																					4.1
02-5.2 INLET - 02-5.1 INLET	40			1																					7.3
02-5.1 INLET - 02-5 MANHOLE	1	18																							3.9
02-4.2 INLET - 02-4.1 INLET		10	33										-							 					5.5
02-4.1 INLET - 02-4.1 INLET			- 33	27			+		+				 							 					4.6
		18		21																					16.3
02-3.1 INLET - 02-3 MANHOLE	2	10					+													 					0.5
01-4.1 INLET - 01-4 MANHOLE				85																					17.1
11-4 INLET - 11-1 MANHOLE				63	49		_																		13.2
11-3 INLET - 11-2 INLET					49							40													
11-2 INLET - 11-1 MANHOLE												48	72												25.3
11-1 MANHOLE - 12-1 INLET													73												61.8
12-2 INLET - 12-1 INLET				41			-						45												6.8
12-1 INLET - 12-3 MANHOLE													45												16.6
11-1.1 INLET - 11-1 MANHOLE	35																								10.1
FROM EXISTING 12" - 11-1.1 INLET											38														0.3
13-1 INLET - 11-1.1 INLET	95																								14.4
01-4.3 INLET - 01-4 MANHOLE	4																								
03-3 INLET - 03-2 INLET	33																								6.1
03-2 INLET - 03-1 MANHOLE	7																								0.6
03-1 INLET - 03-1.1 INLET											138														
03-1.1 INLET - FE 03-1.2											16														
04-5 MANHOLE - 04-4 INLET					5																				0.6
04-4 INLET - 04-2 INLET					33																				8.5
04-2 INLET - 04-1 MANHOLE					14																				1.9
EXISTING 18" RCP - 04-5 MANHOLE						11																			2.7
05-3 INLET - 05-2 INLET	39																								8
05-2 INLET - 05-1 MANHOLE	5																								0.6
06-3 INLET - 06-2 INLET	33																								7.1
06-2 INLET - 06-1 MANHOLE	5																								0.7
07-1 INLET - 08-2 MANHOLE	43																								7
FE 8 - 08-4 MANHOLE								14																	
08-4 MANHOLE - 08-2 MANHOLE									173																21.1
08-2 MANHOLE - 06-1 MANHOLE								123																	
06-1 MANHOLE - 05-1 MANHOLE								201																	
05-1 MANHOLE - 04-1 MANHOLE								126																	
08-6 INLET - 08-7 INLET											13														
09-3 INLET - 09-2 INLET						51																			11.1
09-2 INLET - 08-4 MANHOLE							46																		13.2
08-5 INLET - 08-6 INLET		25																							4.4
08-7 INLET - 08-4 MANHOLE											2														
10-1 END SEC - 10.2 END SEC																		68							7.8
04-1 MANHOLE - FE 4-1.1										23															
07-2 INLET - 08-2 MANHOLE	10																								
FE 10-1A TO FE 10-1B																			56						
400+34, 23.2' RT - FE 10-1A																								1	
400+94, 25.2' RT - FE 10-1B																								1	
401+14.19, 35.52' RT - FE 10-1																							1		
401+54, 38.09' LT - FE 10-2																				1			1		
402+51.35, 45.16' LT - FE 8-4																					1		_		
409+45.2, 54.7' LT - FE 4-11																					_	1			
409+49.85, 50.64' LT - FE 03-1.2																				1		<u> </u>			
419+94.9, 210.2' LT - FE 01-2.1																				<u> </u>	1				
		61	66	173	101	62	78	464	173	23	207	162	578	463	95	60	175	68	56	1	2	1	2	2	686
TOTAL	.S 460																								

y, March 14, 2023 4:35:39 PM 19\19000882.01\DESIGN\CIVIL\C3D\

IMEG

 USER NAME = TAB
 DESIGNED — LRR/MJC
 REVISED —

 DRAWN — TAB
 REVISED —

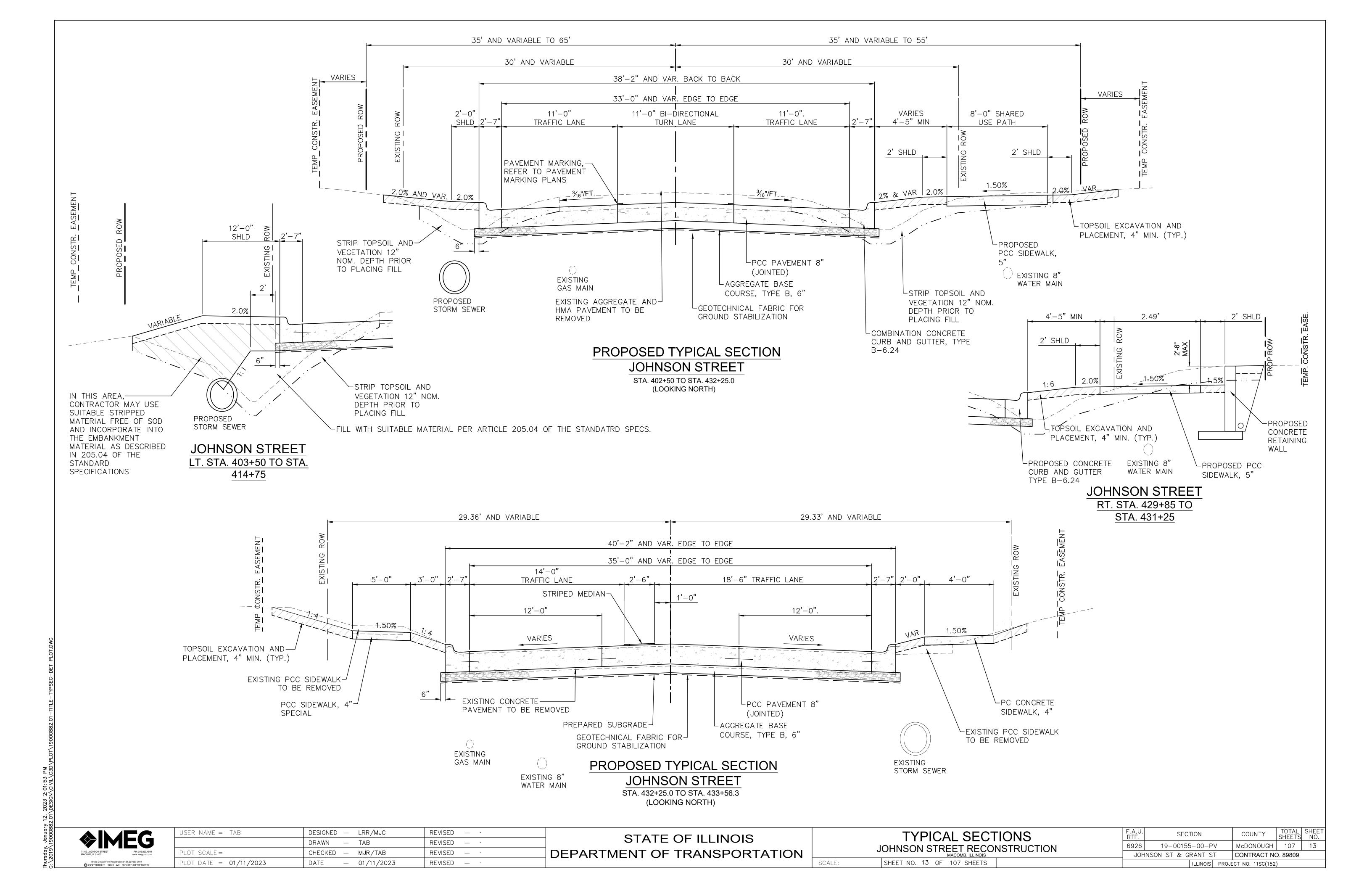
 PLOT SCALE = CHECKED — MJR/TAB
 REVISED —

 PLOT DATE = 01/11/2023
 DATE — 01/11/2023
 REVISED —

STATE OF ILLINOIS
DEPARTMENT OF TRANSPORTATION

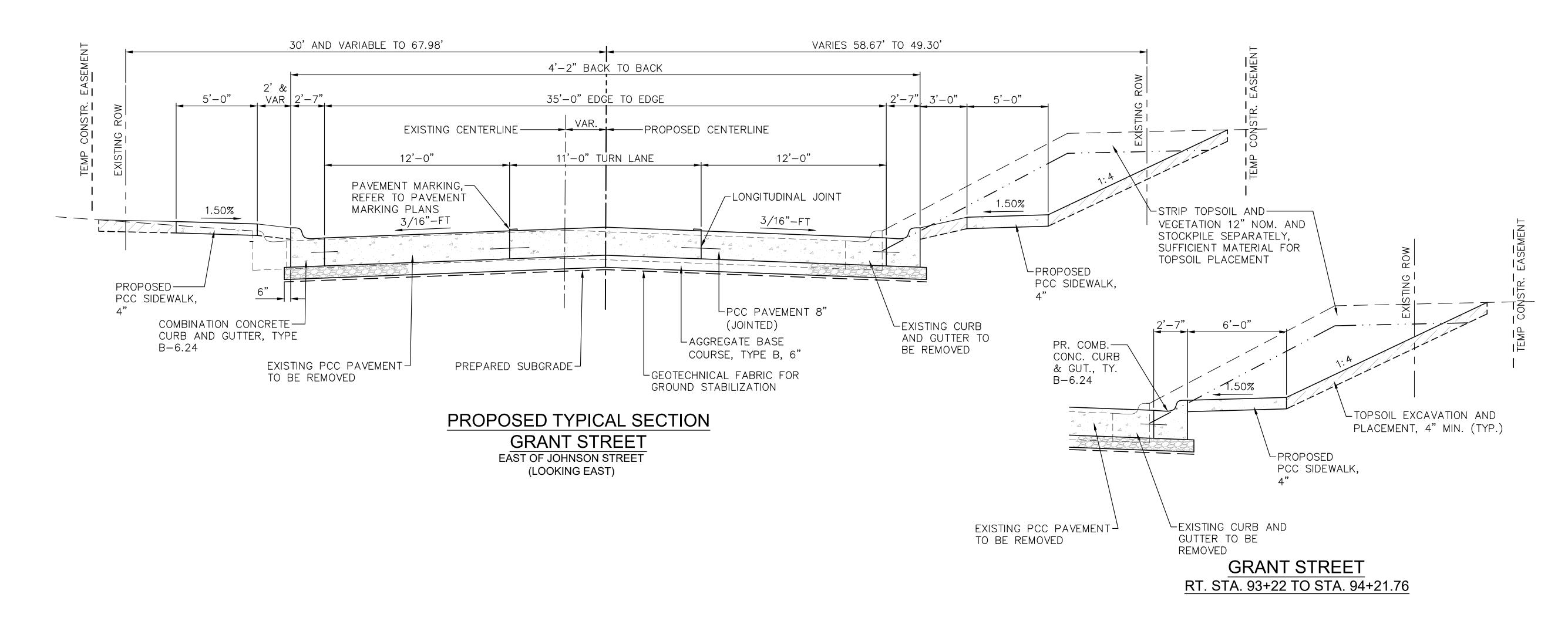
SCHEDULES OF QUANTITIES
JOHNSON STREET RECONSTRUCTION

SHEET NO. 12 OF 107 SHEETS



PROPOSED TYICAL SECTION

GRANT STREET WEST OF JOHNSON ST (LOOKING EAST)



SCALE:

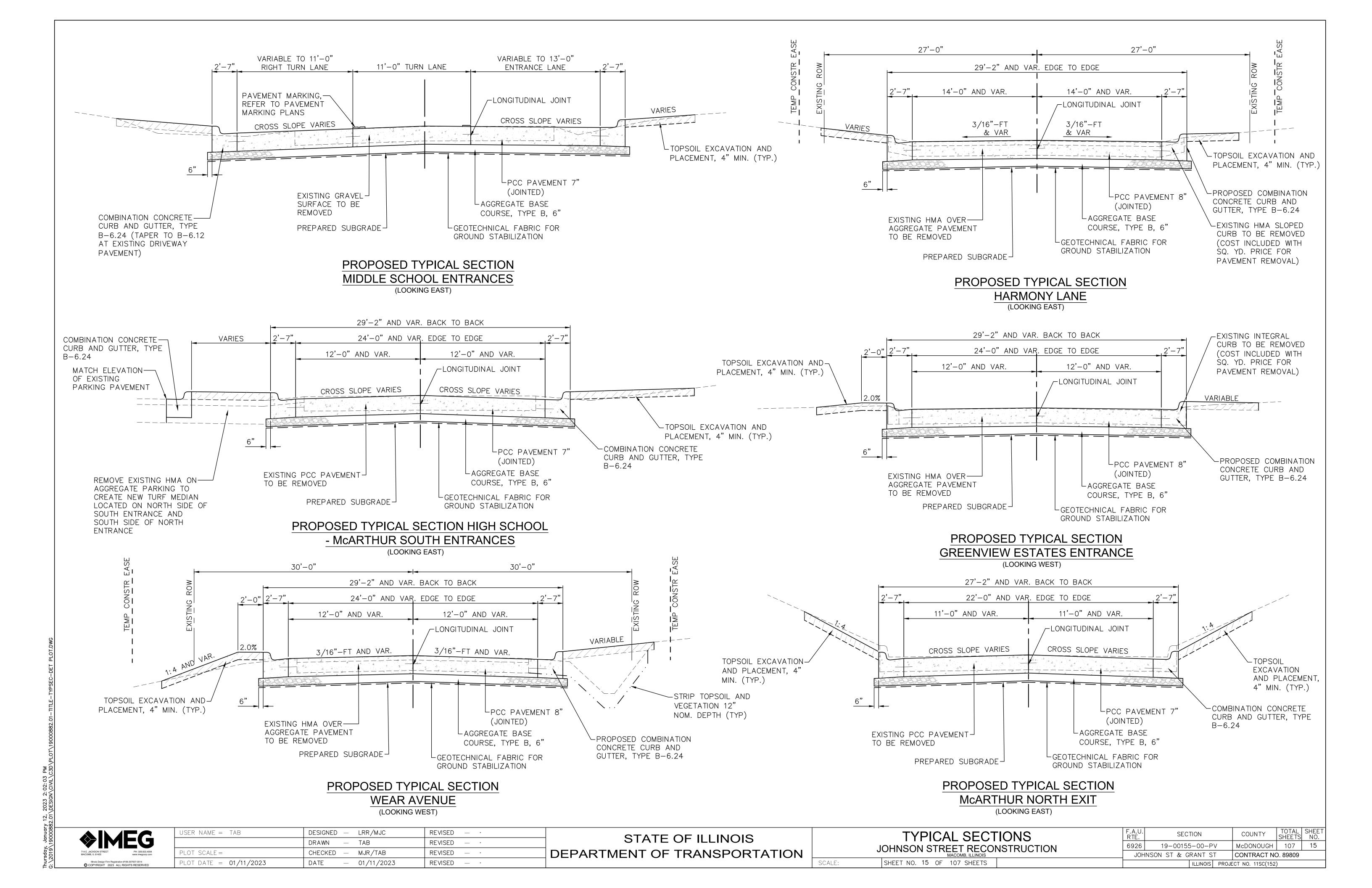
♦IM	EG
714 E. JACKSON STREET MACOMB, IL 61455	PH: 309.833.4594 www.imegcorp.com
Illinois Design Firm Registratio	

DESIGNED LRR/MJC JSER NAME = TAB REVISED DRAWN TAB REVISED PLOT SCALE = CHECKED MJR/TAB REVISED - -PLOT DATE = 01/11/2023DATE - 01/11/2023 REVISED - -

STATE OF ILLINOIS DEPARTMENT OF TRANSPORTATION

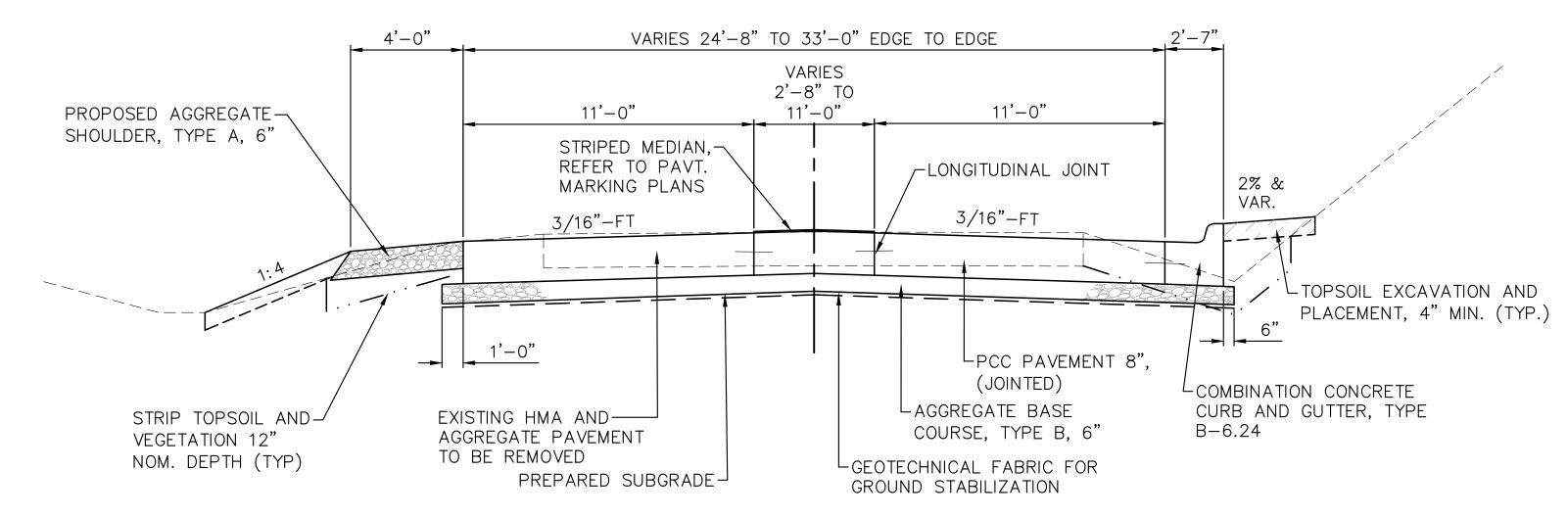
TYPICAL SECTIONS JOHNSON STREET RECONSTRUCTION SHEET NO. 14 OF 107 SHEETS

TOTAL SHEE SHEETS NO. SECTION McDONOUGH 107 14 19-00155-00-PV CONTRACT NO. 89809 JOHNSON ST & GRANT ST ILLINOIS PROJECT NO. 11SC(152)



PROPOSED TYPICAL SECTION JOHNSON STREET SOUTH TRANSITION

STA. 400+50 TO 402+50 (LOOKING NORTH)



PROPOSED TYPICAL SECTION GRANT STREET WEST TRANSITION STA. 86+00 TO 87+50

(LOOKING EAST)

♦IM	EG
714 E. JACKSON STREET MACOMB, IL 61455	PH: 309.833.4594 www.imegcorp.com
Illinois Design Firm Registratio	

USER NAME = TAB	DESIGNED —	LRR/MJC	REVISED — -	
	DRAWN —	TAB	REVISED — -	
PLOT SCALE =	CHECKED —	MJR/TAB	REVISED — -	[
PLOT DATE = $01/11/2023$	DATE —	01/11/2023	REVISED — -	

STATE OF ILLINOIS	
DEPARTMENT OF TRANSPORTATION	
	SCALE:

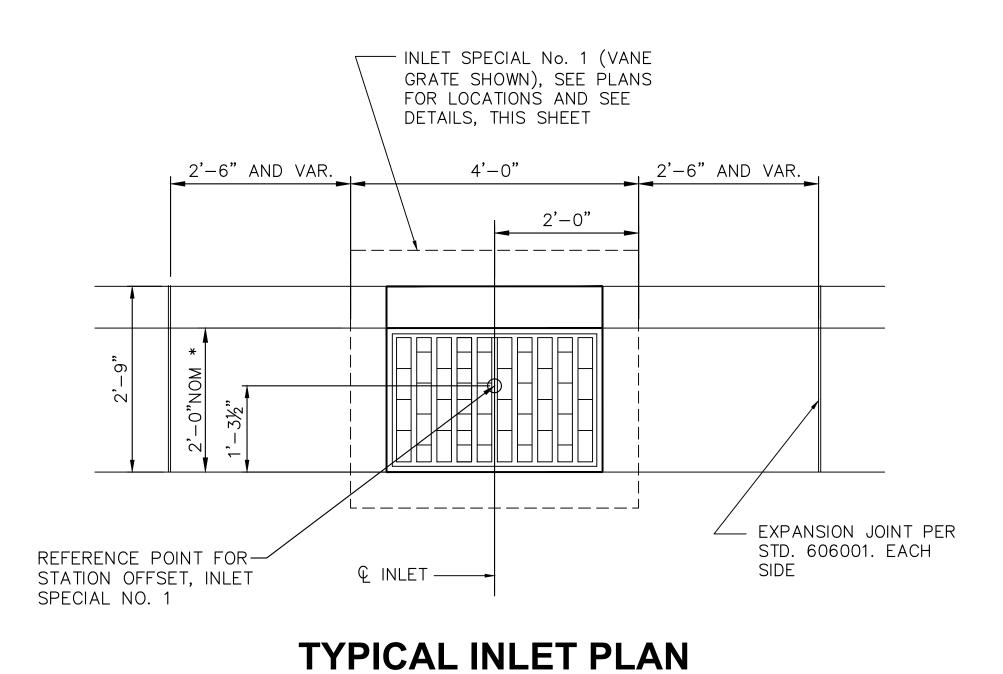
J				ECO	IONS NSTRUCTION	
	SHEET NO.	16 OF	107 SHE	ETS		

F.A.U. RTE. SECTION COUNTY TOTAL SHEET NO.

6926 19-00155-00-PV McDONOUGH 107 16

JOHNSON ST & GRANT ST CONTRACT NO. 89809

ILLINOIS PROJECT NO. 11SC(152)



VARIES EXPANSION JOINT PER STD. 606001. EACH REFERENCE POINT FOR-Q INLET ---STATION OFFSET = CENTER OF STRUCTURE FOR CIRCULAR STRUCTURES

TYPICAL MANHOLE PLAN WITH

CURB INLET FRAME

FRAME AND GRATE, SEE NOTE 1 - GRATE=ELEVATION, SEE PLAN FOR EACH ELEVATION — C.C.C.&G, TYPE B6.24 PAVEMENT, 7" OR 8" 님 1'-3½" GROUT BED, TYPICAL 3'-0" PRECAST CONCRETE SECTIONS OUTLET CONSTRUCTED IN PIPE ACCORDANCE WITH ARTICLE 602.07 . 4. . 4.

NOTE: 1. FRAME AND GRATE FOR INLETS SPECIAL No. 1 SHALL BE IN ACCORDANCE WITH DISTRICT STANDARD 604001-D4. DIAGONAL GRATE SHALL BE USED IN SAG LOCATIONS. VANE GRATE SHALL BE USED AT ALL OTHER LOCATIONS.

- 2. INLET TO BE CONSTRUCTED IN ACCORDANCE WITH SECTION 602 OF THE STANDARD SPECIFICATIONS AND THE SPECIAL PROVISIONS FOR THIS PROJECT.
- 3. REINFORCEMENT SHALL BE IN ACCORDANCE WITH IDOT STANDARD DRAWING 602006-04, CATCH BASIN TYPE

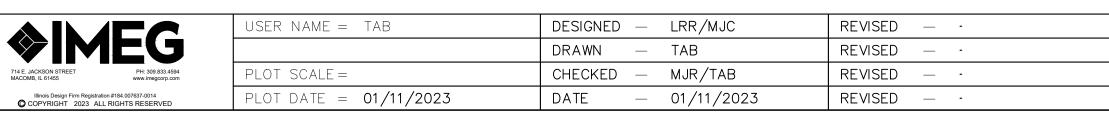
FRONT ELEVATION

└ SAND CUSHION

SECTION

Q INLET —

INLET SPECIAL NO. 1 DETAIL



STATE OF ILLINOIS DEPARTMENT OF TRANSPORTATION

TYPICAL DETAILS JOHNSON STREET RECONSTRUCTION SHEET NO. 17 OF 107 SHEETS

SCALE:

SECTION 19-00155-00-PV McDONOUGH 107 JOHNSON ST & GRANT ST

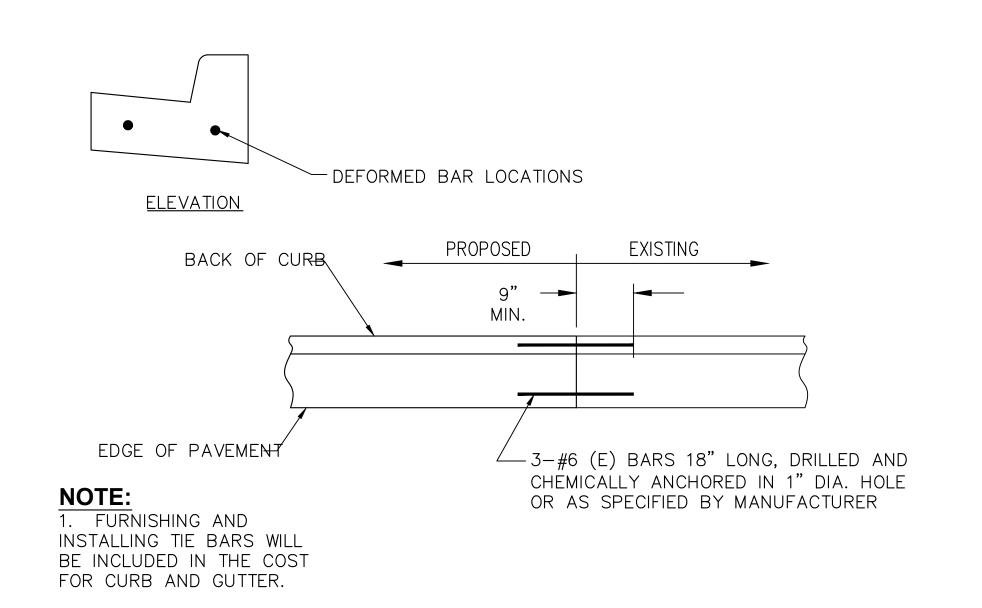
ROADWAY SURFACE HMA SURFACE REMOVAL-(BUTT JOINT) HMA SURFACE ---COURSE, 2" (ONE LIFT)

- EXISTING HMA

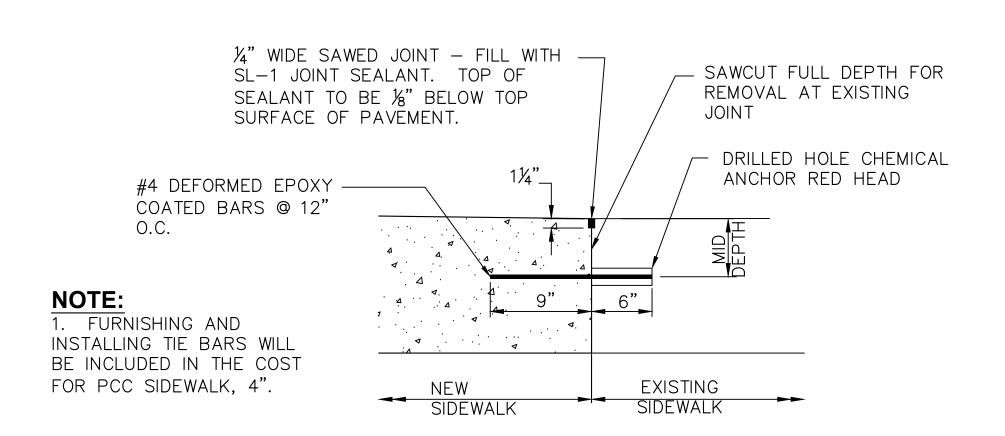
BUTT JOINT DETAIL

SAWCUT PRIOR TO —

HMA PLACEMENT

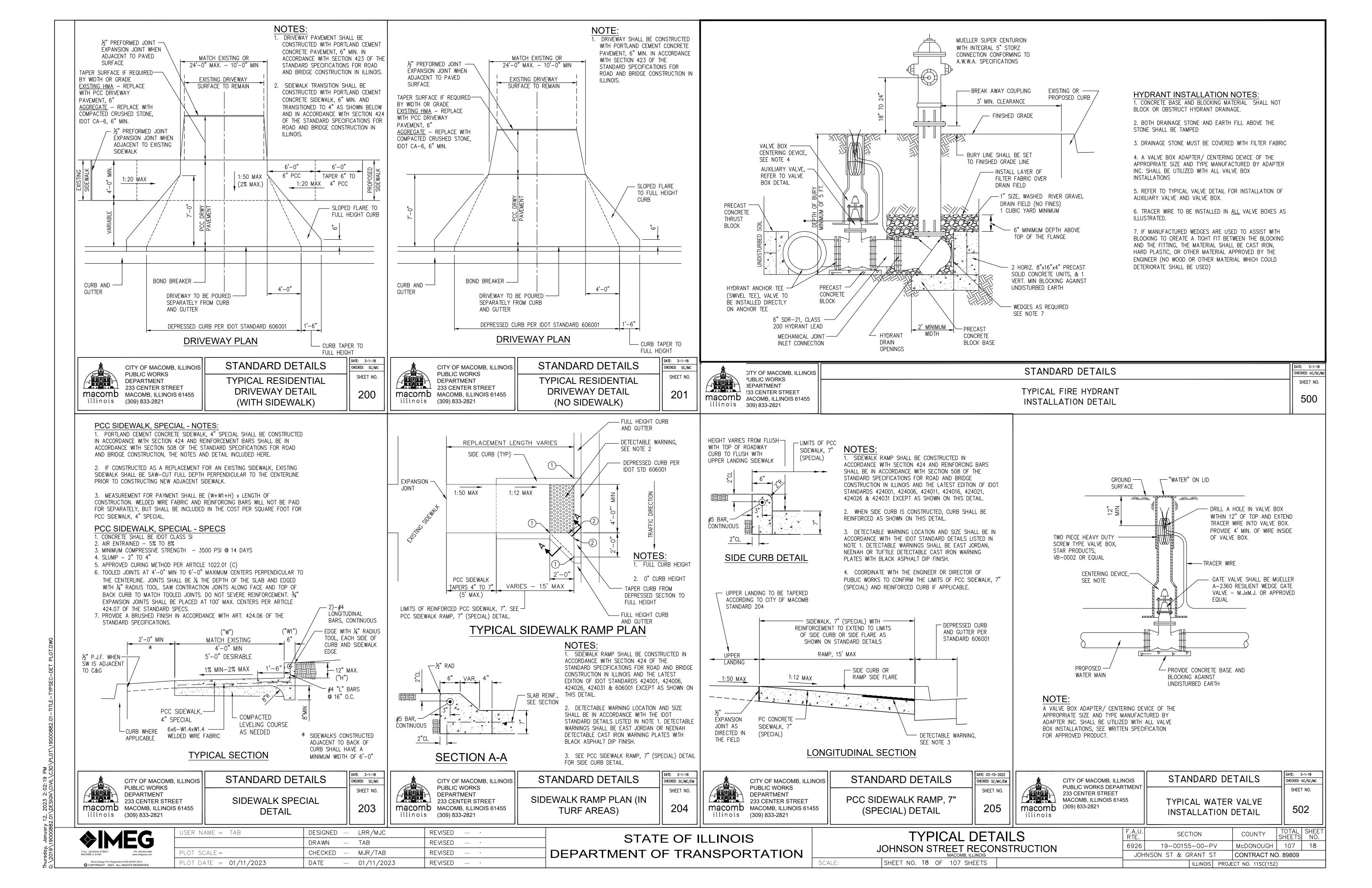


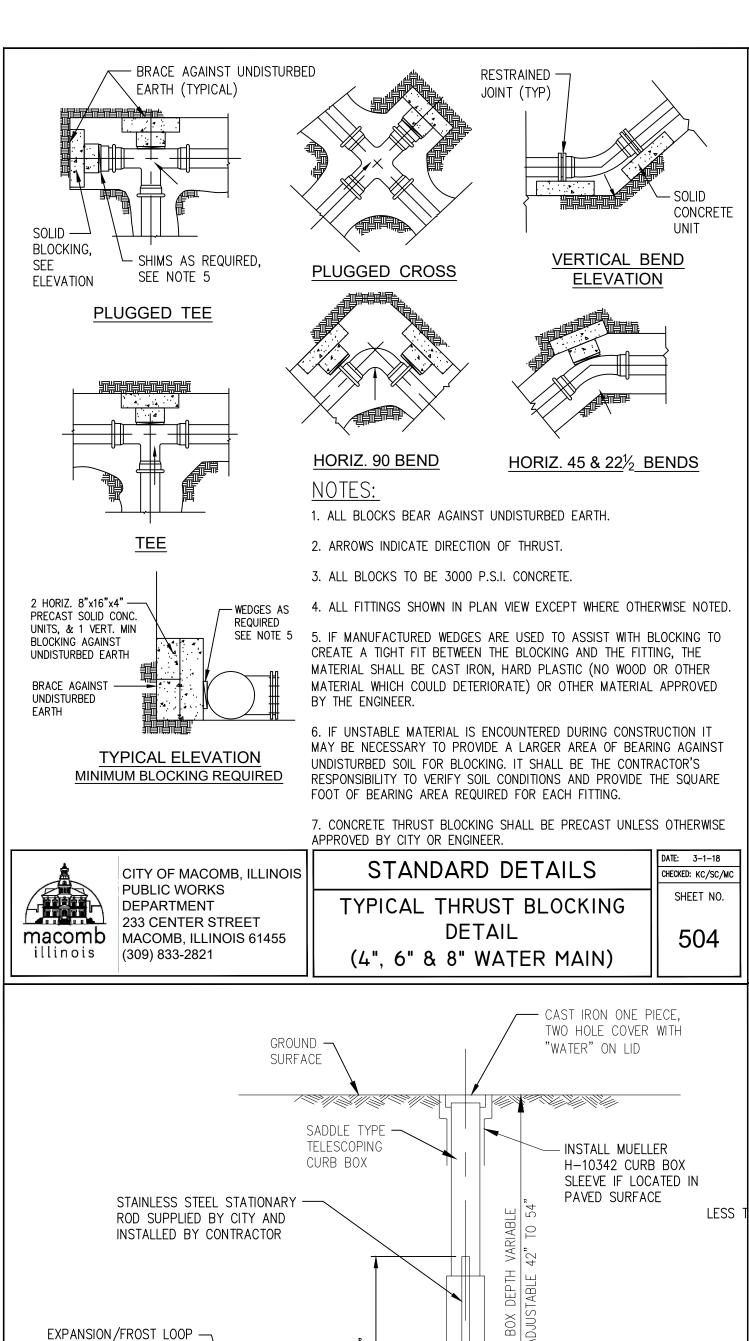
TIE TO EXISTING CURB DETAIL



TIE TO EXISTING SIDEWALK DETAIL

TOTAL SHEE SHEETS NO.





MASONRY

SUPPORT

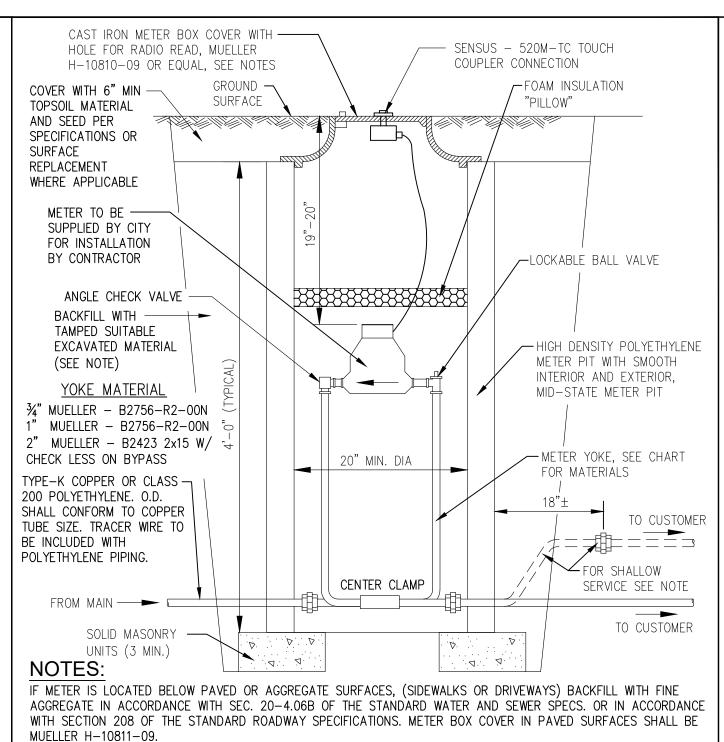
SIZE

SADDLE

MODEL

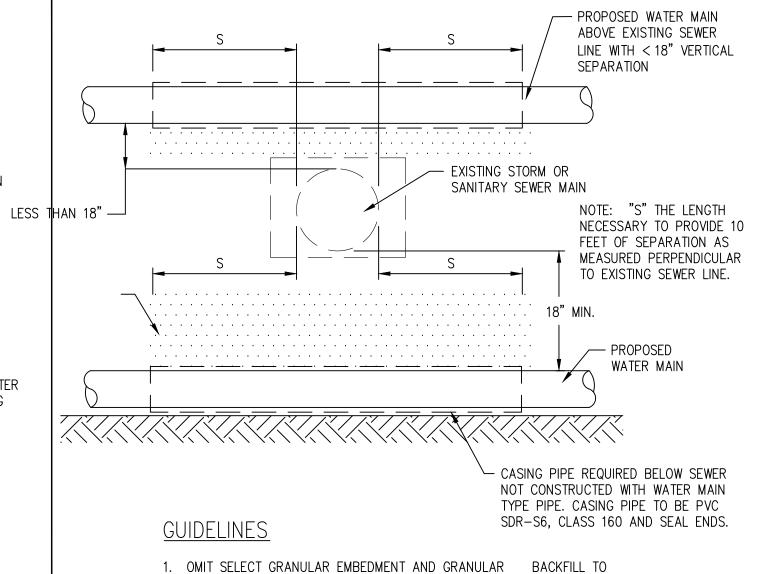
H-13000 OR S-13000

H-13000 OR S-13000



FOR SHALLOW SERVICES: IF THE EXISTING WATER SERVICE ON THE CUSTOMER SIDE OF THE METER PIT IS LESS THAN 4' DEEP THE CONTRACTOR SHALL CUT THE EXISTING SERVICE AT 18"± FROM THE PIT, INSTALL A NEW COPPER "GOOSENECK" TO REACH THE REQUIRED DEPTH OF 4' MIN. COVER. THE CONTRACTOR SHALL THEN PROCEED WITH THE INSTALLATION OF THE NEW METER AND PIT AS SHOWN IN THIS DETAIL

		REV: 05-10-21 - METER SUPPL	FD BA CITA
<u> </u>		STANDARD DETAILS	DATE: 05-10-2
	CITY OF MACOMB, ILLINOIS PUBLIC WORKS	STANDARD DETAILS	CHECKED: KC/SC/
	DEPARTMENT	WATER METER	SHEET NO.
macomb	233 CENTER STREET MACOMB, ILLINOIS 61455	INSTALLATION DETAIL	505
illinois	(309) 833-2821	(METER SIZE 2" & UNDER)	



ONE (1) FOOT OVER TOP OF WATER MAIN AND USE SELECT EXCAVATED MATERIAL (CLASS IV) AND COMPACT THE LENGTH OF CASING.

2. IF SELECT GRANULAR BACKFILL EXISTS, REMOVE WITHIN WIDTH OF EXISTING SEWER TRENCH AND REPLACE WITH SELECT EXCAVATED MATERIAL (CLASS IV) AND COMPACT TO A MINIMUM OF 95% STANDARD PROCTOR DENSITY. ÁS AN OPTION, CLSM MAY BE USED.

3. PROVIDE ADEQUATE SUPPORT FOR SEWER LINE TO PREVENT DAMAGE DUE TO SETTLEMENT.

4. WHEN WATER MAIN IS ABOVE SEWER, POINT LOADS SHALL NOT BE ALLOWED BETWEEN WATER MAIN CASING AND SEWER.

> WATER AND SEWER SEPARATION REQUIREMENTS

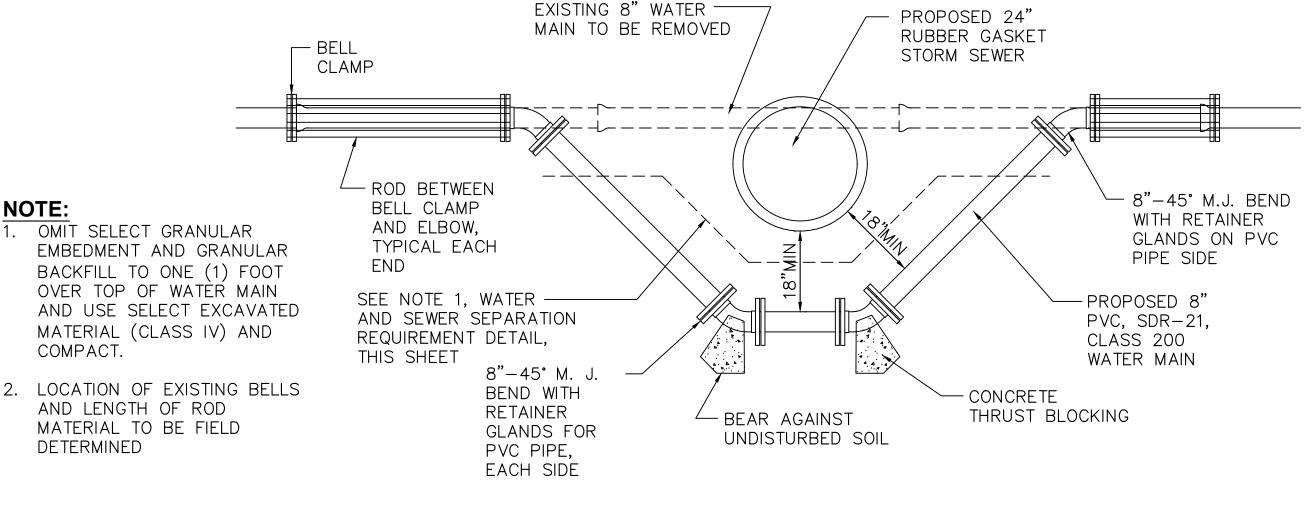
> > NOT TO SCALE

COMPACT.

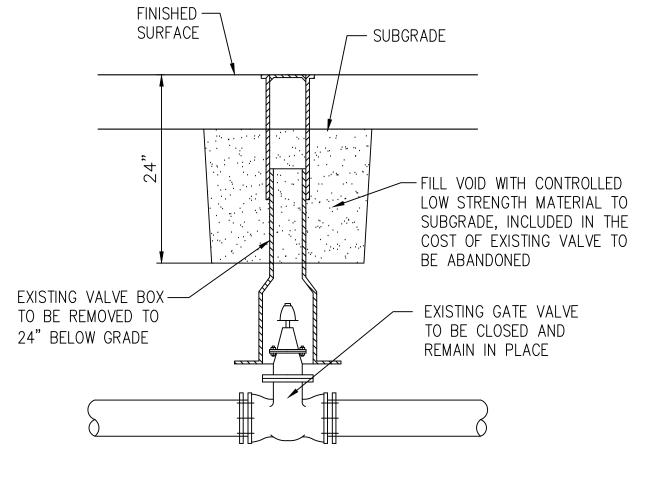
DETERMINED

- 2. INSIDE DIAMETER OF REPLACEMENT PIPE AND EXISTING SEWER PIPE SHALL BE IDENTICAL AND/OR INVERTS OF BOTH PIPES IN EACH END SHALL BE AT THE SAME ELEVATION TO ASSURE A SMOOTH FLOWLINE.
- REMOVED AND REPLACE IN ACCORDANCE WITH THE NEW CLEANOUT. COST FOR COMPLETE REMOVAL OF EXISTING CLEANOUT AND REPLACEMENT OF EXISTING CARRIER PIPE SHALL BE INCLUDED IN THE CONTRACT

SCALE:



TUPICAL WATER MAIN ADJUSTMENT **BELOW STORM SEWER DETAIL**



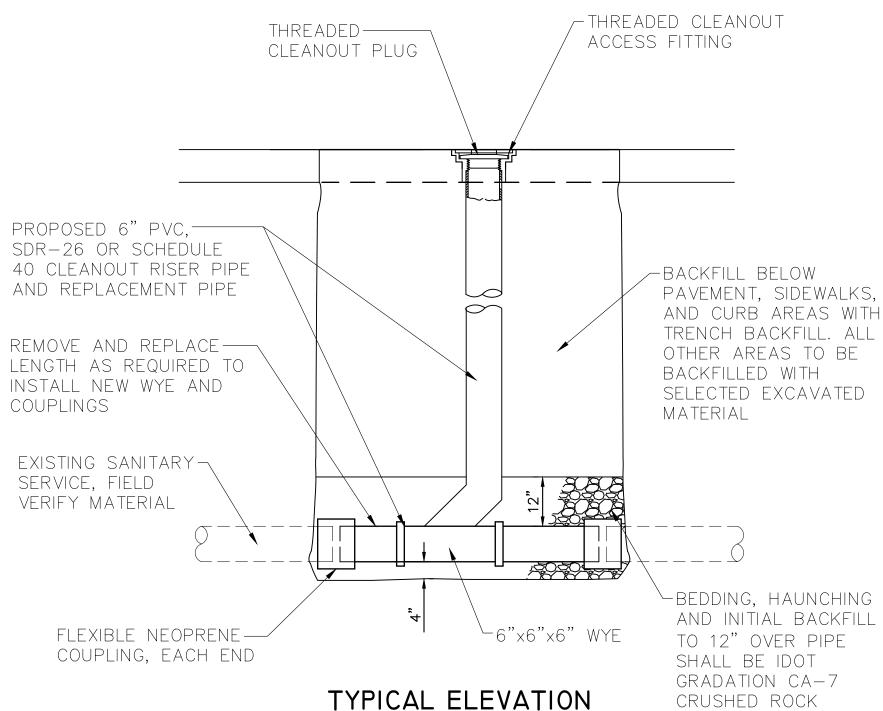
ABANDONED DETAIL NOT TO SCALE

CLEANOUT NOTES

1. REPLACEMENT PIPE SHALL BE PVC, SDR 26. OR SCHEDULE 40 SEWER PIPE MATERIAL

WATER VALVE BOXES TO BE

- 3. COUPLING BETWEEN EXISTING PIPE AND REPAIR PIPE ON EACH END SHALL BE OF FLEXIBLE NEOPRENE TYPE MATERIAL WITH STAINLESS STEEL BANDS, SUCH AS FERNCO WITH SHEAR RINGS, OR EQUAL.
- 4. EXISTING CLEANOUT SHALL BE REMOVED AND PIPE PRICE FOR THE NEW SANITARY SERVICE CLEANOUT.



SANITARY SERVICE CLEANOUT DETAIL NOT TO SCALE

illinois (309) 833-2821

CORPORATION —

STOP, C.C. INLET

TAP -

∠WATERMAIN

WITH POLYETHYLENE PIPING.

SERVICE PIPING SHALL BE TYPE-K

COPPER OR CLASS 200 POLYETHYLENE.

O.D. SHALL CONFORM TO COPPER TUBE

SIZE. TRACER WIRE TO BE INCLUDED

NOTE:

-BRONZE SERVICE

SADDLE

CITY OF MACOMB, ILLINOIS

PUBLIC WORKS

DEPARTMENT 233 CENTER STREET

macomb MACOMB, ILLINOIS 61455

DESIGNED JSER NAME = TAB LRR/MJC REVISED DRAWN TAB REVISED PLOT SCALE = CHECKED MJR/TAB REVISED PLOT DATE = 01/11/2023DATE - 01/11/2023 REVISED — -

— APPROVED WATER

SERVICE PIPING

SADDLE TYPE

CURB

H-15008N | H-1504-2N | H-10314

H-15008N | B-25209N | H-10386

REV: 05-10-21 - STA. ROD SUPPLIED BY CITY

VALVE

MODEL

CURB

MODEL

DATE: 05-10-21

CHECKED: KC/SC/MC

SHEET NO.

503

BOX

CURB VALVE

CORPORATION

STOP

MODEL

H-13000 OR S-13000 | H-15008N | H-1504-2N | H-10314

2" | H-13000 OR S-13000 | H-15008N | B-25209N | H-10386

SERVICE ITEMS AS MANUFACTURED BY MUELLER. SEE SPECIAL

PROVISION FOR OTHER ACCEPTABLE MANUFACTURERS

STANDARD DETAILS

TYPICAL WATER SERVICE

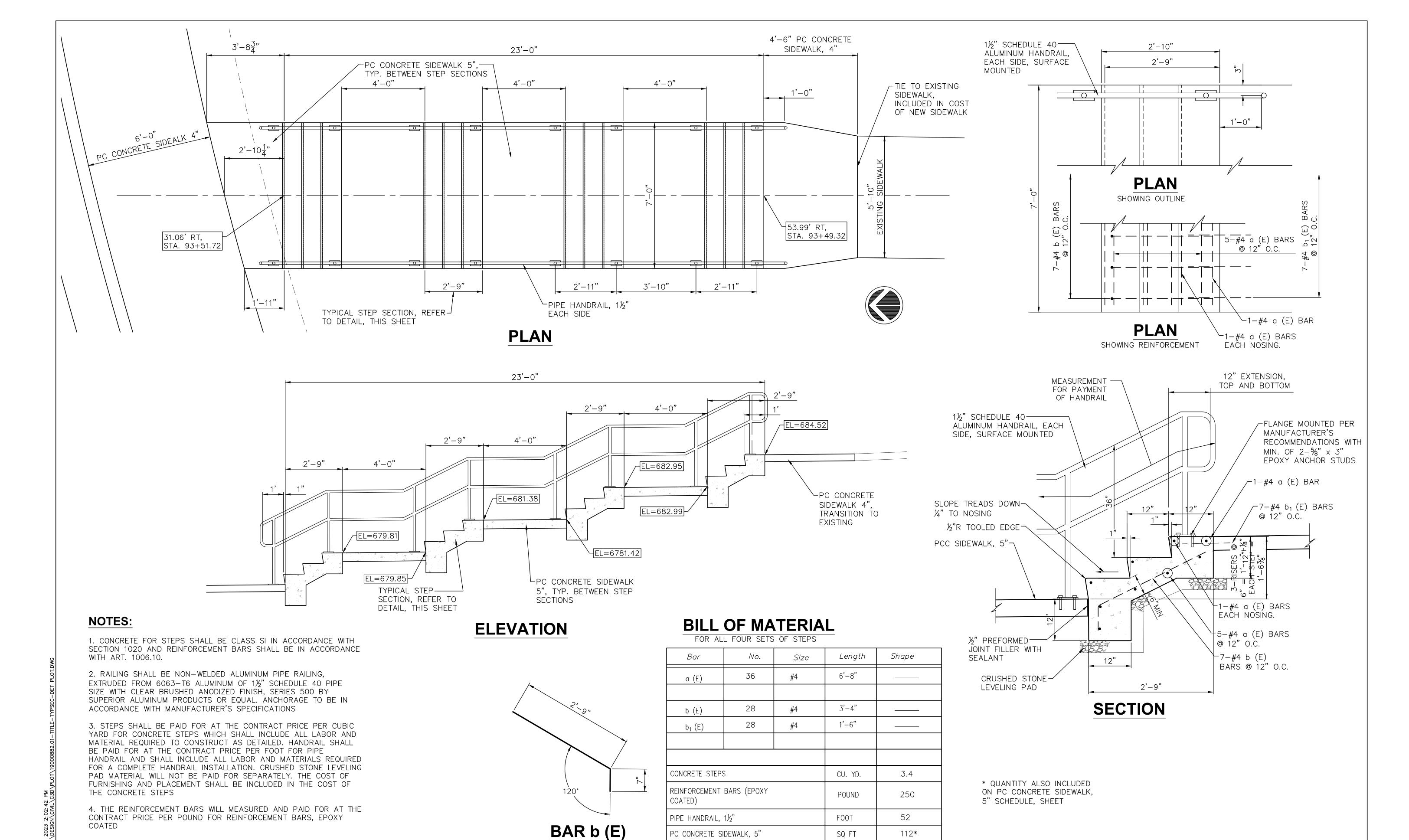
INSTALLATION DETAIL

LIST OF APPROVED MATERIALS

STATE OF ILLINOIS DEPARTMENT OF TRANSPORTATION

TYPICAL DETAILS JOHNSON STREET RECONSTRUCTION SHEET NO. 19 OF 107 SHEETS

TOTAL SHEE SHEETS NO. SECTION 6926 19-00155-00-PV McDONOUGH | 107 | JOHNSON ST & GRANT ST CONTRACT NO. 89809 ILLINOIS PROJECT NO. 11SC(152)



JSER NAME = TAB DESIGNED LRR/MJC REVISED - -DRAWN TAB REVISED - -PLOT SCALE = CHECKED MJR/TAB REVISED - -PLOT DATE = 01/11/2023DATE - 01/11/2023 REVISED — -

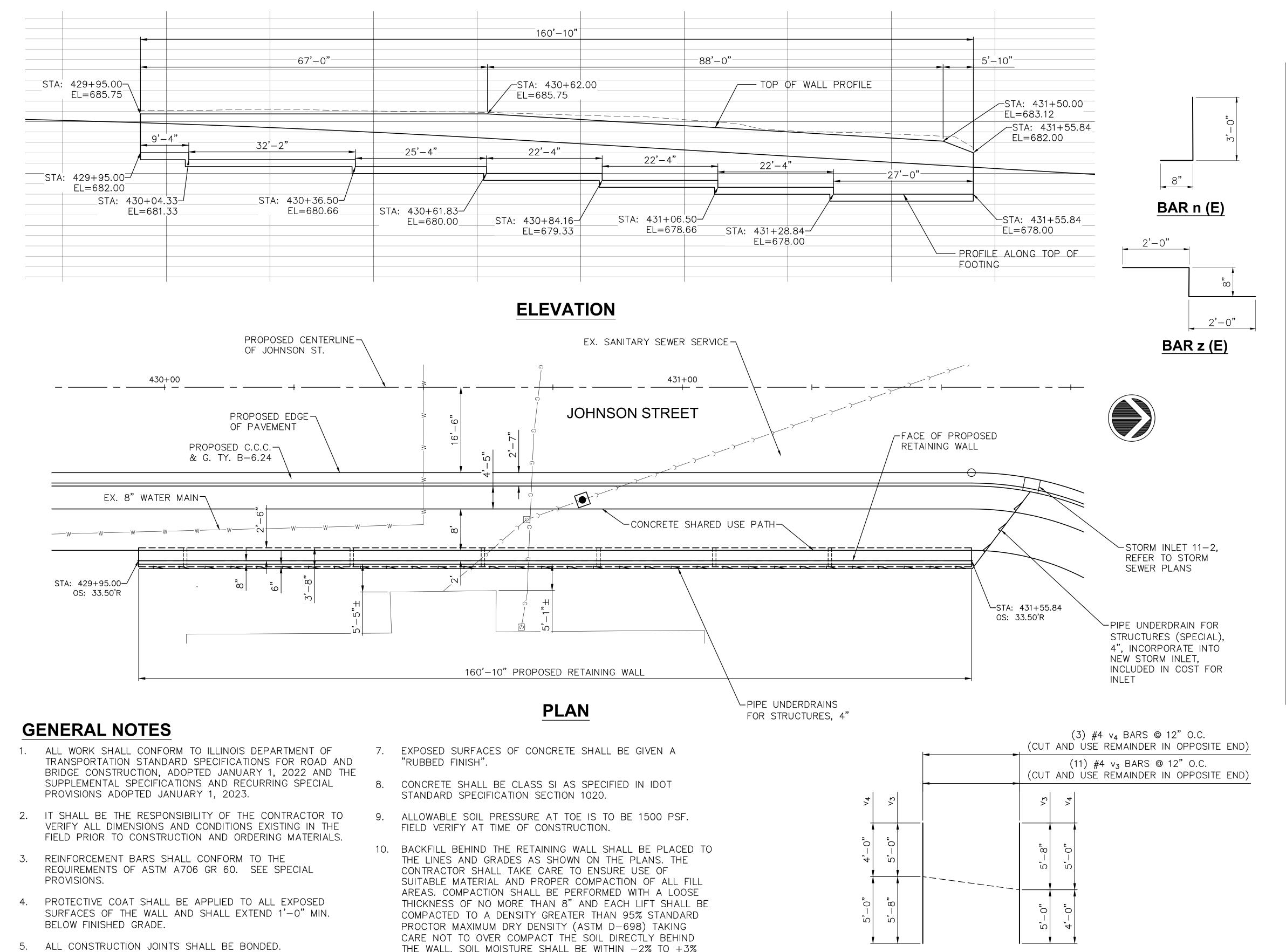
STATE OF ILLINOIS

SIDEWALK STEP DETAILS	F.A. RTE
JOHNSON STREET RECONSTRUCTION	692
MACOMB, ILLINOIS	J
SHEET NO. 20 OF 107 SHEETS	

TOTAL SHEE SHEETS NO. 19-00155-00-PV McDONOUGH 107 20 CONTRACT NO. 89809 JOHNSON ST & GRANT ST ILLINOIS PROJECT NO. 11SC(152)

SCALE:

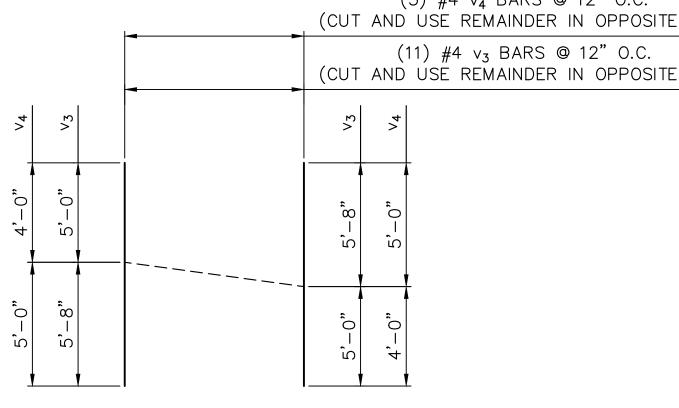
DEPARTMENT OF TRANSPORTATION



BILL OF MATERIAL

Bar	No.	Size	Length	Shape
h (E)	12	#4	11'-4"	
h ₁ (E)	12	#4	18'-2"	
h ₂ (E)	6	#4	27'-2"	
h ₃ (Е)	7	#4	12'-8"	
h ₄ (E)	14	#4	24'-4"	
h ₅ (E)	7	#4	26'-5"	
n (E)	161	#4	3'-8"	
v (E)	9	#4	3'-5"	
v ₁ (E)	32	#4	4'-1"	
v ₂ (E)	25	#4	4'-9"	
v ₃ (E)	44	#4	10'-2"	
v ₄ (E)	3	#4	8'-6"	
t (E)	161	#4	3'-8"	
w (E)	5	#4	8'-11"	
w ₁ (E)	10	#4	17'-4"	
w ₂ (E)	5	#4	25'-7"	
w ₃ (E)	15	#4	22'-7"	
w ₄ (E)	5	#4	27'-0"	
z (E)	30	#4	4'-8"	
CONCRETE ST	RUCTURES		CU. YD.	35.1
REINFORCEMEN (EPOXY COATI		POUND	2,690	
RUBBED FINIS	Н	SQ. FT.	430	
POROUS GRAN	NULAR BACK	FILL	CU. YD.	59
PIPE UNDERDE	RAIN FOR ST	TRUCTURES	FOOT	160
PIPE DRAINS,	4"		FOOT	20

- ALL EXPOSED EDGES SHALL HAVE A 3/4" X 45° CHAMFER, EXCEPT AS SHOWN OTHERWISE. CHAMFERS ON VERTICAL EDGES SHALL BE CONTINUED A MINIMUM OF ONE FOOT BELOW FINISHED GROUND LEVEL.
- THE WALL. SOIL MOISTURE SHALL BE WITHIN -2% TO +3%OF OPTIMUM.



BAR CUTTING DETAIL

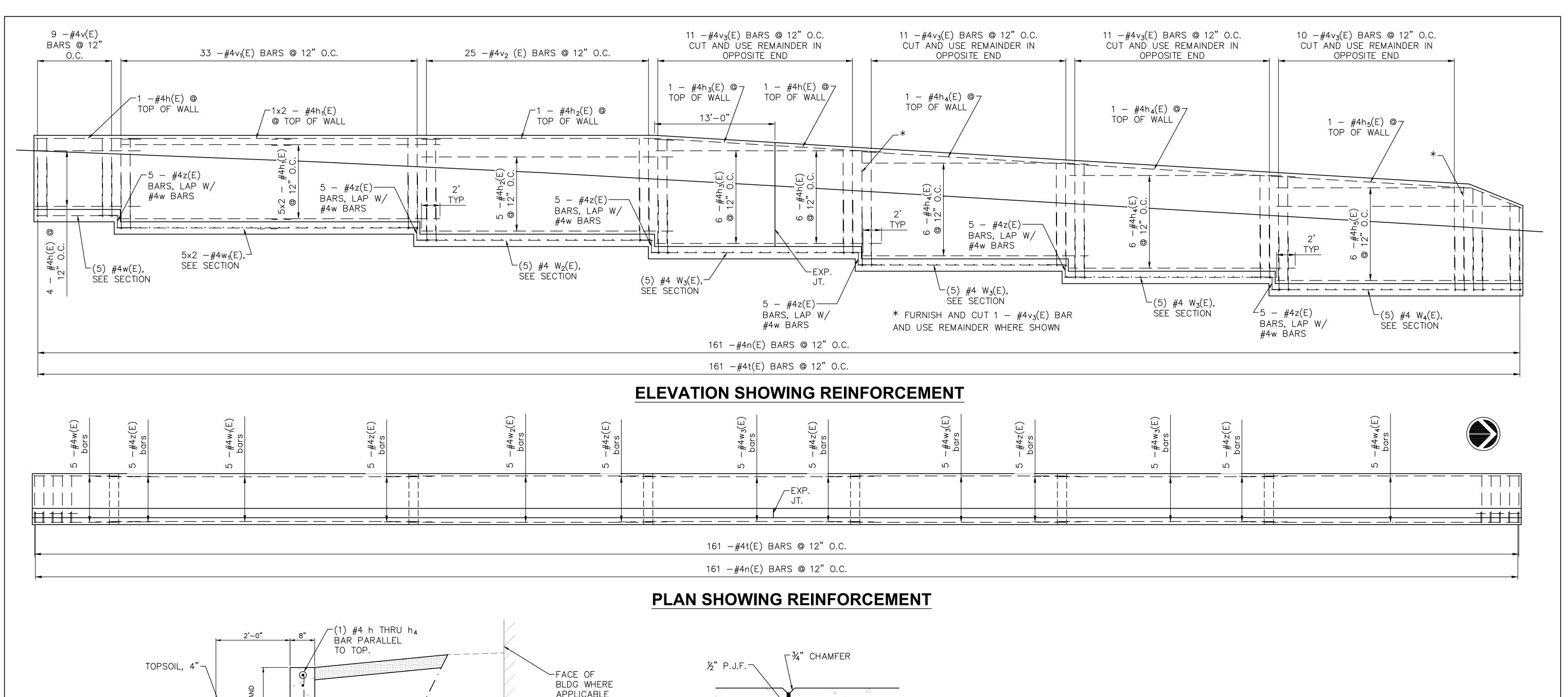
♦IM	EG
714 E. JACKSON STREET MACOMB, IL 61455	PH: 309.833.4594 www.imegcorp.com
Illinois Design Firm Registratio	n #184.007637-0014

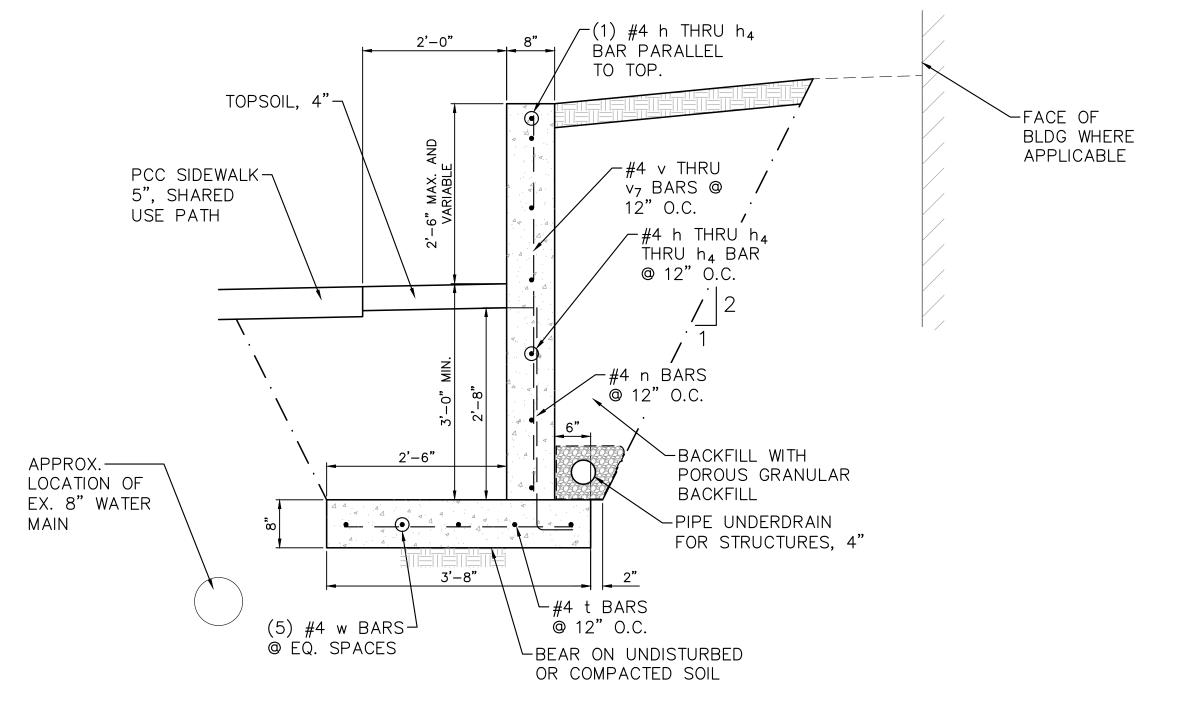
USER NAME = TAB	DESIGNED — LRR/MJC	REVISED — -
	DRAWN — TAB	REVISED - ·
PLOT SCALE =	CHECKED — MJR/TAB	REVISED — ·
PLOT DATE = 01/11/2023	DATE - 01/11/2023	REVISED — -

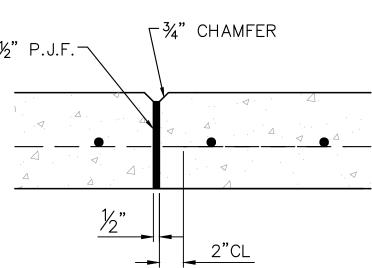
STATE OF ILLINOIS	R
DEPARTMENT OF TRANSPORTATION	
	SCALE:

ETAINING WALL PLAN AND ELEVATION					
JOHNSON STREET RECONSTRUCTION	6926				
MACOMB, ILLINOIS	JOH	NSON			
SHEET NO. 21 OF 107 SHEETS					

F.A.U. RTE.	SECTION			COUNTY	TOTAL SHEETS	SHEET NO.
6926	19-00155-00-PV			McDONOUGH	107	21
JOHNSON ST & GRANT ST				CONTRACT NO	D. 89809	
ILLINOIS PROJE				CT NO. 11SC(152)	







EXPANSION JOINT DETAIL

TYPICAL WALL SECTION



USER NAME = TAB	DESIGNED —	LRR/MJC	REVISED — -
	DRAWN —	TAB	REVISED — -
PLOT SCALE =	CHECKED —	MJR/TAB	REVISED — -
PLOT DATE = $01/11/2023$	DATE —	01/11/2023	REVISED — ·

STATE OF ILLINOIS
DEPARTMENT OF TRANSPORTATION

		TR	EET		DETAILS NSTRUCTION
SHEET NO.	22	OF	107	SHEETS	

SCALE:

F.A.U. RTE.	SECTION	COUNTY TOTAL SHEETS	SHEET NO.
6926	19-00155-00-PV	McDONOUGH 107	22
JOH	NSON ST & GRANT ST	CONTRACT NO. 89809	
	ILLINOIS PI	ROJECT NO. 11SC(152)	

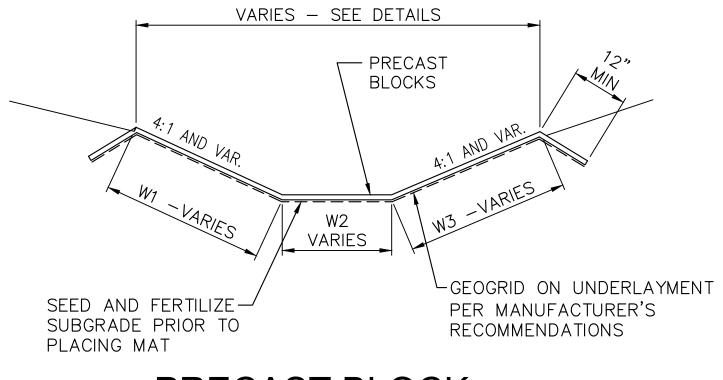
3'-0" 2'-0" 3'-0" LAP FABRIC UP EACH~ SIDE, NOT MEASURED FOR PAYMENT -SLOPE AT 1:3 OR 1:4, REFER TO CROSS SECTIONS FILTER FABRIC PER-STONE RIPRAP, SECTION 282

RIPRAP NOTES:

- 1. STONE RIPRAP SHALL BE CONSTRUCTED IN ACCORDANCE WITH SECTION 281 AND FILTER FABRIC IN ACCORDANCE WITH SECTION 281 OF THE STANDARD ROADWAY SPECS.
- 2. THE LIMITS OF RIPRAP SHOWN ON PLAN MAY BE VARIED IN THE FIELD WITH THE APPROVAL OF THE ENGINEER TO FIT

NEW AND EXISTING CONDITIONS.

AGGREGATE DITCH DETAIL

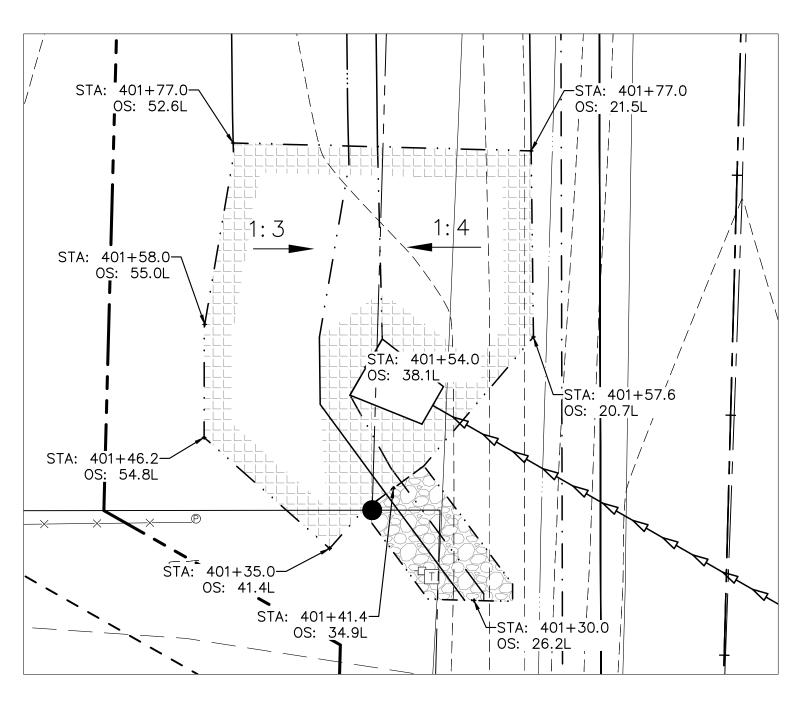


NOTES:

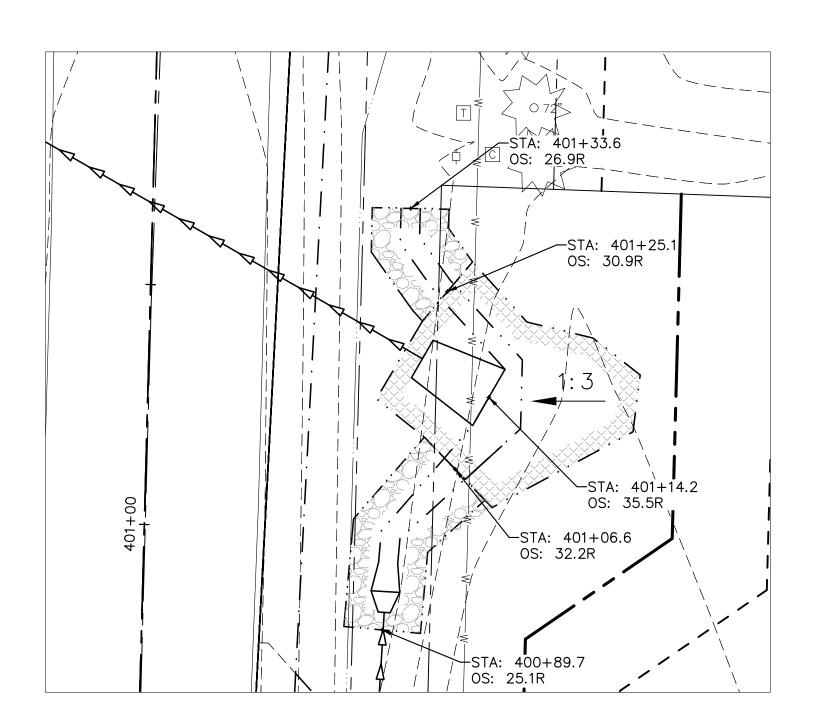
CLASS A3, 12"

PRECAST CONCRETE BLOCK REVETMENT MAT SHALL BE CONSTRUCTED IN ACCORDANCE WITH SECTION 251 OF THE STANDARD SPECIFICATIONS FOR ROAD AND BRIDGE CONSTRUCTION IN ILLINOIS.

2. CONTRACTOR SHALL CONSTRUCT RECESSED EDGES AND ANCHOR TRENCHES IN ACCORDANCE WITH THE MANUFACTURER'S REQUIREMENTS AND DETAILS. RECESSED EDGES AND ANCHOR WALLS WILL NOT BE MEASURED FOR PAYMENT BUT SHALL BE INCLUDED IN THE SQUARE YARD PRICE FOR THE EXPOSED MAT.

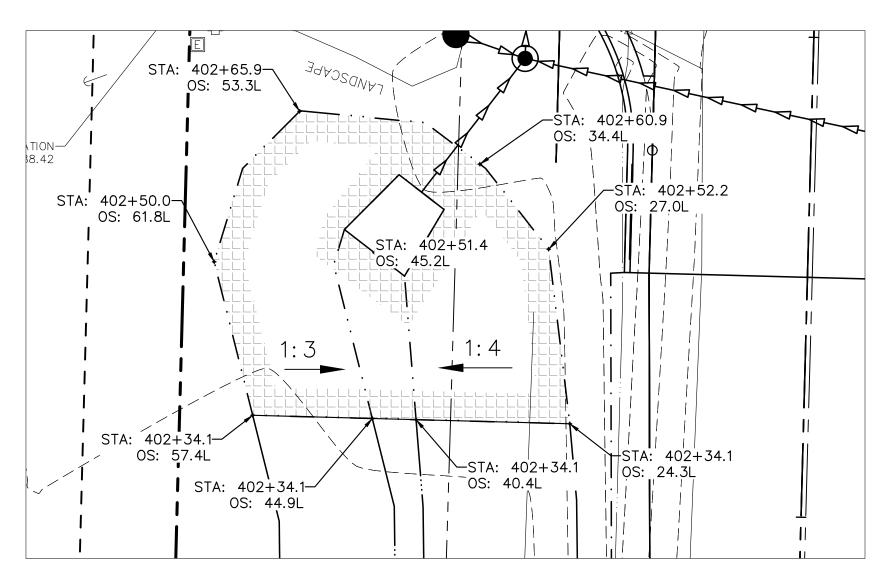


LT. STA. 401+54

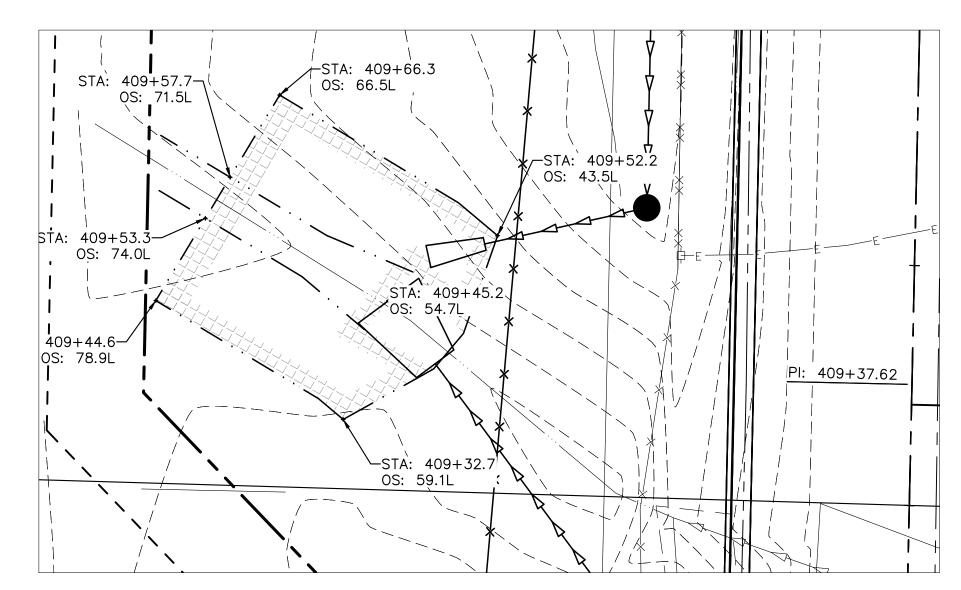


RT. STA. 401+06.6

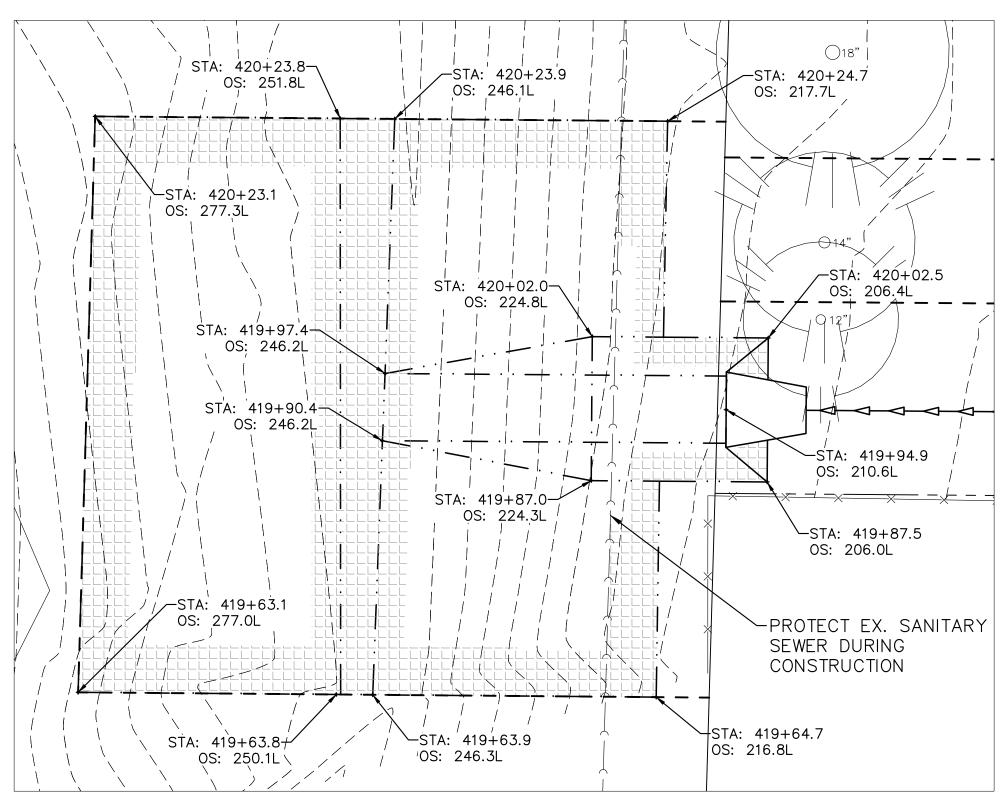
PRECAST BLOCK REVETMENT MAT DETAIL



LT. STA. 402+51.4



LT. STA. 409+45.2



LT. STA. 419+94.9

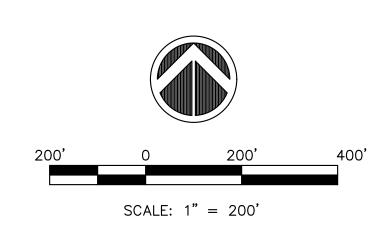


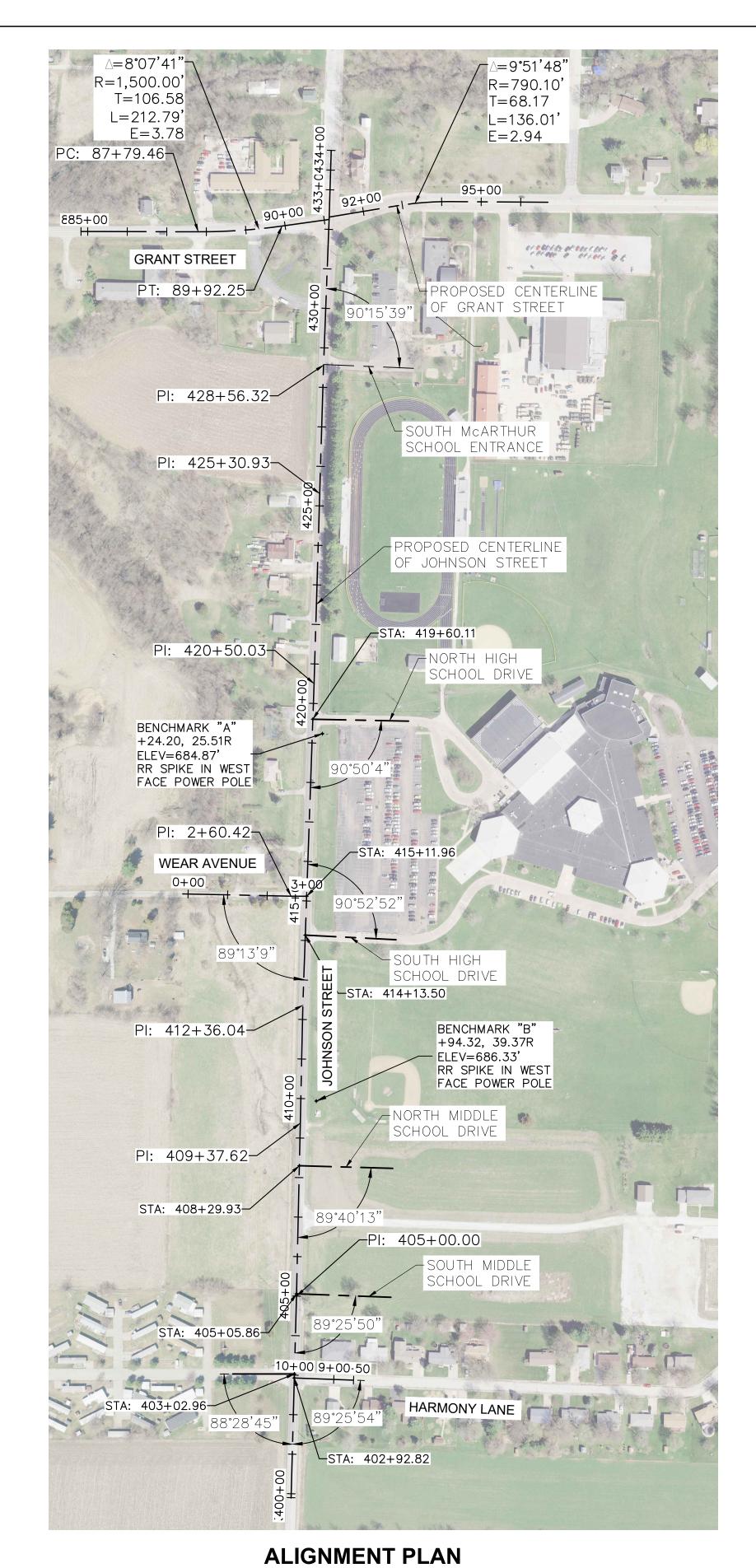
USER NAME = TAB	DESIGNED — LRR/MJC	REVISED — ·
	DRAWN — TAB	REVISED — -
PLOT SCALE =	CHECKED — MJR/TAB	REVISED — -
PLOT DATE = $01/11/2023$	DATE - 01/11/2023	REVISED — -
	·	

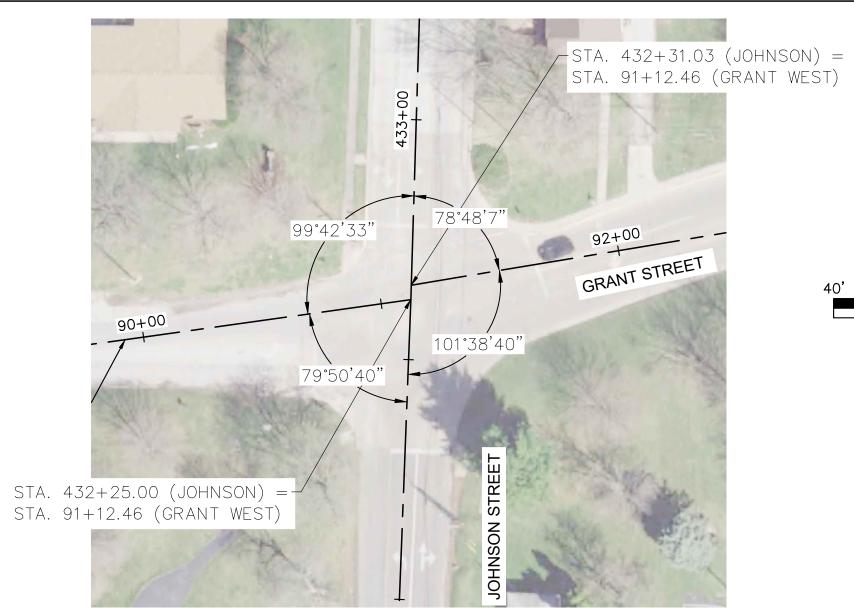
STATE OF ILLINOIS DEPARTMENT OF TRANSPORTATION

J			REET	DET RECOI	AILS NSTRUCTION
	SHEET NO.	23 OF	107	SHEETS	

F.A.U. RTE.	SEC	TION		COUNTY	TOTAL SHEETS	SHEET NO.
6926	19-00155-00-PV			McDONOUGH	107	23
JOHNSON ST & GRANT ST				CONTRACT NO	D. 89809	
ILLINOIS PROJE			CT NO. 11SC(152))		







JOHNSON - GRANT INTERSECTION ENLARGEMENT

Alignment Name: 19000882-GRANT ST-WEST							
	Station Range: S	tart: 84+82.75, End	d: 91+12.46				
PI Station	Northing	Easting	Distance	Direction			
84+82.75	1,377,377.0348'	2,154,269.4050'					
			403.28'	S 89°50'49.72" E			
88+86.03	1,377,375.9589'	2,154,672.6847'					
			226.78'	N 82°01'29.10" E			
91+12.46	1,377,407.4242'	2,154,897.2756'					

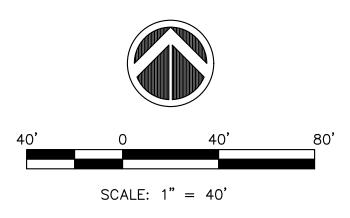
Alignment Name: 19000882-GRANT-ST-EAST							
	Station Range: Start: 91+12.46, End: 96+68.71						
PI Station	Northing	Easting	Distance	Direction			
91+12.46	1,377,413.4530'	2,154,897.4584'					
			241.46'	N 80°32'09.70" E			
93+53.92	1,377,453.1561'	2,155,135.6341'					
			315.13'	S 89°36'02.51" E			
96+68.71	1,377,450.9599'	2,155,450.7524'					


Alignment Name: 19000882-JOHNSON NORTH							
Station Range: Start: 432+25.00, End: 434+00.00							
PI Station	Northing	Easting	Distance	Direction			
432+25.00	1,377,407.4242'	2,154,897.2756'					
			175.00'	N 1°44'02.49" E			
434+00.00	1,377,582.3394'	2,154,902.5710'					

Alimon Alimon IOUNGON COUTU								
Alignment Name: JOHNSON SOUTH								
	Station Range: Sta	art: 399+89.09, End	1: 432+25.00					
PI Station	Northing	Easting	Distance	Direction				
399+89.09	1,374,172.9920'	2,154,801.1235'						
			510.91'	N 1°31'37.22" E				
405+00.00	1,374,683.7206'	2,154,814.7383'						
			437.62'	N 1°15'54.54" E				
409+37.62	1,375,121.2300'	2,154,824.4005'						
			298.43'	N 1°14'09.05" E				
412+36.04	1,375,419.5890'	2,154,830.8370'						
			813.99'	N 2°00'04.84" E				
420+50.03	1,376,233.0796'	2,154,859.2638'						
			480.90'	N 1°41'34.71" E				
425+30.93	1,376,713.7715'	2,154,873.4715'						
			325.38'	N 1°43'19.09" E				
428+56.32	1,377,039.0094'	2,154,883.2491'						
			368.68'	N 2°10'49.25" E				
432+25.00	1,377,407.4242'	2,154,897.2756'						

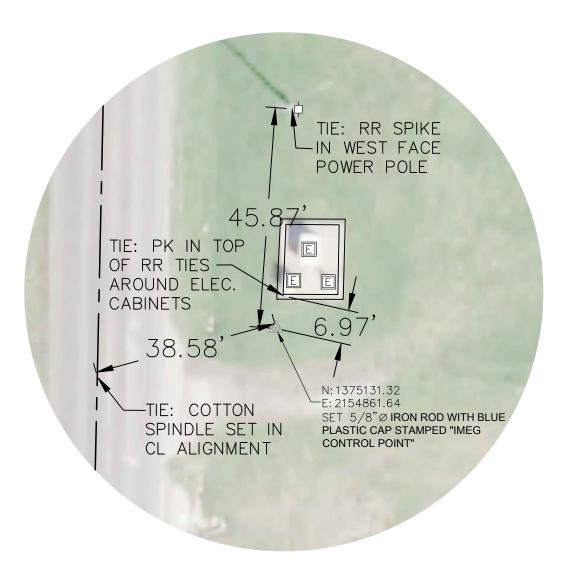
Alignment Name: WEAR AVENUE							
Station Range: Start: -0+13.68, End: 3+00.00							
Northing	Easting	Distance	Direction				
1,375,701.3300'	2,154,526.8570'						
		274.10'	S 88°46'46.04" E				
1,375,695.4914'	2,154,800.8961'						
		39.58'	S 89°46'54.45" E				
1,375,695.3407'	2,154,840.4729'						
Alignment Name: HARMONLY LANE							
Station Range: Start: 8+50.00, End: 10+00.00							
Northing	Easting	Distance	Direction				
1,374,471.1328'	2,154,959.1171'						
		150.00'	N 87°54'16.45" W				
	Station Range: S Northing 1,375,701.3300' 1,375,695.4914' 1,375,695.3407' Alignment Na Station Range: S Northing	Northing Easting 1,375,701.3300' 2,154,526.8570' 1,375,695.4914' 2,154,800.8961' 1,375,695.3407' 2,154,840.4729' Alignment Name: HARMON Station Range: Start: 8+50.00, End: Northing Easting	Northing Easting Distance 1,375,701.3300' 2,154,526.8570' 274.10' 1,375,695.4914' 2,154,800.8961' 39.58' 1,375,695.3407' 2,154,840.4729' Alignment Name: HARMONLY LAN Station Range: Start: 8+50.00, End: 10+00.00 Northing Easting Distance 1,374,471.1328' 2,154,959.1171' Distance				

1,374,476.6174' 2,154,809.2174'





CONTROL POINT #1 (NOT TO SCALE) STA: 429+86.38, 30.59L



CONTROL POINT #2 (NOT TO SCALE) STA: 409+48.51, 37.01R



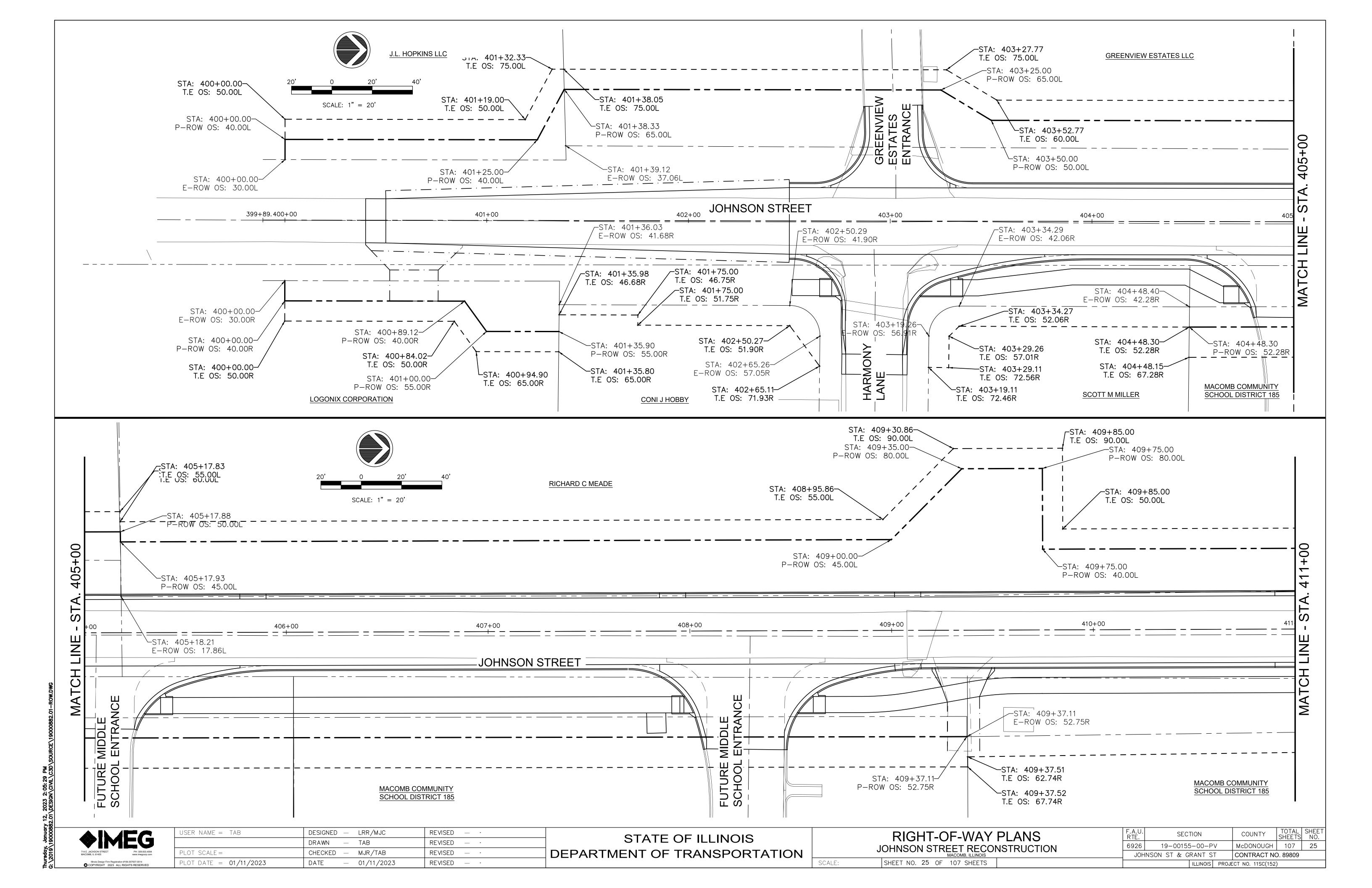
	USER NAME = TAB	DESIGNED — LRR/MJC	REVISED — ·
MEG		DRAWN — TAB	REVISED — ·
REET PH: 309.833.4594 www.imegcorp.com	PLOT SCALE =	CHECKED — MJR/TAB	REVISED — ·
n Firm Registration #184.007637-0014 T 2023 ALL RIGHTS RESERVED	PLOT DATE = $01/11/2023$	DATE - 01/11/2023	REVISED — -
·			

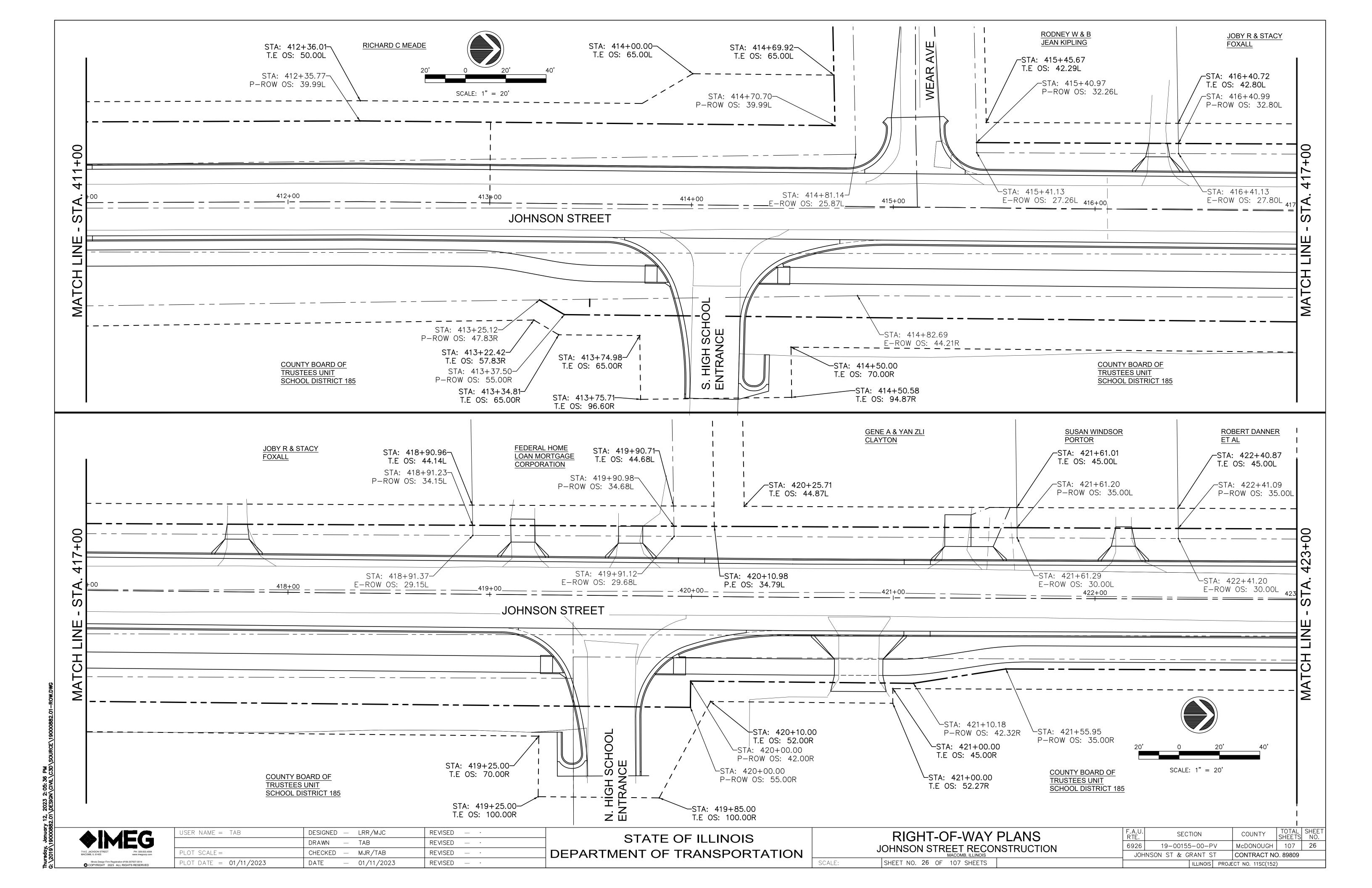
STATE OF ILLINOIS DEPARTMENT OF TRANSPORTATION

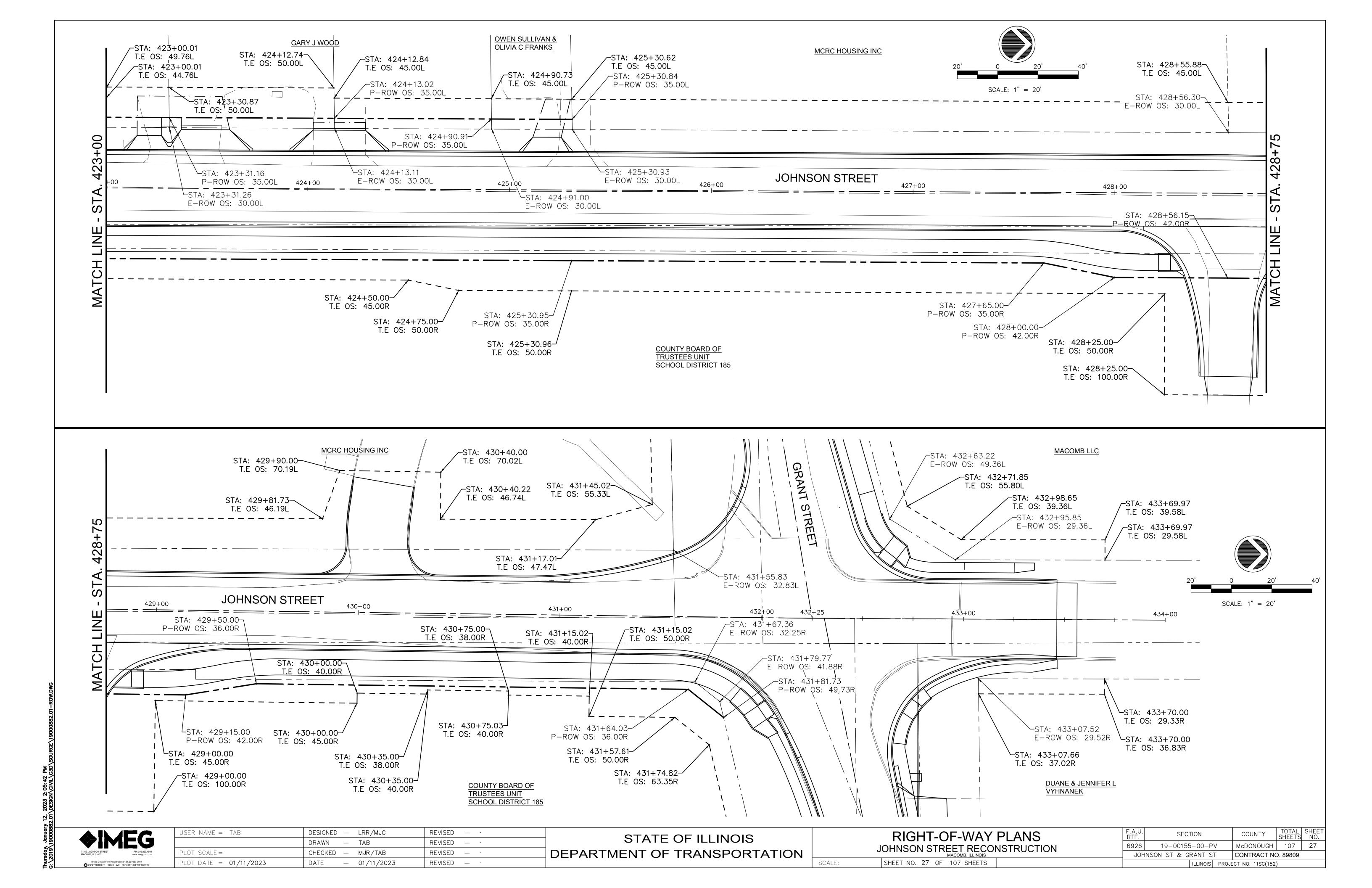
HORIZONTAL & VERTICAL CONTROL				
JOHNSON STREET RECONSTRUCTION MACOMB, ILLINOIS				

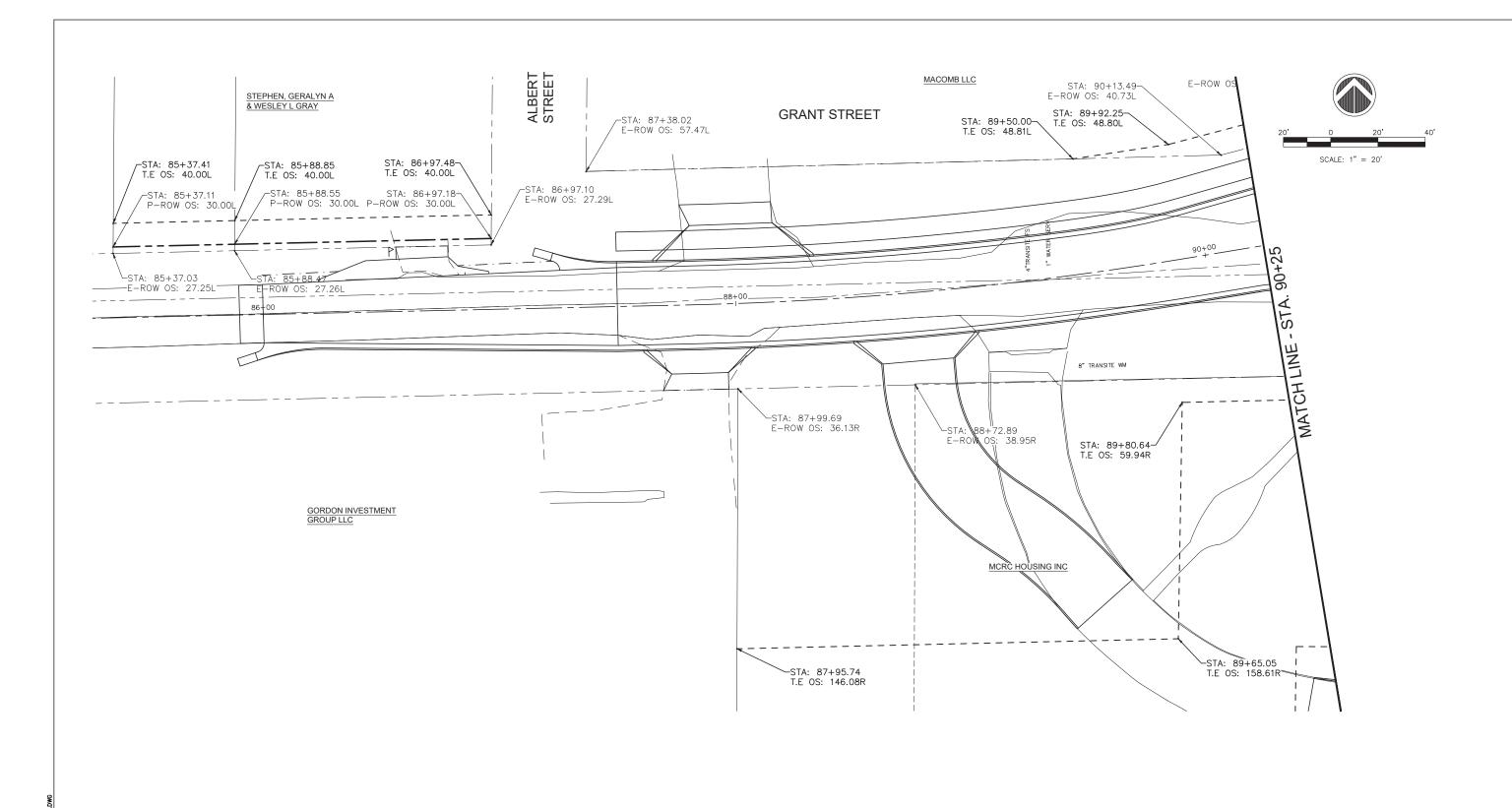
TOTAL SHEE SHEETS NO. SECTION 19-00155-00-PV McDONOUGH 107 24 JOHNSON ST & GRANT ST CONTRACT NO. 89809 ILLINOIS PROJECT NO. 11SC(152)

SHEET NO. 24 OF 107 SHEETS









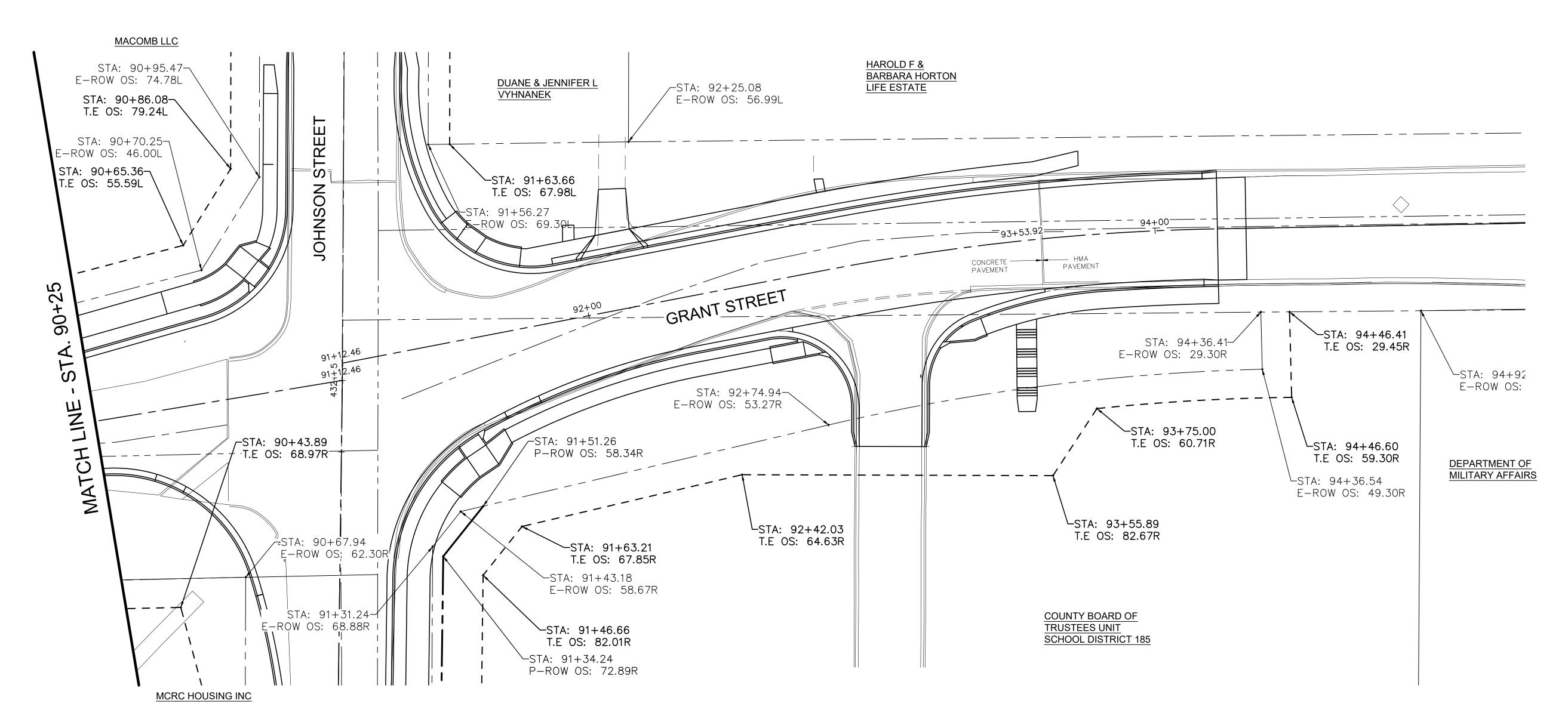
THE JACKSON STREET
THE JACKSON S

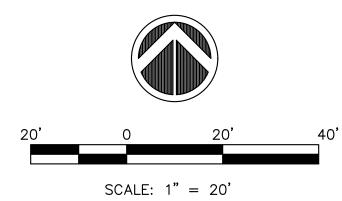
USER NAME = TAB	DESIGNED - LRR/MJC	REVISED - ·	OTATE OF HILINOIS
	DRAWN — TAB	REVISED - ·	STATE OF ILLINOIS
PLOT SCALE =	CHECKED — MJR/TAB	REVISED - ·	DEPARTMENT OF TRANSPORTATION
PLOT DATE = 01/11/2023	DATE - 01/11/2023	REVISED - ·	

	RIG	TH	- -C	F-	WAY	PLANS
J	OHNSC	ON S	TR		RECO	NSTRUCTION
	SHEET NO	28	OF	107	SHEETS	

SCALE:

6926	F.A.U. RTE.	SECTION	COUNTY	TOTAL SHEETS	SHEET NO.
JOHNSON ST & GRANT ST CONTRACT NO. 89809	6926	19-00155-00-PV	McDONOUGH	107	28
	JOH	INSON ST & GRANT ST	CONTRACT NO	D. 89809	
ILLINOIS PROJECT NO. 11SC(152)		ILLINOIS PROJ	ECT NO. 11SC(152))	





	EG
714 E. JACKSON STREET MACOMB, IL 61455	PH: 309.833.4594 www.imegcorp.com
Illinois Design Firm Registration	on #184.007637-0014

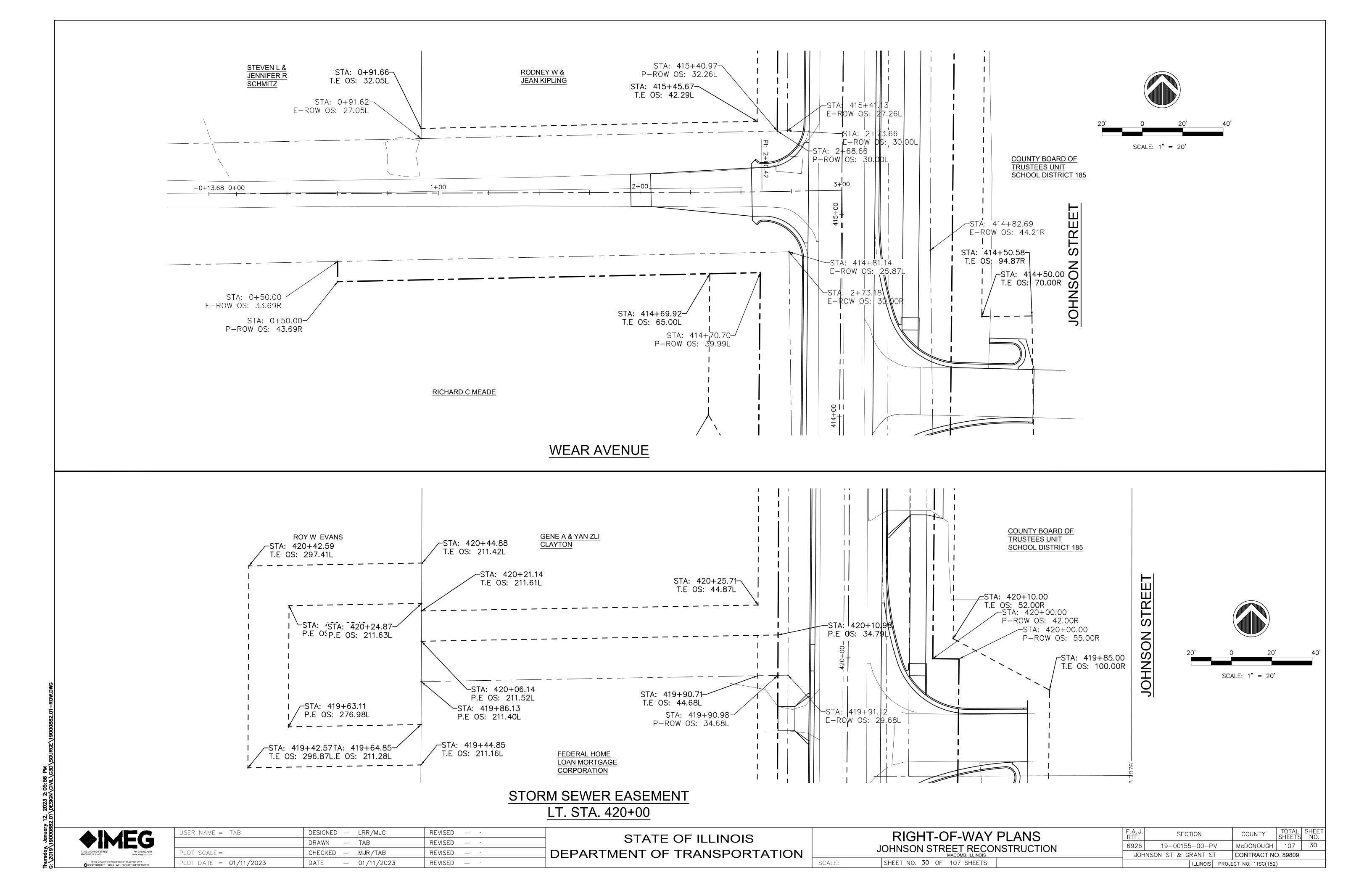
USER NAME = TAB	DESIGNED — LRR/MJC	REVISED — -
	DRAWN — TAB	REVISED — ·
PLOT SCALE =	CHECKED — MJR/TAB	REVISED — ·
PLOT DATE = $01/11/2023$	DATE - 01/11/2023	REVISED — -

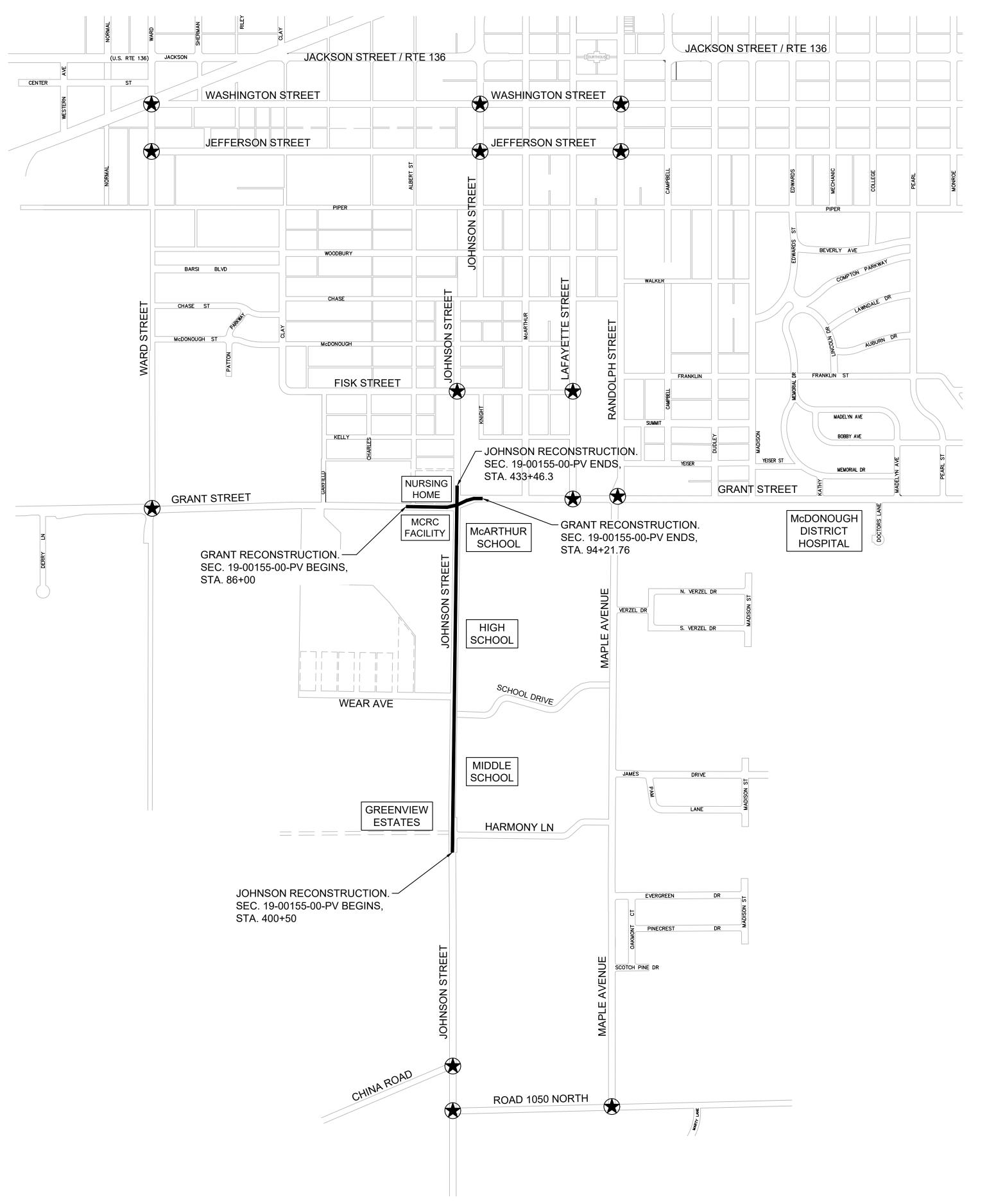
STATE OF ILLINOIS
DEPARTMENT OF TRANSPORTATION

J			TR	EET		PLANS NSTRUCTION
	SHEET NO.	29	OF	107	SHEETS	

F.A.U. RTE.	SECTION	COUNTY	TOTAL SHEETS	SHEET NO.
6926	19-00155-00-PV	McDONOUGH	107	29
JOH	NSON ST & GRANT ST	CONTRACT NO	D. 89809	
	ILLINOIS PROJ	ECT NO. 11SC(152))	

F.A.U. RTE.	SEC	COUNTY	TOTAL SHEETS	SHEET NO.		
6926	19-0015	McDONOUGH	107	29		
JOHNSON ST & GRANT ST			CONTRACT NO	D. 89809		
ILLINOIS PROJE				CT NO. 11SC(152)	







STREET MAP NOT TO SCALE

INTERSECTIONS CALLED OUT FOR SIGNAGE ON THE FOLLOWING STAGING PLAN SHEETS

STAGING:

- 1. 400+50 to 407+00
- 2. 407+00 to 414+75
- 3. 414+75 to 423+75
- 4. 423+75 to 431+52.70
- 5. 431+52.70 to the North End Johnson -AND- Grant East of Johnson
- 6. Grant West of Johnson

DETOUR SIGNAGE:

- 1. ERECT SIGNAGE AS LAID OUT IN THE FOLLOWING PLAN SHEETS.
- 2. WHEN COMPLETING ONE STAGE AND PREPARING TO MOVE THE CLOSED SECTION OF JOHNSON STREET (OR GRANT STREET) TO THE NEXT STAGE CONTRACTOR SHALL NOTIFY THE CITY OF MACOMB A MINIMUM OF 48 HOURS IN ADVANCE SO THAT PUBLIC INFORMATION NOTICES CAN BE ISSUED.
- 3. NOT ALL SIGNAGE REQUIRED IS SHOWN ON THESE PLANS.

TRAFFIC CONTROL AND PROTECTION:

- 1. REFER TO IDOT TRAFFIC CONTROL STANDARDS: 701001-02, 701301-04, 701501-06, 701901-08, BLR 21-9, BLR
- 2. ERECT SIGNAGE AS PER THE MUTCD INCLUDING, BUT NOT LIMITED TO "ROAD WORK AHEAD", "ROAD CLOSED AHEAD", "ROAD CLOSED 500 FT", ETC.
- 3. NOT ALL SIGNAGE REQUIRED IS SHOWN ON THESE PLANS. IT IS THE RESPONSIBILITY OF THE CONTRACTOR TO ENSURE THAT SIGNAGE IS PROPERLY INSTALLED.

USER NAME = TAB	DESIGNED — LRR/MJC	REVISED — -
	DRAWN — TAB	REVISED — -
PLOT SCALE =	CHECKED — MJR/TAB	REVISED — -
PLOT DATE = $01/11/2023$	DATE - 01/11/2023	REVISED — -

STATE OF ILLINOIS DEPARTMENT OF TRANSPORTATION STAGING PLAN - STREET MAP JOHNSON STREET RECONSTRUCTION

19-00155-00-PV JOHNSON ST & GRANT ST

McDONOUGH 107 31 CONTRACT NO. 89809

SHEET NO. 31 OF 107 SHEETS

STORM SEWER - STAGE 1

CONSTRUCTION

- 1. CONSTRUCT ALL MAINLINE STORM SEWER WITH THE EXCEPTION OF THE STORM SEWER IN THE GRANT / JOHNSON INTERSECTION. GRANT / JOHNSON STORM SEWER SHALL BE CONSTRUCTED DURING THE SAME STAGE AS THE INTERSECTION PAVEMENT IS CONSTRUCTED.
- 2. COORDINATE UTILITY ADJUSTMENTS (BY OTHERS)

TRAFFIC

- 1. CONSTRUCT UNDERGROUND UTILITIES WHILE KEEPING THE ROAD OPEN AS MUCH AS POSSIBLE. COMPLETE ROAD CLOSURES WILL NOT BE ALLOWED AT THIS TIME. A MINIMUM OF 1-LANE, 2-WAY TRAFFIC SHALL BE MAINTAINED DURING WORKING HOURS. FLAGGERS SHALL BE USED AS NEEDED DURING CONSTRUCTION OPERATIONS. OUTSIDE OF WORKING HOURS, 2-LANE, 2-WAY TRAFFIC SHALL BE MAINTAINED.
- 2. MINIMIZE CLOSURE OF DRIVEWAYS. DRIVEWAYS SHALL BE CLOSED ONLY DURING CONSTRUCTION OF STORM SEWER THROUGH ADJACENT PAVEMENT. NO DRIVEWAYS SHALL REMAIN CLOSED AFTER WORKING HOURS.
- 3. THE ENTRANCE TO GREENVIEW ESTATES SHALL MAINTAIN 1-LANE OF TRAFFIC AT ALL TIMES. THE ENTRANCE OFF OF JOHNSON STREET IS THE ONLY ACCESS TO THIS AREA.
- 4. WEAR AVENUE SHALL MAINTAIN 1-LANE OF TRAFFIC AT ALL TIMES. THE INTERSECTION OF WEAR AVE. / JOHNSON ST. IS THE ONLY ACCESS TO THIS AREA.

ROADWAY - STAGE 1 STATION 400+50 to 407+00

CONSTRUCTION

- CONSTRUCT TEMPORARY GRAVEL ACCESS TO GREENVIEW ESTATES.
- 2. REMOVE EXISTING PAVEMENT AND OTHER ITEMS INDICATED FROM STA. 400+50 TO 403+50 WHILE LEAVING EXISTING PAVEMENT FROM STA. 403+50 TO 407+00 IN PLACE FOR ACCESS TO GREENVIEW ESTATES.
- 3. CONSTRUCT CROSS ROAD AND LATERAL STORM SEWERS.
- 4. PERFORM EARTHWORK.
- 5. CONSTRUCT CURB & GUTTER AND PAVEMENT FROM STA. 400+50 TO 403+50 WHILE MAINTAINING ACCESS TO GREENVIEW ESTATES VIA TEMPORARY GRAVEL ACCESS TO THE NORTH.
- 6. CONSTRUCT ENTRANCE TO GREENVIEW ESTATES AND HARMONY LANE.
- 7. WHEN PAVEMENT HAS CURED AND TRAFFIC CAN ACCESS THE JOHNSON / HARMONY / GREENVIEW INTERSECTION REMOVAL OF THE PAVEMENT FROM 403+50 TO 407+00 MAY COMMENCE, INCLUDING REMOVAL OF THE TEMPORARY GRAVEL ACCESS TO GREENVIEW ESTATES.
- 8. CONSTRUCT CURB & GUTTER AND PAVEMENT FROM STA. 403+50 TO 407+00.
- 9. CONSTRUCT THE MIDDLE SCHOOL SOUTH ENTRANCE.
- 10. SHARED USE PATH AND OTHER ITEMS MAY BE CONSTRUCTED NOW OR IN LATER STAGES.
- 11. OPEN JOHNSON STREET TO ALL TRAFFIC SOUTH OF STA. 405+50 (NORTH SIDE OF MIDDLE SCHOOL SOUTH ENTRANCE).

ROADWAY - STAGE 1 STATION 400+50 to 407+00

TRAFFIC

- 1. 2-WAY, 2-LANE TRAFFIC SHALL BE MAINTAINED OUTSIDE OF THIS STAGING AREA AT ALL TIMES.
- 2. ERECT DETOUR SIGNAGE AT JOHNSON / CHINA ROAD, JOHNSON / ROAD 1050 NORTH, MAPLE AVE. / ROAD 1050 NORTH, MAPLE AVE. / GRANT, AND GRANT / JOHNSON. MOST OF THIS SIGNAGE WILL REMAIN IN PLACE FOR THE DURATION OF CONSTRUCTION.
- 3. CONSTRUCT TEMPORARY GRAVEL ACCESS TO GREENVIEW ESTATES
- 4. GREENVIEW ESTATES WILL BE ACCESSED FROM THE TEMPORARY GRAVEL ACCESS UNTIL THE PAVEMENT IN THE JOHNSON / HARMONY / GREENVIEW INTERSECTION HAS CURED SUFFICIENTLY TO DRIVE ON AT WHICH TIME GREENVIEW ESTATES WILL BE ACCESSED DIRECTLY FROM JOHNSON STREET.
- 5. ALL HOUSES ON HARMONY LANE WILL BE ACCESSED FROM MAPLE AVENUE DURING THIS STAGE.
- McARTHUR SCHOOL WILL BE ACCESSED FROM JOHNSON STREET TO THE NORTH.
- THE HIGH SCHOOL WILL BE ACCESSED FROM JOHNSON STREET TO THE NORTH (BOTH ENTRANCES OPEN) AND FROM MAPLE AVENUE.
- 8. THE MIDDLE SCHOOL WILL BE ACCESSED FROM JOHNSON STREET TO THE NORTH (SOUTH ENTRANCE CLOSED).
- 9. CONSTRUCT IMPROVEMENTS FROM SOUTH OF HARMONY LANE AT STA. 400+50 TO STA. 407+00 WHILE CLOSING THIS PORTION OF JOHNSON STREET TO ALL TRAFFIC.

DETOUR SIGNAGE - STAGE 1

CHINA ROAD / JOHNSON STREET (EAST BOUND)

 "JOHNSON STREET CLOSED TO THROUGH TRAFFIC"
 "GRANT STREET, HOSPITAL, HIGH SCHOOL, MIDDLE SCHOOL, McARTHUR SCHOOL" (RIGHT TURN ARROW)

ROAD 1050 NORTH / JOHNSON STREET (NORTH BOUND) 1. "JOHNSON STREET CLOSED TO THROUGH TRAFFIC"

 "GRANT STREET, HOSPITAL, HIGH SCHOOL, MIDDLE SCHOOL, McARTHUR SCHOOL" (RIGHT TURN ARROW)

ROAD 1050 NORTH / JOHNSON STREET (SOUTH BOUND) 1. "GRANT STREET, HOSPITAL, HIGH SCHOOL, MIDDLE

SCHOOL, McARTHUR SCHOOL" (LEFT TURN ARROW)

ROAD 1050 NORTH / MAPLE AVENUE (EAST BOUND)

"GRANT STREET, HOSPITAL, HIGH SCHOOL, MIDDLE SCHOOL, McARTHUR SCHOOL" (LEFT TURN ARROW)

ROAD 1050 NORTH / MAPLE AVENUE (WEST BOUND) 1. "JOHNSON STREET CLOSED TO THROUGH TRAFFIC FROM GRANT STREET TO CHINA ROAD"

2. "GRANT STREET, HOSPITAL, HIGH SCHOOL, MIDDLE SCHOOL, McARTHUR SCHOOL" (RIGHT TURN ARROW)

MAPLE AVENUE / GRANT STREET (NORTH BOUND)

- "MIDDLE SCHOOL, McARTHUR SCHOOL" (LEFT TURN ARROW)
- 2. "HOSPITAL" (RIGHT TURN ARROW)

RANDOLPH STREET / GRANT STREET (SOUTH BOUND)

- 1. "JOHNSON STREET CLOSED TO THROUGH TRAFFIC FROM GRANT STREET TO CHINA ROAD"
- "SOUTH JOHNSON STREET, CHINA ROAD STRAIGHT AHEAD"
 "MIDDLE SCHOOL, HIGH SCHOOL, McARTHUR SCHOOL" (RIGHT TURN ARROW)

RANDOLPH STREET / GRANT STREET (EAST BOUND) 1. "SOUTH JOHNSON STREET" (RIGHT TURN ARROW)

AND OLD LATEST / ODANIT OTDSST (MISOT DOLIND)

RANDOLPH STREET / GRANT STREET (WEST BOUND) 1. "JOHNSON STREET CLOSED TO THROUGH TRAFFIC FROM GRANT STREET TO CHINA ROAD"

- 2. "SOUTH JOHNSON STREET, CHINA ROAD" (LEFT TURN
- 3. "McARTHUR SCHOOL, HIGH SCHOOL, MIDDLE SCHOOL STRAIGHT AHEAD"

JOHNSON STREET / GRANT STREET (SOUTH BOUND)

- 1. "JOHNSON STREET CLOSED TO THROUGH TRAFFIC"
- 2. "HIGH SCHOOL, MIDDLE SCHOOL STRAIGHT AHEAD"
- "SOUTH JOHNSON STREET, CHINA ROAD" (LEFT TURN ARROW)

JOHNSON STREET / GRANT STREET (EAST BOUND)

- 1. "JOHNSON STREET CLOSED TO THROUGH TRAFFIC FROM GRANT STREET TO CHINA ROAD"
- 2. "HIGH SCHOOL, MIDDLE SCHOOL" (RIGHT TURN ARROW)
- 3. "SOUTH JOHNSON STREET, CHINA ROAD STRAIGHT AHEAD"

JOHNSON STREET / GRANT STREET (WEST BOUND)

- 1. "JOHNSON STREET CLOSED TO THROUGH TRAFFIC FROM GRANT STREET TO CHINA ROAD"
- 2. "HIGH SCHOOL, MIDDLE SCHOOL" (LEFT TURN ARROW)

TRAFFIC CONTROL AND PROTECTION:

- REFER TO IDOT TRAFFIC CONTROL STANDARDS: 701001-02, 701006-05, 701301-04, 701501-06, 701901-08, BLR 21-9, BLR 22-7.
- 2. ERECT SIGNAGE AS PER THE MUTCD INCLUDING, BUT NOT LIMITED TO "ROAD WORK AHEAD", "ROAD CLOSED AHEAD", "ROAD CLOSED 500 FT", ETC.
- 3. NOT ALL SIGNAGE REQUIRED IS SHOWN ON THESE PLANS. IT IS THE RESPONSIBILITY OF THE CONTRACTOR TO ENSURE THAT SIGNAGE IS PROPERLY INSTALLED.



USER NAME = TAB	DESIGNED — l	LRR/MJC	REVISED —	•
	DRAWN —	TAB	REVISED —	•
PLOT SCALE =	CHECKED — N	MJR/TAB	REVISED —	•
PLOT DATE = $01/11/2023$	DATE — (01/11/2023	REVISED —	-

STATE OF ILLINOIS
DEPARTMENT OF TRANSPORTATION

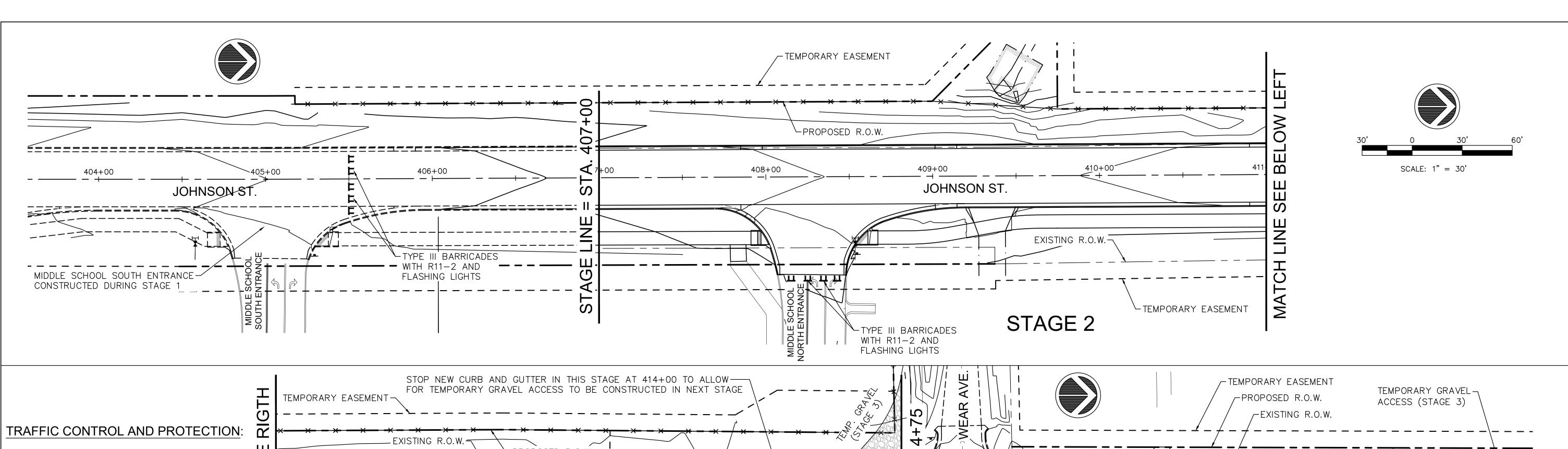
STAGING PLAN - STAGE 1
JOHNSON STREET RECONSTRUCTION
MACOMB, ILLINOIS
SHEET NO. 32 OF 107 SHEETS

SCALE:

F.A.U. RTE. SECTION COUNTY TOTAL SHEET NO. 6926 19-00155-00-PV McDONOUGH 107 32

JOHNSON ST & GRANT ST CONTRACT NO. 89809

ILLINOIS PROJECT NO. 11SC(152)



- 1. REFER TO IDOT TRAFFIC CONTROL STANDARDS: 701001-02, 701006-05, 701301-04, 701501-06, 701901-08, BLR 21-9, BLR 22-7.
- ERECT SIGNAGE AS PER THE MUTCD INCLUDING, BUT NOT LIMITED TO "ROAD WORK AHEAD", "ROAD CLOSED AHEAD", "ROAD CLOSED 500 FT", ETC.
- NOT ALL SIGNAGE REQUIRED IS SHOWN ON THESE PLANS. IT IS THE RESPONSIBILITY OF THE CONTRACTOR TO ENSURE THAT SIGNAGE IS PROPERLY INSTALLED.

TEMPORARY EASEMENT FOR TEMPORARY GRAVEL ACCESS TO BE CONSTRUCTED IN NEXT STAGE EXISTING R.O.W. PROPOSED R.O.W.

ROADWAY - STAGE 2 STATION 407+00 to 414+75

CONSTRUCTION

- 1. OPEN JOHNSON STREET TO ALL TRAFFIC SOUTH OF STA. 405+50. THE SOUTH MIDDLE SCHOOL ENTRANCE WILL BE ACCESSED FROM SOUTH JOHNSON STREET.
- 2. MAINTAIN ACCESS TO WEAR AVENUE FROM THE NORTH ON JOHNSON STREET.
- 3. REMOVE EXISTING PAVEMENT AND OTHER ITEMS INDICATED FROM STA. 407+00 TO 414+75.
- 4. CONSTRUCT CROSS ROAD AND LATERAL STORM SEWERS.
- 5. PERFORM EARTHWORK.
- 6. CONSTRUCT CURB & GUTTER FROM STA. 407+00 TO 414+75 RIGHT.
- 7. CONSTRUCT CURB & GUTTER FROM STA. 407+00 TO 414+00 LEFT. STOP AT 414+00 DUE TO TEMPORARY GRAVEL ACCESS TO WEAR AVENUE TO BE INSTALLED DURING THE NEXT STAGE.
- 8. CONSTRUCT PAVEMENT FROM 407+00 TO 414+75.
- 9. CONSTRUCT THE MIDDLE SCHOOL NORTH ENTRANCE AND HIGH SCHOOL SOUTH ENTRANCE.
- 10. SHARED USE PATH AND OTHER ITEMS MAY BE CONSTRUCTED NOW OR IN LATER STAGES.
- 11. OPEN JOHNSON STREET TO ALL TRAFFIC SOUTH OF STA. 414+75.

ROADWAY - STAGE 2 STATION 407+00 to 414+75

TRAFFI

- 1. 2-WAY, 2-LANE TRAFFIC SHALL BE MAINTAINED OUTSIDE OF THIS STAGING AREA AT ALL TIMES.
- 2. UPDATE DETOUR SIGNAGE AT JOHNSON / CHINA ROAD, JOHNSON / ROAD 1050 NORTH, MAPLE AVE. / ROAD 1050 NORTH, MAPLE AVE. / GRANT, AND GRANT / JOHNSON ERECTED DURING STAGE 1. MOST OF THIS SIGNAGE WILL REMAIN IN PLACE FOR THE DURATION OF CONSTRUCTION.
- 3. WEAR AVENUE WILL BE ACCESSED FROM THE NORTH.
- 4. McARTHUR SCHOOL WILL BE ACCESS FROM JOHNSON STREET TO THE NORTH.
- 5. THE HIGH SCHOOL WILL BE ACCESSED FROM THE NORTH ON JOHNSON STREET (SOUTH ENTRANCE CLOSED), AND FROM MAPLE AVENUE.
- 6. THE NEW MIDDLE SCHOOL WILL BE ACCESSED FROM JOHNSON STREET TO THE SOUTH (NORTH ENTRANCE CLOSED).
- 7. HARMONY LANE AND GREENVIEW ESTATES WILL BE ACCESSED FROM JOHNSON STREET TO THE SOUTH AND FROM MAPLE AVENUE.
- 8. CONSTRUCT IMPROVEMENTS FROM STA. 407+00 TO STA. 414+75
 WHILE CLOSING THIS PORTION OF JOHNSON STREET TO ALL TRAFFIC.

DETOUR SIGNAGE - STAGE 2

CHINA ROAD / JOHNSON STREET (EAST BOUND)

- 1. "JOHNSON STREET CLOSED TO THROUGH TRAFFIC"
- 2. "GRANT STREET, HOSPITAL, HIGH SCHOOL" (RIGHT TURN ARROW)
- 3. "MIDDLE SCHOOL" (LEFT TURN ARROW)

ROAD 1050 NORTH / JOHNSON STREET (NORTH BOUND)

- "JOHNSON STREET CLOSED TO THROUGH TRAFFIC"
- "GRANT STREET, HOSPITAL, HIGH SCHOOL" (RIGHT TURN ARROW)
 "MIDDLE SCHOOL STRAIGHT AHEAD"

ROAD 1050 NORTH / JOHNSON STREET (SOUTH BOUND)

1. "GRANT STREET, HOSPITAL, HIGH SCHOOL" (LEFT TURN ARROW)

ROAD 1050 NORTH / MAPLE AVENUE (EAST BOUND)

1. "GRANT STREET, HOSPITAL, HIGH SCHOOL" (LEFT TURN ARROW)

ROAD 1050 NORTH / MAPLE AVENUE (WEST BOUND)

- 1. "JOHNSON STREET CLOSED TO THROUGH TRAFFIC FROM GRANT STREET TO CHINA ROAD"
- "GRANT STREET, HOSPITAL, HIGH SCHOOL" (RIGHT TURN ARROW)
 "MIDDLE SCHOOL STRAIGHT AHEAD"

MAPLE AVENUE / GRANT STREET (NORTH BOUND)

1. "HOSPITAL" (RIGHT TURN ARROW)

RANDOLPH STREET / GRANT STREET (SOUTH BOUND)

SCALE:

- "JOHNSON STREET CLOSED TO THROUGH TRAFFIC FROM GRANT STREET TO CHINA ROAD"
- 2. "MIDDLE SCHOOL, SOUTH JOHNSON STREET, CHINA ROAD STRAIGHT AHEAD"

RANDOLPH STREET / GRANT STREET (EAST BOUND)

1. "SOUTH JOHNSON STREET, MIDDLE SCHOOL" (RIGHT TURN ARROW)

RANDOLPH STREET / GRANT STREET (WEST BOUND)

- 1. "JOHNSON STREET CLOSED TO THROUGH TRAFFIC FROM GRANT
- STREET TO CHINA ROAD"

 2. "SOUTH JOHNSON STREET, CHINA ROAD, MIDDLE SCHOOL" (LEFT
- "SOUTH JOHNSON STREET, CHINA ROAD, MIDDLE SCHOOL" (LEFT TURN ARROW)
- 3. "McARTHUR SCHOOL, HIGH SCHOOL, STRAIGHT AHEAD"

JOHNSON STREET / GRANT STREET (SOUTH BOUND)

- 1. "SOUTH JOHNSON STREET CLOSED TO THROUGH TRAFFIC"
- 2. "HIGH SCHOOL STRAIGHT AHEAD"
- 3. "MIDDLE SCHOOL, SOUTH JOHNSON STREET, CHINA ROAD" (LEFT TURN ARROW)

JOHNSON STREET / GRANT STREET (EAST BOUND)

- "JOHNSON STREET CLOSED TO THROUGH TRAFFIC FROM GRANT STREET TO CHINA ROAD"
- 2. "HIGH SCHOOL" (RIGHT TURN ARROW)
- 3. "MIDDLE SCHOOL, SOUTH JOHNSON STREET, CHINA ROAD STRAIGHT AHEAD"

JOHNSON STREET / GRANT STREET (WEST BOUND)

- . "JOHNSON STREET CLOSED TO THROUGH TRAFFIC FROM GRANT
- STREET TO CHINA ROAD"

 2. "HIGH SCHOOL" (LEFT TURN ARROW)



	USER NAME = TAB	DESIGNED — LRR/MJC	REVISED — -
3		DRAWN — TAB	REVISED — -
4594 o.com	PLOT SCALE =	CHECKED — MJR/TAB	REVISED — -
D	PLOT DATE = 01/11/2023	DATE - 01/11/2023	REVISED — -

STATE OF ILLINOIS
DEPARTMENT OF TRANSPORTATION

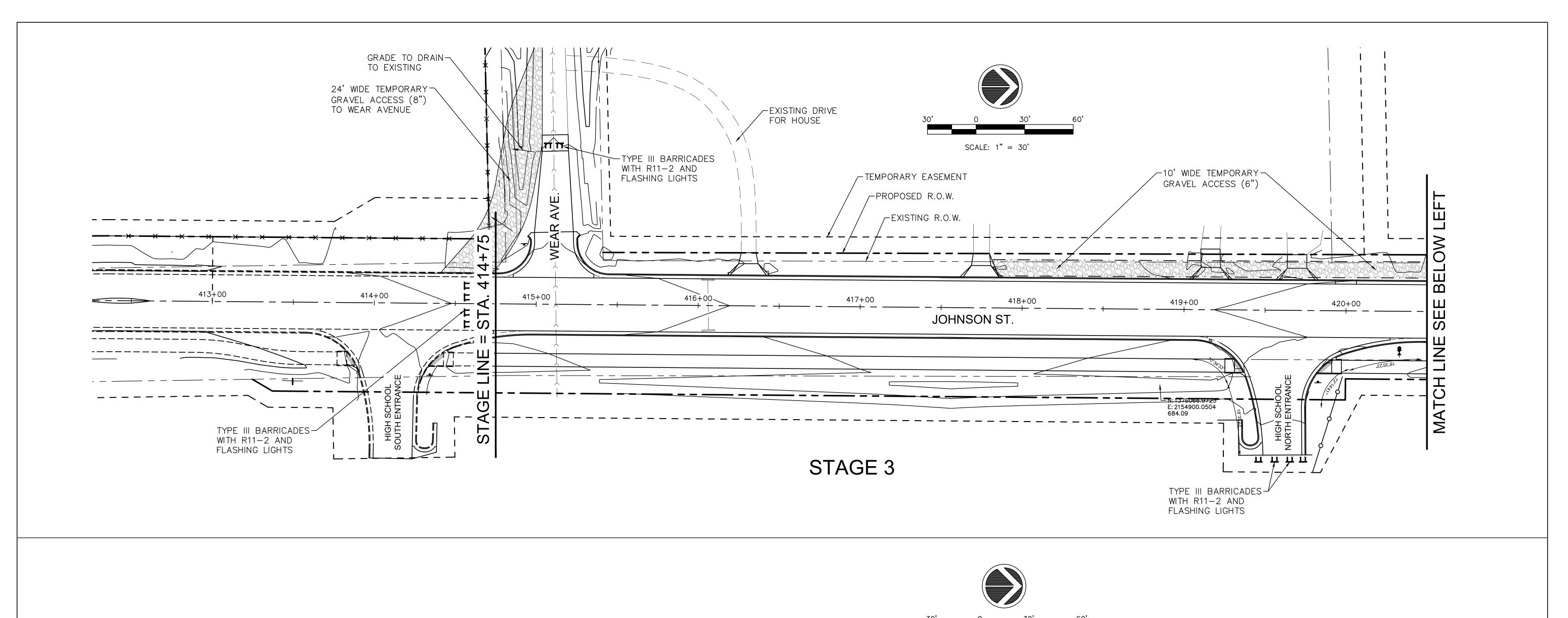
			TR	EET		STAGE 2 NSTRUCTION
SHEET	NO.	33	OF	107	SHEETS	


A.U. SECTION COUNTY TOTAL SHEETS NO.

926 19-00155-00-PV McDONOUGH 107 33

JOHNSON ST & GRANT ST CONTRACT NO. 89809

| ILLINOIS | PROJECT NO. 11SC(152)





STATE OF ILLINOIS

DEPARTMENT OF TRANSPORTATION

STAGING PLAN - STAGE 3

JOHNSON STREET RECONSTRUCTION

SHEET NO. 34 OF 107 SHEETS

19-00155-00-PV

JOHNSON ST & GRANT ST

McDONOUGH 107 34

CONTRACT NO. 89809

ILLINOIS PROJECT NO. 11SC(152)

JSER NAME = TAB

PLOT DATE = 01/11/2023

PLOT SCALE =

DESIGNED

CHECKED

DRAWN

LRR/MJC

MJR/TAB

- 01/11/2023

REVISED

REVISED

REVISED - -

REVISED — -

ROADWAY - STAGE 3 STATION 414+75 to 423+75

CONSTRUCTION

- 1. OPEN JOHNSON STREET TO ALL TRAFFIC SOUTH OF STA. 407+00. BOTH OF THE MIDDLE SCHOOL ENTRANCES AND THE HIGH SCHOOL SOUTH ENTRANCE WILL BE ACCESSED FROM SOUTH JOHNSON STREET.
- 2. CONSTRUCT TEMPORARY GRAVEL ACCESS TO WEAR AVENUE.
- 3. CONSTRUCT TEMPORARY GRAVEL ACCESS TO HOUSES ON THE WEST SIDE OF JOHNSON STREET.
- 4. REMOVE EXISTING PAVEMENT AND OTHER ITEMS INDICATED FROM STA. 414+75 TO 423+75.
- 5. CONSTRUCT CROSS ROAD AND LATERAL STORM SEWERS.
- 6. PERFORM EARTHWORK.
- 7. CONSTRUCT CURB & GUTTER AND PAVEMENT FROM STA. 414+75 TO 423+75.
- 8. CONSTRUCT WEAR AVENUE.
- 9. CONSTRUCT THE HIGH SCHOOL NORTH ENTRANCE .
- 10. DO NOT CONSTRUCT DRIVEWAYS AT STA. 417+75, 419+16, 419+70, 421+32, 422+14, 423+21, AND 423+49 IN THIS SECTION UNTIL THE TEMPORARY GRAVEL ACCESS HAS BEEN REMOVED. THESE DRIVEWAYS CAN BE CONSTRUCTED DURING ANY OF THE FOLLOWING STAGES.
- 11. AFTER WEAR AVENUE PAVEMENT HAS SUFFICIENTLY CURED AND IS OPEN TO ACCESS, REMOVE TEMPORARY GRAVEL ACCESS TO WEAR AVENUE.
- 12. REMOVE TEMPORARY GRAVEL ACCESS TO DRIVEWAYS ONCE PAVEMENT HAS CURED.
- 13. SHARED USE PATH AND OTHER ITEMS MAY BE CONSTRUCTED NOW OR IN LATER STAGES.
- 14. OPEN JOHNSON STREET TO ALL TRAFFIC SOUTH OF STA. 414+75.

ROADWAY - STAGE 3 STATION 414+750to 423+75

TRAFFIC

- 1. 2-WAY, 2-LANE TRAFFIC SHALL BE MAINTAINED OUTSIDE OF THIS STAGING AREA AT ALL TIMES.
- 2. UPDATE DETOUR SIGNAGE AT JOHNSON / CHINA ROAD, JOHNSON / ROAD 1050 NORTH, MAPLE AVE. / ROAD 1050 NORTH, MAPLE AVE. / GRANT, AND GRANT / JOHNSON ERECTED DURING STAGE 1. MOST OF THIS SIGNAGE WILL REMAIN IN PLACE FOR THE DURATION OF CONSTRUCTION.
- 3. WEAR AVENUE WILL BE ACCESSED FROM THE SOUTH VIA A TEMPORARY GRAVEL ACCESS.
- 4. McARTHUR SCHOOL WILL BE ACCESSED FROM JOHNSON STREET.
- 5. THE HIGH SCHOOL WILL BE ACCESSED FROM THE SOUTH ON JOHNSON STREET (NORTH ENTRANCE CLOSED), AND FROM MAPLE AVENUE.
- 6. THE NEW MIDDLE SCHOOL WILL BE ACCESSED FROM THE SOUTH ON JOHNSON STREET (BOTH ENTRANCES OPEN).
- 7. HARMONY LANE AND GREENVIEW ESTATES WILL BE ACCESSED FROM JOHNSON STREET TO THE SOUTH AND FROM MAPLE AVENUE.
- 8. CONSTRUCT IMPROVEMENTS FROM STA. 414+75 TO STA. 423+75 WHILE CLOSING THIS PORTION OF JOHNSON STREET TO ALL TRAFFIC.

DETOUR SIGNAGE - STAGE 3

CHINA ROAD / JOHNSON STREET (EAST BOUND)

- 1. "JOHNSON STREET CLOSED TO THROUGH TRAFFIC"
- 2. "GRANT STREET, HOSPITAL" (RIGHT TURN ARROW)
- 3. "MIDDLE SCHOOL, HIGH SCHOOL" (LEFT TURN ARROW)

ROAD 1050 NORTH / JOHNSON STREET (NORTH BOUND)

- 1. "JOHNSON STREET CLOSED TO THROUGH TRAFFIC"

 2. "GRANT STREET HOSPITAL" (RIGHT TURN ARROW)
- "GRANT STREET, HOSPITAL" (RIGHT TURN ARROW)
 "MIDDLE SCHOOL, HIGH SCHOOL STRAIGHT AHEAD"

ROAD 1050 NORTH / JOHNSON STREET (SOUTH BOUND)

1. "GRANT STREET, HOSPITAL" (LEFT TURN ARROW)

ROAD 1050 NORTH / MAPLE AVENUE (EAST BOUND)

1. "GRANT STREET, HOSPITAL, HIGH SCHOOL" (LEFT TURN ARROW)

ROAD 1050 NORTH / MAPLE AVENUE (WEST BOUND)

- "JOHNSON STREET CLOSED TO THROUGH TRAFFIC FROM GRANT STREET TO CHINA ROAD"
- 2. "GRANT STREET, HOSPITAL, HIGH SCHOOL" (RIGHT TURN ARROW)
- 3. "MIDDLE SCHOOL STRAIGHT AHEAD"

MAPLE AVENUE / GRANT STREET (NORTH BOUND)

1. "HOSPITAL" (RIGHT TURN ARROW)

RANDOLPH STREET / GRANT STREET (SOUTH BOUND)

SCALE:

- "JOHNSON STREET CLOSED TO THROUGH TRAFFIC FROM GRANT STREET TO CHINA ROAD"
- 2. "HIGH SCHOOL, MIDDLE SCHOOL, SOUTH JOHNSON STREET, CHINA ROAD STRAIGHT AHEAD"

RANDOLPH STREET / GRANT STREET (EAST BOUND)

1. "SOUTH JOHNSON STREET, MIDDLE SCHOOL, HIGH SCHOOL" (RIGHT TURN ARROW)

RANDOLPH STREET / GRANT STREET (WEST BOUND)

- "JOHNSON STREET CLOSED TO THROUGH TRAFFIC FROM GRANT STREET TO CHINA ROAD"
- 2. "SOUTH JOHNSON STREET, CHINA ROAD, MIDDLE SCHOOL, HIGH SCHOOL" (LEFT TURN ARROW)
- 3. "McARTHUR SCHOOL STRAIGHT AHEAD"

JOHNSON STREET / GRANT STREET (SOUTH BOUND)

 "JOHNSON STREET CLOSED TO THROUGH TRAFFIC"
 "HIGH SCHOOL, MIDDLE SCHOOL, SOUTH JOHNSON STREET, CHINA ROAD" (LEFT TURN ARROW)

JOHNSON STREET / GRANT STREET (EAST BOUND)

- "JOHNSON STREET CLOSED TO THROUGH TRAFFIC FROM GRANT STREET TO CHINA ROAD"
- 2. "HIGH SCHOOL, MIDDLE SCHOOL, SOUTH JOHNSON STREET, CHINA ROAD STRAIGHT AHEAD"

JOHNSON STREET / GRANT STREET (WEST BOUND)

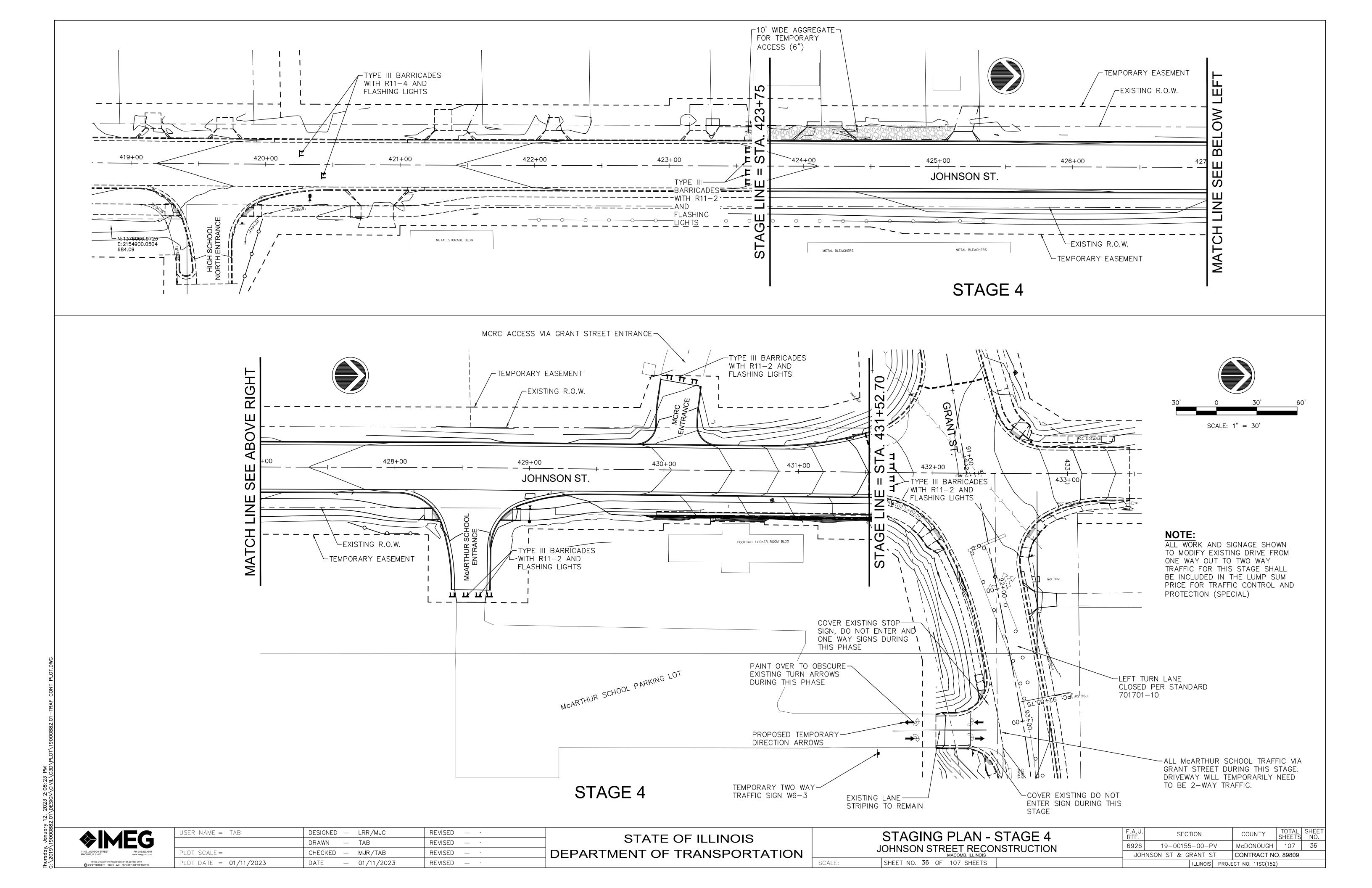
1. "JOHNSON STREET CLOSED TO THROUGH TRAFFIC FROM GRANT STREET TO CHINA ROAD"

TRAFFIC CONTROL AND PROTECTION:

- 1. REFER TO IDOT TRAFFIC CONTROL STANDARDS: 701001-02, 701006-05, 701301-04, 701501-06, 701901-08, BLR 21-9, BLR 22-7.
- 2. ERECT SIGNAGE AS PER THE MUTCD INCLUDING, BUT NOT LIMITED TO "ROAD WORK AHEAD", "ROAD CLOSED AHEAD", "ROAD CLOSED 500 FT", ETC.
- 3. NOT ALL SIGNAGE REQUIRED IS SHOWN ON THESE PLANS. IT IS THE RESPONSIBILITY OF THE CONTRACTOR TO ENSURE THAT SIGNAGE IS PROPERLY INSTALLED.

USER NAME = TAB	DESIGNED — LRR/MJC	REVISED
	DRAWN — TAB	REVISED - ·
PLOT SCALE =	CHECKED — MJR/TAB	REVISED — -
PLOT DATE = 01/11/2023	DATE - 01/11/2023	REVISED - ·

12, 2023 2:07:54 PM



ROADWAY - STAGE 4 STATION 423+75 to 431+52.70

CONSTRUCTION

- 1. OPEN JOHNSON STREET TO ALL TRAFFIC SOUTH OF STA. 420+00. BOTH OF THE MIDDLE SCHOOL ENTRANCES AND BOTH OF THE HIGH SCHOOL ENTRANCES WILL BE ACCESSED FROM SOUTH JOHNSON STREET.
- CONSTRUCT TEMPORARY GRAVEL ACCESS TO HOUSES ON THE WEST SIDE OF JOHNSON STREET.
- 3. REMOVE EXISTING PAVEMENT AND OTHER ITEMS INDICATED FROM STA. 423+75 TO 431+52.70 (PAVEMENT JOINT LINE).
- 4. CONSTRUCT CROSS ROAD AND LATERAL STORM SEWERS.
- 5. PERFORM EARTHWORK.
- 6. CONSTRUCT CURB & GUTTER AND PAVEMENT FROM STA. 423+75 TO 431+52.70 (JOINT LINE).
- 7. CONSTRUCT THE McARTHUR SCHOOL ENTRANCE.
- 8. CONSTRUCT THE ENTRANCE TO MCRC FROM JOHNSON STREET.
- 9. DO NOT CONSTRUCT DRIVEWAYS AT STA. 424+16 AND 425+18 IN THIS SECTION UNTIL THE TEMPORARY GRAVEL ACCESS HAS BEEN REMOVED. THESE DRIVEWAYS CAN BE CONSTRUCTED DURING ANY OF THE FOLLOWING STAGES.
- 10. REMOVE TEMPORARY GRAVEL ACCESS TO DRIVEWAYS ONCE PAVEMENT HAS CURED.
- 11. SHARED USE PATH AND OTHER ITEMS MAY BE CONSTRUCTED NOW OR IN LATER STAGES.
- 12. OPEN JOHNSON STREET TO ALL TRAFFIC SOUTH OF STA. 430+50.

ROADWAY - STAGE 4 STATION 423+75 to 431+52.70

TRAFFIC

- 1. 2-WAY, 2-LANE TRAFFIC SHALL BE MAINTAINED OUTSIDE OF THIS STAGING AREA AT ALL TIMES.
- 2. UPDATE DETOUR SIGNAGE AT JOHNSON / CHINA ROAD, JOHNSON / ROAD 1050 NORTH, MAPLE AVE. / ROAD 1050 NORTH, MAPLE AVE. / GRANT, AND GRANT / JOHNSON ERECTED DURING PREVIOUS STAGES.
- McARTHUR SCHOOL WILL BE ACCESSED FROM GRANT STREET AND WILL NEED TO HAVE THAT ENTRANCE TEMPORARILY BE 2-WAY TRAFFIC FOR THE DURATION OF THIS STAGE.
- 4. THE HIGH SCHOOL WILL BE ACCESSED FROM THE SOUTH ON JOHNSON STREET (BOTH ENTRANCES OPEN), AND FROM MAPLE AVENUE.
- 5. THE NEW MIDDLE SCHOOL WILL BE ACCESSED FROM THE SOUTH ON JOHNSON STREET (BOTH ENTRANCES OPEN).
- 6. HARMONY LANE, GREENVIEW ESTATES, AND WEAR AVENUE WILL BE ACCESSED FROM JOHNSON STREET TO THE SOUTH AND FROM MAPLE AVENUE.
- 7. MCRC WILL BE ACCESS VIA THEIR ENTRANCE ON GRANT STREET
- 8. CONSTRUCT IMPROVEMENTS FROM STA. 423+75 TO STA. 431+52.70 WHILE CLOSING THIS PORTION OF JOHNSON STREET TO ALL TRAFFIC.

DETOUR SIGNAGE - STAGE 4

CHINA ROAD / JOHNSON STREET (EAST BOUND)

- "JOHNSON STREET CLOSED TO THROUGH TRAFFIC"
- "GRANT STREET, HOSPITAL, McARTHUR SCHOOL" (RIGHT TURN ARROW)
- 3. "MIDDLE SCHOOL, HIGH SCHOOL" (LEFT TURN ARROW)

ROAD 1050 NORTH / JOHNSON STREET (NORTH BOUND)

- 1. "JOHNSON STREET CLOSED TO THROUGH TRAFFIC"
- "GRANT STREET, HOSPITAL, McARTHUR SCHOOL" (RIGHT TURN ARROW)
 "MIDDLE SCHOOL, HIGH SCHOOL STRAIGHT AHEAD"

ROAD 1050 NORTH / JOHNSON STREET (SOUTH BOUND)

"GRANT STREET, HOSPITAL" (LEFT TURN ARROW)

ROAD 1050 NORTH / MAPLE AVENUE (EAST BOUND)

1. "GRANT STREET, HOSPITAL, McARTHUR SCHOOL" (LEFT TURN ARROW)

ROAD 1050 NORTH / MAPLE AVENUE (WEST BOUND)

- "JOHNSON STREET CLOSED TO THROUGH TRAFFIC FROM GRANT STREET TO CHINA ROAD"
- "GRANT STREET, HOSPITAL, McARTHUR SCHOOL" (RIGHT TURN ARROW)
 "MIDDLE SCHOOL STRAIGHT AHEAD"
- 3. MIDDLE SCHOOL ST

MAPLE AVENUE / GRANT STREET (NORTH BOUND)

- 1. "HOSPITAL" (RIGHT TURN ARROW)
- 2. "McARTHUR SCHOOL (LEFT TURN ARROW)

RANDOLPH STREET / GRANT STREET (SOUTH BOUND)

1. "JOHNSON STREET CLOSED TO THROUGH TRAFFIC FROM GRANT STREET TO CHINA ROAD"

SCALE:

2. "HIGH SCHOOL, MIDDLE SCHOOL, SOUTH JOHNSON STREET, CHINA ROAD STRAIGHT AHEAD"

RANDOLPH STREET / GRANT STREET (EAST BOUND)

1. "SOUTH JOHNSON STREET, MIDDLE SCHOOL, HIGH SCHOOL" (RIGHT TURN ARROW)

RANDOLPH STREET / GRANT STREET (WEST BOUND)

- "JOHNSON STREET CLOSED TO THROUGH TRAFFIC FROM GRANT STREET TO CHINA ROAD"
- 2. "SOUTH JOHNSON STREET, CHINA ROAD, MIDDLE SCHOOL, HIGH
- SCHOOL" (LEFT TURN ARROW)
- 3. "McARTHUR SCHOOL STRAIGHT AHEAD"

JOHNSON STREET / GRANT STREET (SOUTH BOUND)

- 1. "JOHNSON STREET CLOSED TO THROUGH TRAFFIC"
- 2. "HIGH SCHOOL, MIDDLE SCHOOL, SOUTH JOHNSON STREET, CHINA ROAD, McARTHUR SCHOOL" (LEFT TURN ARROW)

JOHNSON STREET / GRANT STREET (EAST BOUND)

- 1. "JOHNSON STREET CLOSED TO THROUGH TRAFFIC FROM GRANT
- STREET TO CHINA ROAD"

 2. "HIGH SCHOOL, MIDDLE SCHOOL, McARTHUR SCHOOL, SOUTH JOHNSON STREET, CHINA ROAD STRAIGHT AHEAD"

JOHNSON STREET / GRANT STREET (WEST BOUND)

"JOHNSON STREET CLOSED TO THROUGH TRAFFIC FROM GRANT STREET TO CHINA ROAD"

TRAFFIC CONTROL AND PROTECTION:

- 1. REFER TO IDOT TRAFFIC CONTROL STANDARDS: 701001-02, 701006-05, 701301-04, 701501-06, 701901-08, BLR 21-9, BLR 22-7.
- 2. ERECT SIGNAGE AS PER THE MUTCD INCLUDING, BUT NOT LIMITED TO "ROAD WORK AHEAD", "ROAD CLOSED AHEAD", "ROAD CLOSED 500 FT", ETC.
- 3. NOT ALL SIGNAGE REQUIRED IS SHOWN ON THESE PLANS. IT IS THE RESPONSIBILITY OF THE CONTRACTOR TO ENSURE THAT SIGNAGE IS PROPERLY INSTALLED.

USER NAME = TAB	DESIGNED — LRR/MJC	REVISED - ·	
	DRAWN — TAB	REVISED - ·	
PLOT SCALE =	CHECKED — MJR/TAB	REVISED - ·	
PLOT DATE = $01/11/2023$	DATE - 01/11/2023	REVISED - ·	



STAGING PLAN - STAGE 4
JOHNSON STREET RECONSTRUCTION
MACOMB, ILLINOIS

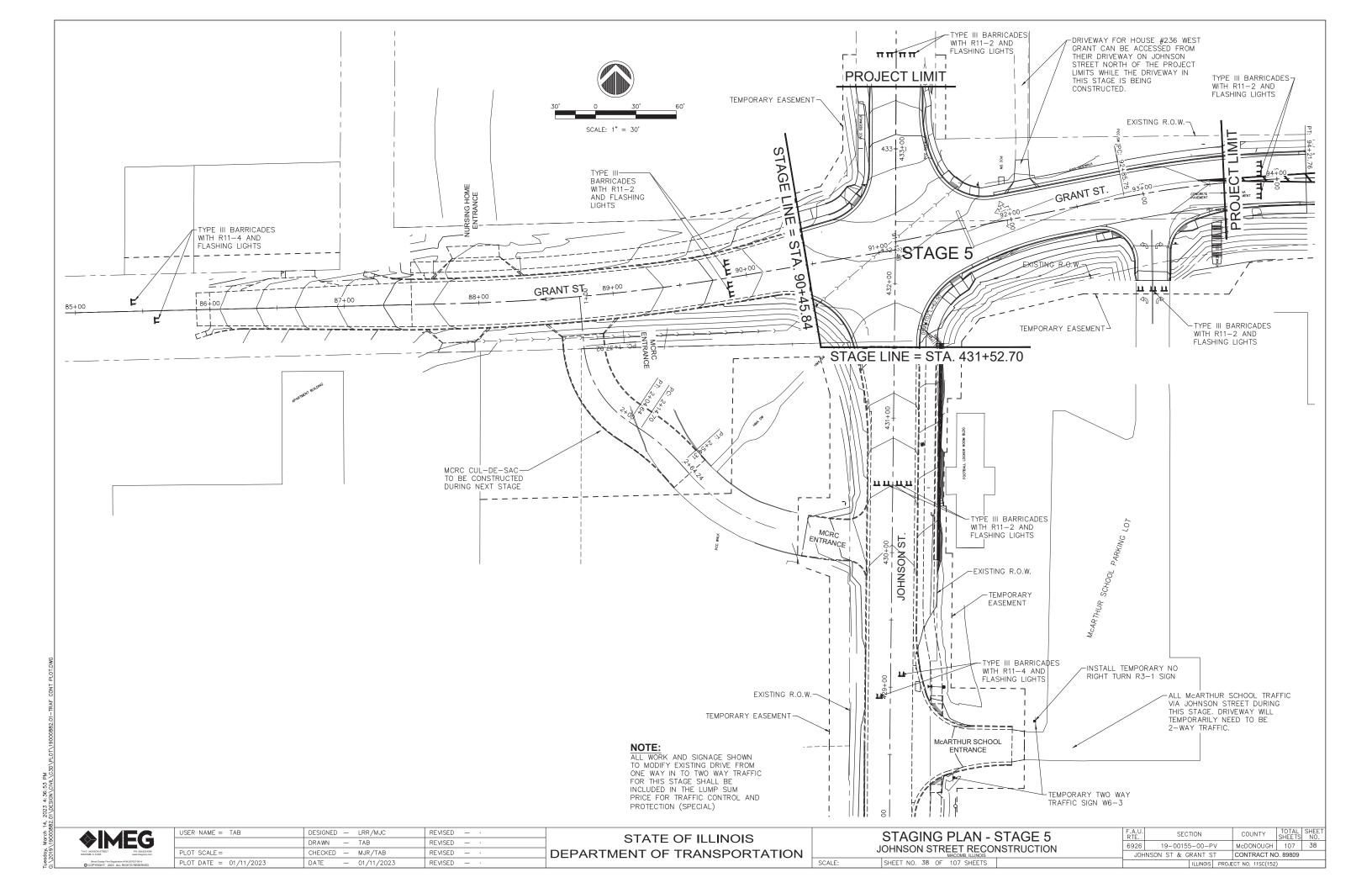
SHEET NO. 37 OF 107 SHEETS

A.U. SECTION COUNTY TOTAL SHEET NO.

926 19-00155-00-PV McDONOUGH 107 37

JOHNSON ST & GRANT ST CONTRACT NO. 89809

| ILLINOIS | PROJECT NO. 11SC(152)



ROADWAY - STAGE 5 JOHNSON STREET FROM 431+52.70 to NORTH LIMITS AND GRANT STREET FROM 90+45.84 TO THE EAST LIMITS

CONSTRUCTION

- 1. OPEN JOHNSON STREET TO ALL TRAFFIC SOUTH OF STA. 429+00. BOTH OF THE MIDDLE SCHOOL ENTRANCES AND BOTH OF THE HIGH SCHOOL ENTRANCES WILL BE ACCESSED FROM SOUTH JOHNSON STREET.
- 2. REMOVE EXISTING PAVEMENT AND OTHER ITEMS INDICATED FROM JOHNSON STREET STA. 431+52.70 TO NORTH LIMITS AND FROM GRANT STREET STA. 90+45.84 TO THE EAST LIMITS.
- CONSTRUCT ALL STORM SEWERS LOCATED WITHIN THIS STAGE AREA.
- 4. PERFORM EARTHWORK.
- 5. CONSTRUCT CURB & GUTTER AND PAVEMENT IN THIS STAGE AREA.
- 6. CONSTRUCT THE McARTHUR SCHOOL ENTRANCE OFF OF GRANT STREET.
- 7. CONSTRUCT DRIVEWAYS IN THIS SECTION.

STORM SEWER - STAGE 5

JOHNSON / GRANT INTERSECTION.

1. CONSTRUCT THE STORM SEWER IN THE AREA OF THE

MAINTAINED AT ALL TIMES, CLOSURE OF THE

3. COORDINATE UTILITY ADJUSTMENTS (BY OTHERS)

REMAIN CLOSED AFTER WORKING HOURS.

CONSTRUCT UNDERGROUND UTILITIES WITHIN THIS

STAGING AREA WHILE THE STAGE IS SHUT DOWN TO

MINIMIZE CLOSURE OF DRIVEWAYS. DRIVEWAYS SHALL BE

CLOSED ONLY DURING CONSTRUCTION OF STORM SEWER THROUGH ADJACENT PAVEMENT. NO DRIVEWAYS SHALL

2. IF STORM SEWER IN THE JOHNSON / GRANT INTERSECTION

IS TO BE CONSTRUCTED PRIOR TO CLOSURE OF THIS AREA FOR PAVEMENT STAGE 5 CONSTRUCTION TRAFFIC MUST BE

INTERSECTION PRIOR TO PAVEMENT STAGE 5 WILL NOT BE

CONSTRUCTION

PERMITTED.

THROUGH TRAFFIC.

TRAFFIC

- 8. SHARED USE PATH AND OTHER ITEMS MAY BE CONSTRUCTED NOW OR IN LATER STAGES.
- 9. OPEN JOHNSON STREET TO ALL TRAFFIC INCLUDING GRANT STREET TO THE EAST.

ROADWAY - STAGE 5 JOHNSON STREET FROM 431+52.70 to NORTH LIMITS AND GRANT STREET FROM 90+45.84 TO THE EAST LIMITS

TRAFFIC

- 1. 2-WAY, 2-LANE TRAFFIC SHALL BE MAINTAINED OUTSIDE OF THIS STAGING AREA AT ALL TIMES.
- 2. UPDATE DETOUR SIGNAGE AT JOHNSON / CHINA ROAD, JOHNSON / ROAD 1050 NORTH, MAPLE AVE. / ROAD 1050 NORTH, MAPLE AVE. / GRANT, AND GRANT / JOHNSON ERECTED DURING PREVIOUS STAGES.
- 3. ERECT DETOUR SIGNAGE ON WARD STREET AND RANDOLPH STREET AT JEFFERSON & WASHINGTON STREETS, AND OTHER SIGNAGE AS REQUIRED.
- 4. McARTHUR SCHOOL WILL BE ACCESSED FROM JOHNSON STREET AND WILL NEED TO HAVE THAT ENTRANCE TEMPORARILY BE 2-WAY TRAFFIC FOR THE DURATION OF THIS STAGE.
- 5. THE HIGH SCHOOL WILL BE ACCESSED FROM THE SOUTH ON JOHNSON STREET (BOTH ENTRANCES OPEN), AND FROM MAPLE AVENUE.
- 6. THE NEW MIDDLE SCHOOL WILL BE ACCESSED FROM THE SOUTH ON JOHNSON STREET (BOTH ENTRANCES OPEN).
- 7. HARMONY LANE, GREENVIEW ESTATES, AND WEAR AVENUE WILL BE ACCESSED FROM JOHNSON STREET TO THE SOUTH AND FROM MAPLE AVENUE.
- MCRC WILL BE ACCESS VIA THEIR ENTRANCE ON GRANT STREET AND THEIR NEW ENTRANCE ON JOHNSON STREET FROM THE SOUTH.
- 9. CONSTRUCT IMPROVEMENTS IN THIS STAGE AREA WHILE CLOSING THIS PORTION OF JOHNSON STREET AND GRANT STREET TO ALL TRAFFIC.

DETOUR SIGNAGE - STAGE 5

CHINA ROAD / JOHNSON STREET (EAST BOUND)

- "JOHNSON STREET CLOSED TO THROUGH TRAFFIC" 2. "GRANT STREET, HOSPITAL" (RIGHT TURN ARROW)
- 3. "MIDDLE SCHOOL, HIGH SCHOOL, McARTHUR SCHOOL" (LEFT TURN ARROW)

ROAD 1050 NORTH / JOHNSON STREET (NORTH BOUND)

- "JOHNSON STREET CLOSED TO THROUGH TRAFFIC"
- "GRANT STREET, HOSPITAL" (RIGHT TURN ARROW)
- 3. "MIDDLE SCHOOL, HIGH SCHOOL, McARTHUR SCHOOL STRAIGHT AHEAD"

ROAD 1050 NORTH / JOHNSON STREET (SOUTH BOUND) 1. "GRANT STREET, HOSPITAL" (LEFT TURN ARROW)

ROAD 1050 NORTH / MAPLE AVENUE (EAST BOUND)

1. "GRANT STREET, HOSPITAL" (LEFT TURN ARROW)

ROAD 1050 NORTH / MAPLE AVENUE (WEST BOUND)

- "JOHNSON STREET CLOSED TO THROUGH TRAFFIC FROM GRANT STREET TO CHINA ROAD"
- 2. "GRANT STREET, HOSPITAL" (RIGHT TURN ARROW)
- 3. "MIDDLE SCHOOL, McARTHUR SCHOOL STRAIGHT AHEAD"

MAPLE AVENUE / GRANT STREET (NORTH BOUND)

- 1. "HOSPITAL" (RIGHT TURN ARROW)
- 2. "JOHNSON / GRANT INTERSECTION CLOSED
- 3. "WEST GRANT STREET DETOUR STRAIGHT AHEAD"

RANDOLPH STREET / GRANT STREET (SOUTH BOUND)

- 1. "JOHNSON STREET CLOSED TO THROUGH TRAFFIC FROM GRANT STREET TO CHINA ROAD"
- 2. "HIGH SCHOOL, MIDDLE SCHOOL, McARTHUR SCHOOL, SOUTH JOHNSON STREET, CHINA ROAD STRAIGHT AHEAD"

RANDOLPH STREET / GRANT STREET (EAST BOUND) "SOUTH JOHNSON STREET, MIDDLE SCHOOL, HIGH SCHOOL,

McARTHUR SCHOOL" (RIGHT TURN ARROW)

RANDOLPH STREET / GRANT STREET (WEST BOUND)

- 1. "JOHNSON STREET CLOSED TO THROUGH TRAFFIC FROM GRANT STREET TO CHINA ROAD"
- 2. "SOUTH JOHNSON STREET, CHINA ROAD, MIDDLE SCHOOL, HIGH SCHOOL, McARTHUR SCHOOL" (LEFT TURN ARROW)

JOHNSON STREET / FISK STREET (SOUTH BOUND)

"JOHNSON / GRANT INTERSECTION CLOSED"

SCALE:

2. "DETOUR" (LEFT TURN ARROW)

FISK STREET / LAFAYETTE STREET (EAST BOUND)

1. "DETOUR" (RIGHT TURN ARROW)

LAFAYETTE STREET / GRANT STREET (SOUTH BOUND)

1. "END DETOUR"

WARD STREET / GRANT STREET (EAST BOUND)

- "JOHNSON / GRANT INTERSECTION CLOSED" 2. "HIGH SCHOOL, MIDDLE SCHOOL, McARTHUR SCHOOL, SOUTH
- JOHNSON STREET" (LEFT TURN ARROW) 3. "HOSPITAL" (LEFT TURN ARROW)

WARD STREET / GRANT STREET (NORTH BOUND) 1. "JOHNSON / GRANT INTERSECTION CLOSED"

- 2. "HIGH SCHOOL, MIDDLE SCHOOL, McARTHUR SCHOOL, SOUTH
- JOHNSON STREET STRAIGHT AHEAD"
- 3. "HOSPITAL STRAIGHT AHEAD"

WARD STREET / GRANT STREET (SOUTH BOUND)

"JOHNSON / GRANT INTERSECTION CLOSED"

WARD STREET / JEFFERSON STREET (NORTH BOUND)

- 1. "HIGH SCHOOL, MIDDLE SCHOOL, McARTHUR SCHOOL, SOUTH JOHNSON STREET" (RIGHT TURN ARROW)
- 2. "HOSPITAL" (RIGHT TURN ARROW)

WARD STREET / JEFFERSON STREET (SOUTH BOUND)

- 1. "JOHNSON / GRANT INTERSECTION CLOSED"
- 2. "HIGH SCHOOL, MIDDLE SCHOOL, McARTHUR SCHOOL, SOUTH JOHNSON STREET" (LEFT TURN ARROW)
- 3. "HOSPITAL" (LEFT TURN ARROW)

JEFFERSON STREET / RANDOLPH STREET (EAST BOUND)

- 1. "HIGH SCHOOL, MIDDLE SCHOOL, McARTHUR SCHOOL, SOUTH
- JOHNSON STREET" (RIGHT TURN ARROW)
- 2. "HOSPITAL" (RIGHT TURN ARROW)

WASHINGTON STREET / RANDOLPH STREET (NORTH BOUND) 1. "WEST GRANT STREET DETOUR" (LEFT TURN ARROW)

WASHINGTON STREET / WARD STREET (WEST BOUND) 1. "WEST GRANT STREET DETOUR" (LEFT TURN ARROW)

JOHNSON STREET / WASHINGTON STREET (SOUTH BOUND)

- "JOHNSON / GRANT INTERSECTION CLOSED"

JOHNSON STREET / JEFFERSON STREET (SOUTH BOUND)

- 1. "JOHNSON / GRANT INTERSECTION CLOSED"
- 2. "HIGH SCHOOL, MIDDLE SCHOOL, McARTHUR SCHOOL, SOUTH

2. "WEST GRANT STREET DETOUR" (RIGHT TURN ARROW)

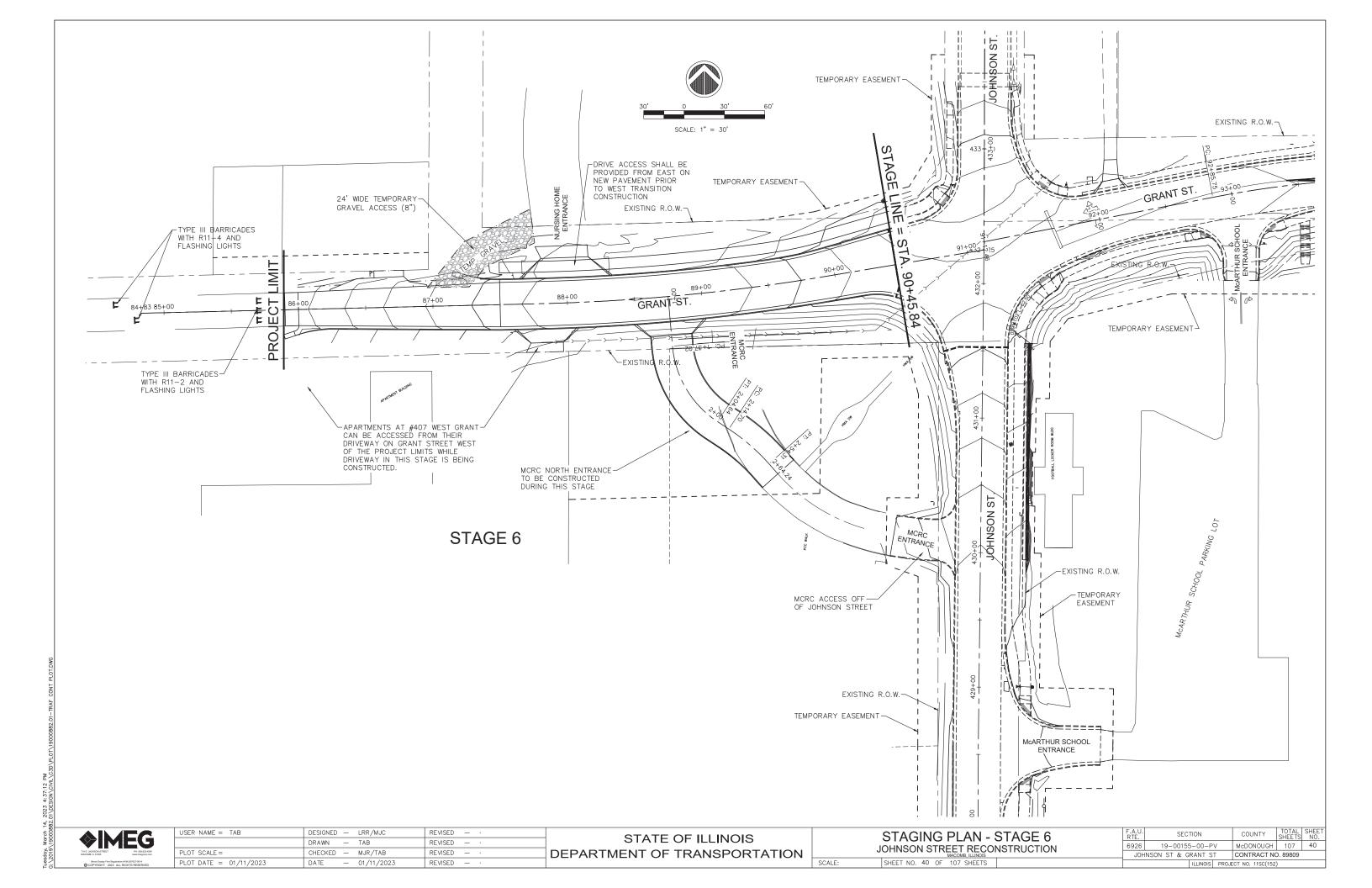
JOHNSON STREET" (LEFT TURN ARROW) 3. "HOSPITAL" (LEFT TURN ARROW)

TRAFFIC CONTROL AND PROTECTION:

- REFER TO IDOT TRAFFIC CONTROL STANDARDS: 701001-02, 701006-05, 701301-04, 701501-06, 701901-08, BLR 21-9, BLR 22-7.
- 2. ERECT SIGNAGE AS PER THE MUTCD INCLUDING, BUT NOT LIMITED TO "ROAD WORK AHEAD", "ROAD CLOSED AHEAD", "ROAD CLOSED 500 FT", ETC.
- 3. NOT ALL SIGNAGE REQUIRED IS SHOWN ON THESE PLANS. IT IS THE RESPONSIBILITY OF THE CONTRACTOR TO ENSURE THAT SIGNAGE IS PROPERLY INSTALLED.

	USER NAME = TAB	DESIGNED — LRR/MJC	REVISED — -
IEG		DRAWN — TAB	REVISED — -
PH: 309.833.4594 www.imegcorp.com	PLOT SCALE =	CHECKED — MJR/TAB	REVISED — -
tion #184.007637-0014 L RIGHTS RESERVED	PLOT DATE = $01/11/2023$	DATE - 01/11/2023	REVISED — -

SHEET NO. 39 OF 107 SHEETS



ROADWAY - STAGE 6 GRANT STREET FROM WEST LIMITS TO 90+45.84

CONSTRUCTION

- 1. OPEN JOHNSON STREET TO ALL TRAFFIC. NORTH-SOUTH TRAFFIC WILL FLOW AS NORMAL.
- 2. OPEN GRANT STREET EAST OF JOHNSON STREET.
- 3. CONSTRUCT TEMPORARY GRAVEL ACCESS TO NURSING HOME.
- 4. REMOVE EXISTING PAVEMENT AND OTHER ITEMS INDICATED FROM STA. 87+50 (START OF TAPER) TO STA. 90+45.84.
- 5. CONSTRUCT ANY STORM SEWERS LOCATED WITHIN THIS STAGE AREA.
- 6. PERFORM EARTHWORK.
- 7. CONSTRUCT CURB & GUTTER AND PAVEMENT FROM STA. 87+50 TO 90+45.84.
- 8. RELOCATE THE NORTH ENTRANCE TO MCRC OFF OF GRANT STREET.
- 9. CONSTRUCT ENTRANCE TO NURSING HOME.
- 10. WHEN PAVEMENT AND NURSING HOME ENTRANCE HAS CURED AND TRAFFIC CAN ACCESS THEM REMOVAL OF THE PAVEMENT FROM THE WEST PROJECT LIMIT TO 87+50 MAY COMMENCE, INCLUDING REMOVAL OF THE TEMPORARY GRAVEL ACCESS TO THE NURSING HOME.
- 11. REMOVE EXISTING PAVEMENT AND OTHER ITEMS INDICATED FROM THE WEST PROJECT LIMIT TO STA. 87+50.
- 12. CONSTRUCT CURB & GUTTER AND PAVEMENT FROM WEST LIMIT OF PROJECT TO 87+50.
- 13. CONSTRUCT REMAINING DRIVEWAYS IN THIS STAGE AREA.
- 14. CONSTRUCT ANY REMAINING DRIVEWAYS FROM STAGE 3 AND STAGE 4 AREAS THAT COULD NOT BE CONSTRUCTED UNTIL TEMPORARY GRAVEL ACCESS WAS REMOVED.
- 15. SHARED USE PATH AND OTHER ITEMS MAY BE CONSTRUCTED NOW OR IN LATER STAGES.
- 16. OPEN JOHNSON STREET TO ALL TRAFFIC INCLUDING GRANT STREET TO

ROADWAY - STAGE 6 GRANT STREET FROM WEST LIMITS TO 90+45.84

TRAFFIC

- 1. 2-WAY, 2-LANE TRAFFIC SHALL BE MAINTAINED OUTSIDE OF THIS STAGING AREA AT ALL TIMES.
- 2. UPDATE DETOUR SIGNAGE AT JOHNSON / CHINA ROAD, JOHNSON / ROAD 1050 NORTH, MAPLE AVE. / ROAD 1050 NORTH, MAPLE AVE. / GRANT, AND GRANT / JOHNSON ERECTED DURING PREVIOUS STAGES.
- 3. UPDATE DETOUR SIGNAGE ON WARD STREET AND RANDOLPH STREET AT JEFFERSON & WASHINGTON STREETS, AND OTHER SIGNAGE AS REQUIRED.
- 4. TRAFFIC WILL FLOW NORTH-SOUTH THE ENTIRE LENGTH OF JOHNSON FOR THE FIRST TIME SINCE CONSTRUCTION STARTED.
- 5. McARTHUR SCHOOL WILL BE ACCESSED FROM JOHNSON STREET AND GRANT STREET AS PER NORMAL OPERATIONS.
- 6. THE HIGH SCHOOL WILL BE ACCESSED FROM JOHNSON STREET (BOTH ENTRANCES OPEN), AND FROM MAPLE AVENUE AS PER NORMAL OPERATIONS.
- 7. THE NEW MIDDLE SCHOOL WILL BE ACCESSED FROM JOHNSON STREET (BOTH ENTRANCES OPEN) AS PER NORMAL OPERATIONS.
- 8. MCRC WILL BE ACCESS VIA THEIR NEW ENTRANCE ON JOHNSON STREET AS PER NEW NORMAL OPERATIONS.
- CONSTRUCT IMPROVEMENTS IN THIS STAGE AREA WHILE CLOSING THIS PORTION OF GRANT STREET TO ALL TRAFFIC.

DETOUR SIGNAGE - STAGE 6

GRANT STREET / JOHNSON STREET (WEST BOUND)

- "GRANT STREET CLOSED" 2. "WEST GRANT STREET DETOUR" (RIGHT TURN
- WASHINGTON STREET / JOHNSON STREET (NORTH BOUND) 1. "WEST GRANT STREET DETOUR" (LEFT TURN ARROW)

WASHINGTON STREET / WARD STREET (WEST BOUND)

1. "WEST GRANT STREET DETOUR" (LEFT TURN ARROW)

WARD STREET / GRANT STREET (EAST BOUND) "JOHNSON / GRANT INTERSECTION CLOSED"

- 2. "HIGH SCHOOL, MIDDLE SCHOOL, McARTHUR SCHOOL, SOUTH JOHNSON STREET" (LEFT TURN
- 3. "HOSPITAL" (LEFT TURN ARROW)

WARD STREET / GRANT STREET (NORTH BOUND)

- "JOHNSON / GRANT INTERSECTION CLOSED"
- 2. "HIGH SCHOOL, MIDDLE SCHOOL, McARTHUR SCHOOL, SOUTH JOHNSON STREET STRAIGHT AHEAD"
- 3. "HOSPITAL STRAIGHT AHEAD"

WARD STREET / GRANT STREET (SOUTH BOUND)

"JOHNSON / GRANT INTERSECTION CLOSED"

WARD STREET / JEFFERSON STREET (NORTH BOUND)

- 1. "HIGH SCHOOL, MIDDLE SCHOOL, McARTHUR SCHOOL, SOUTH JOHNSON STREET" (RIGHT TURN
- 2. "HOSPITAL" (RIGHT TURN ARROW)

WARD STREET / JEFFERSON STREET (SOUTH BOUND)

- 1. "JOHNSON / GRANT INTERSECTION CLOSED" 2. "HIGH SCHOOL, MIDDLE SCHOOL, McARTHUR SCHOOL, SOUTH JOHNSON STREET" (LEFT TURN
- ARROW) 3. "HOSPITAL" (LEFT TURN ARROW)

JEFFERSON STREET / JOHNSON STREET (EAST BOUND)

- 1. "HIGH SCHOOL, MIDDLE SCHOOL, McARTHUR SCHOOL, SOUTH JOHNSON STREET" (RIGHT TURN
- 2. "HOSPITAL" (RIGHT TURN ARROW)

SCALE:

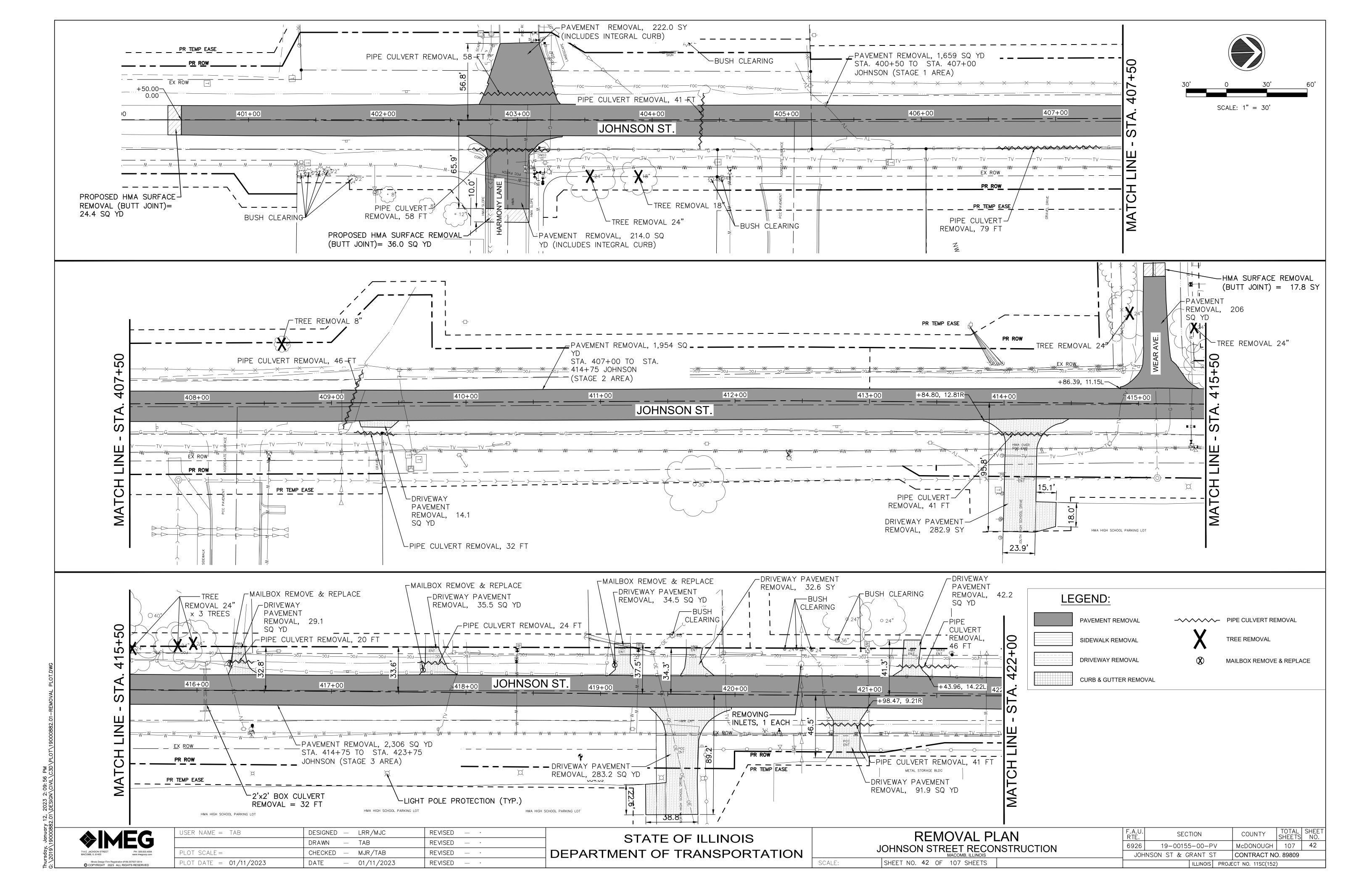
JOHNSON STREET / WASHINGTON STREET (SOUTH BOUND)

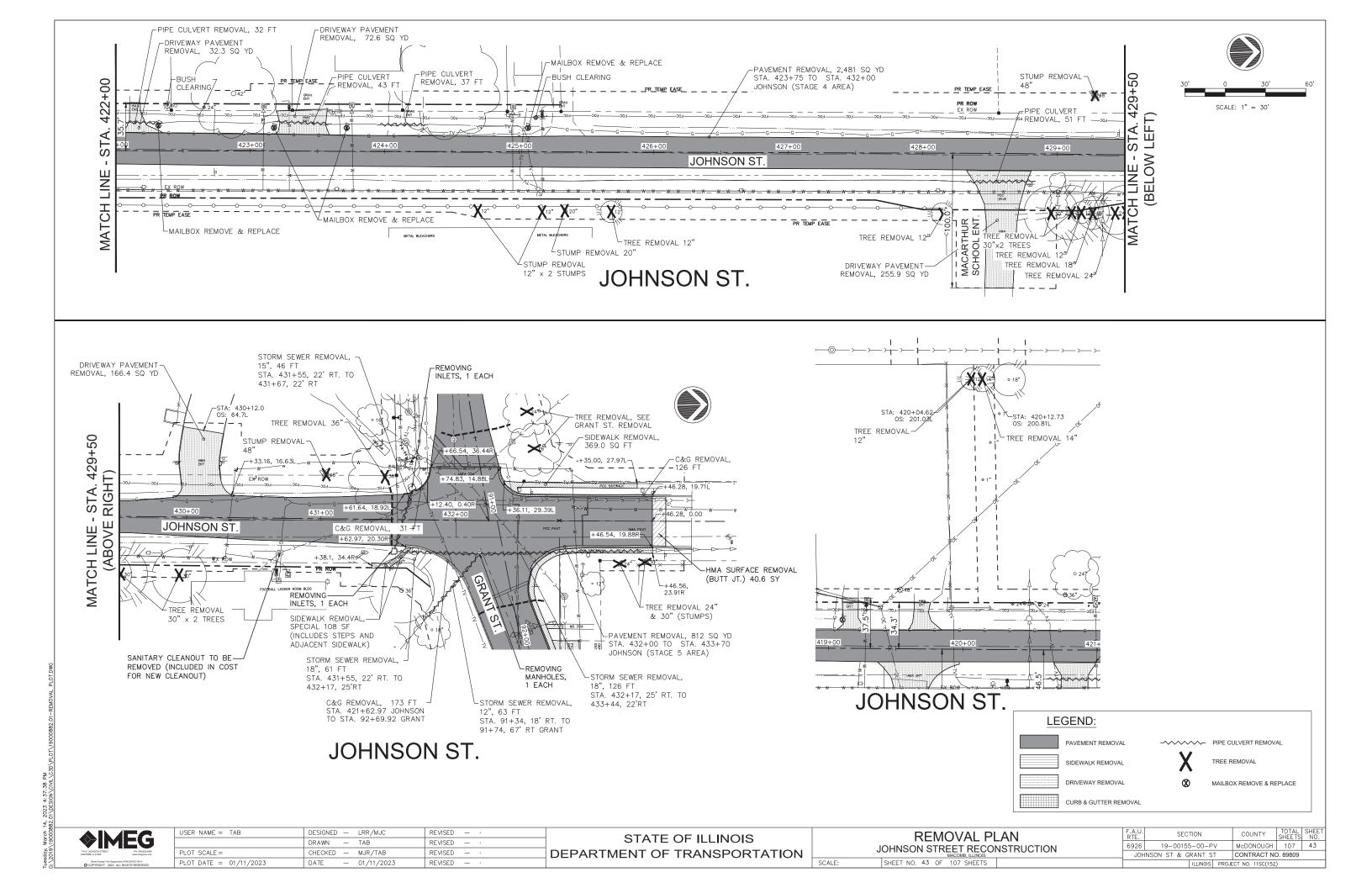
- 1. "JOHNSON / GRANT INTERSECTION CLOSED"
- 2. "WEST GRANT STREET DETOUR" (RIGHT TURN ARROW)

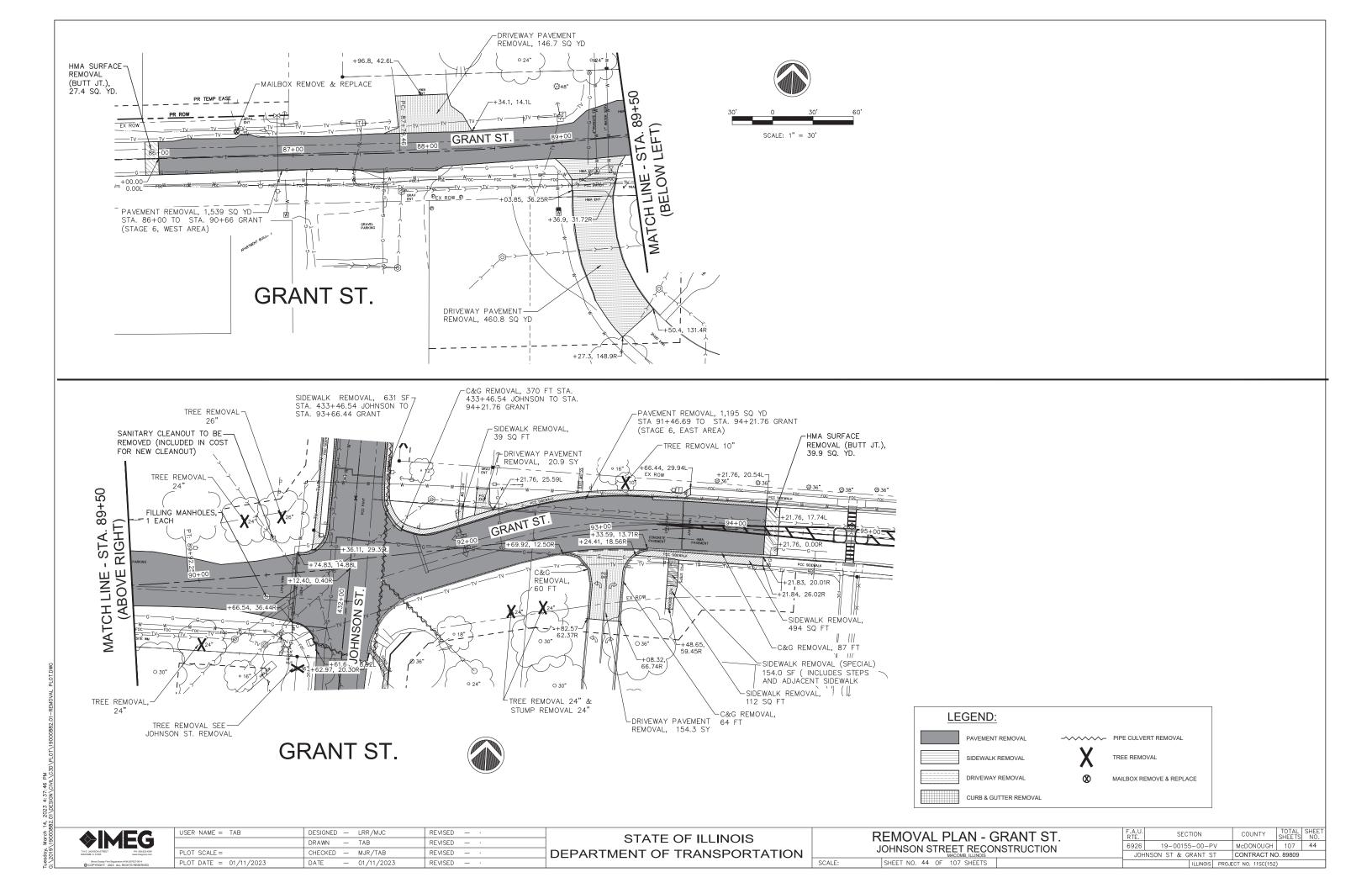
TRAFFIC CONTROL AND PROTECTION:

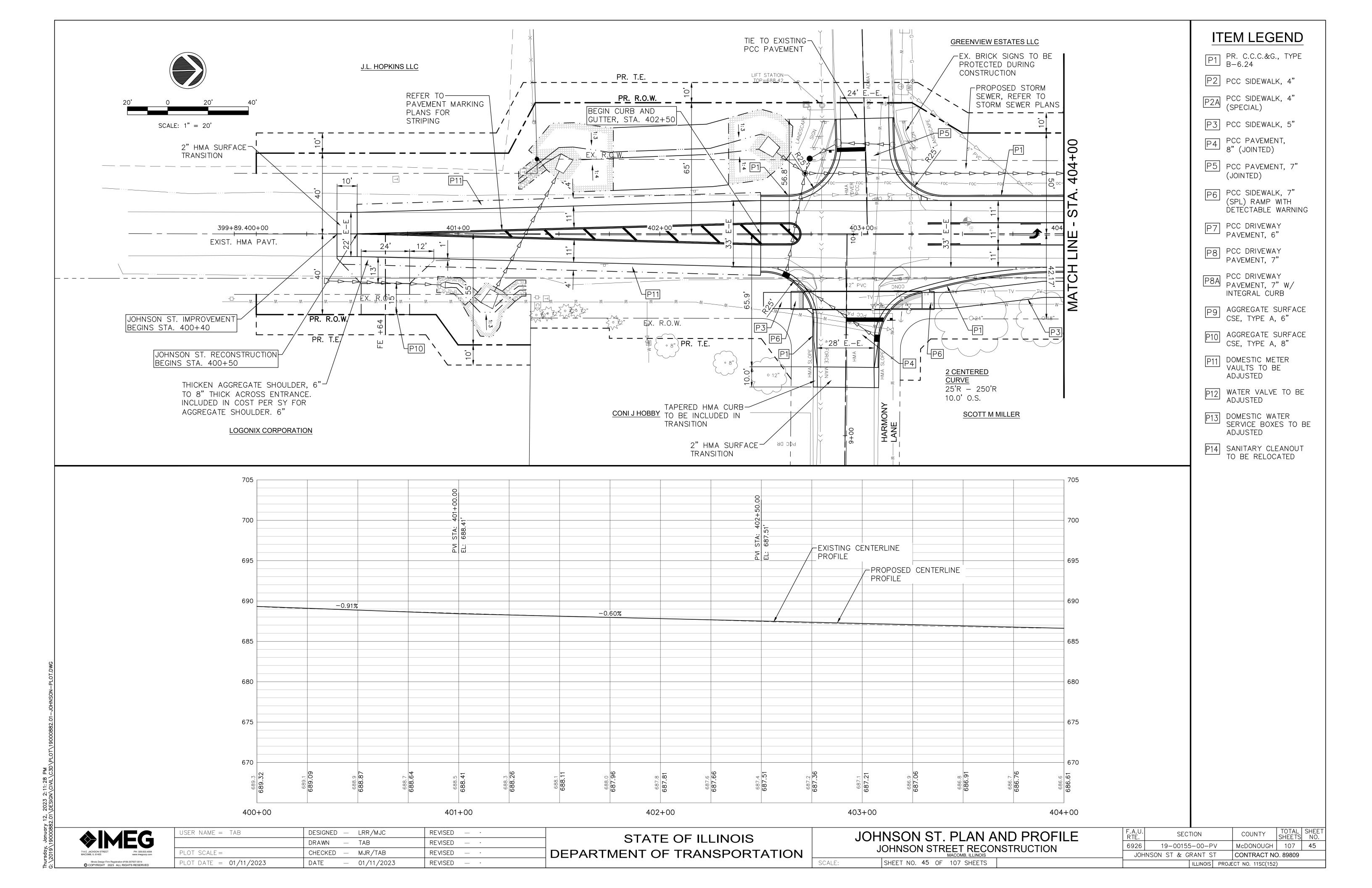
- 1. REFER TO IDOT TRAFFIC CONTROL STANDARDS: 701001-02, 701006-05, 701301-04, 701501-06, 701901-08, BLR 21-9, BLR 22-7.
- 2. ERECT SIGNAGE AS PER THE MUTCD INCLUDING, BUT NOT LIMITED TO "ROAD WORK AHEAD", "ROAD CLOSED AHEAD", "ROAD CLOSED 500 FT", ETC.
- 3. NOT ALL SIGNAGE REQUIRED IS SHOWN ON THESE PLANS. IT IS THE RESPONSIBILITY OF THE CONTRACTOR TO ENSURE THAT SIGNAGE IS PROPERLY INSTALLED.

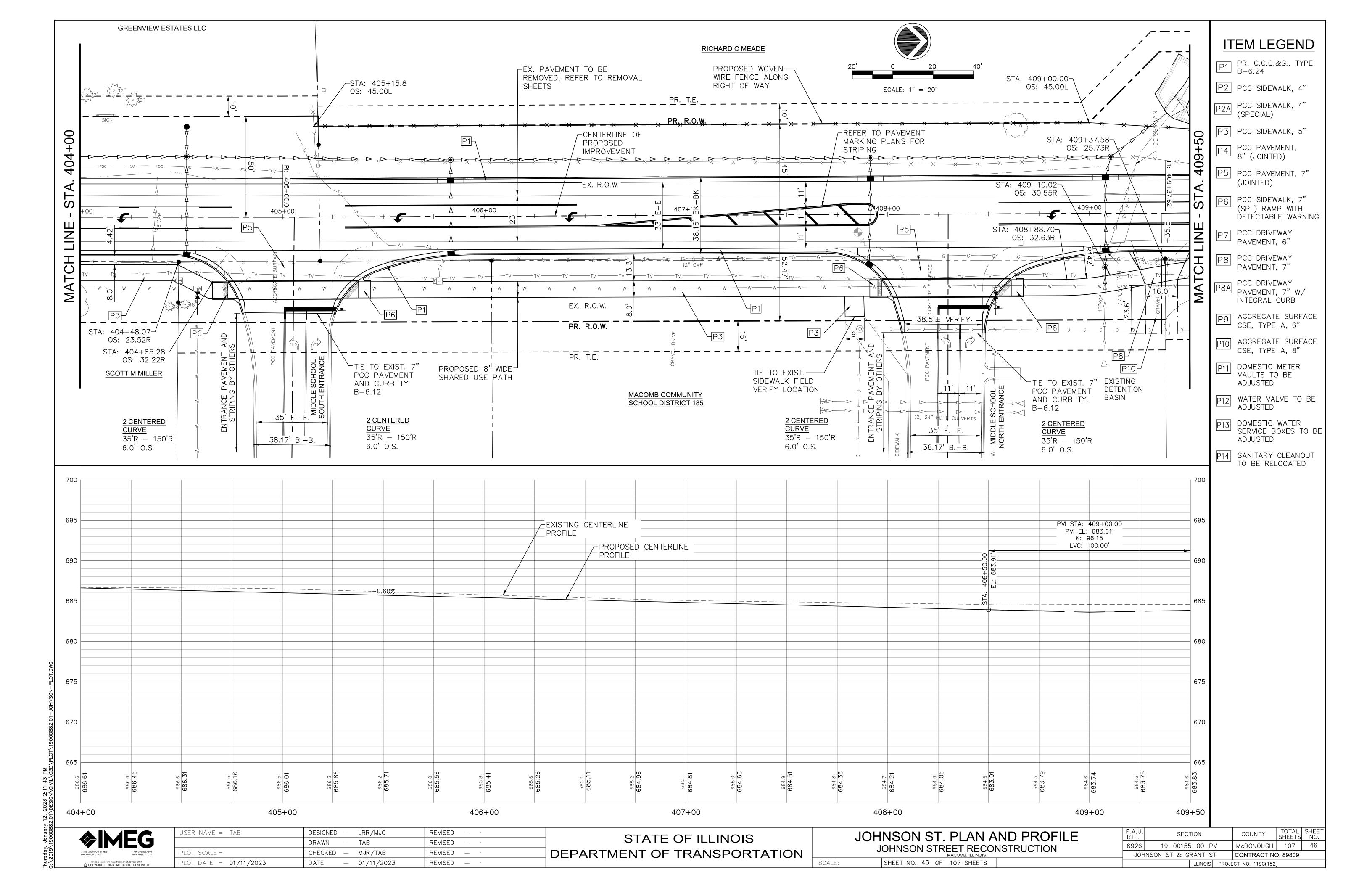
USER NAME = TAB	DESIGNED — LRR/MJC	REVISED - ·
	DRAWN — TAB	REVISED - ·
PLOT SCALE =	CHECKED — MJR/TAB	REVISED - ·
PLOT DATE = $01/11/2023$	DATE - 01/11/2023	REVISED - ·

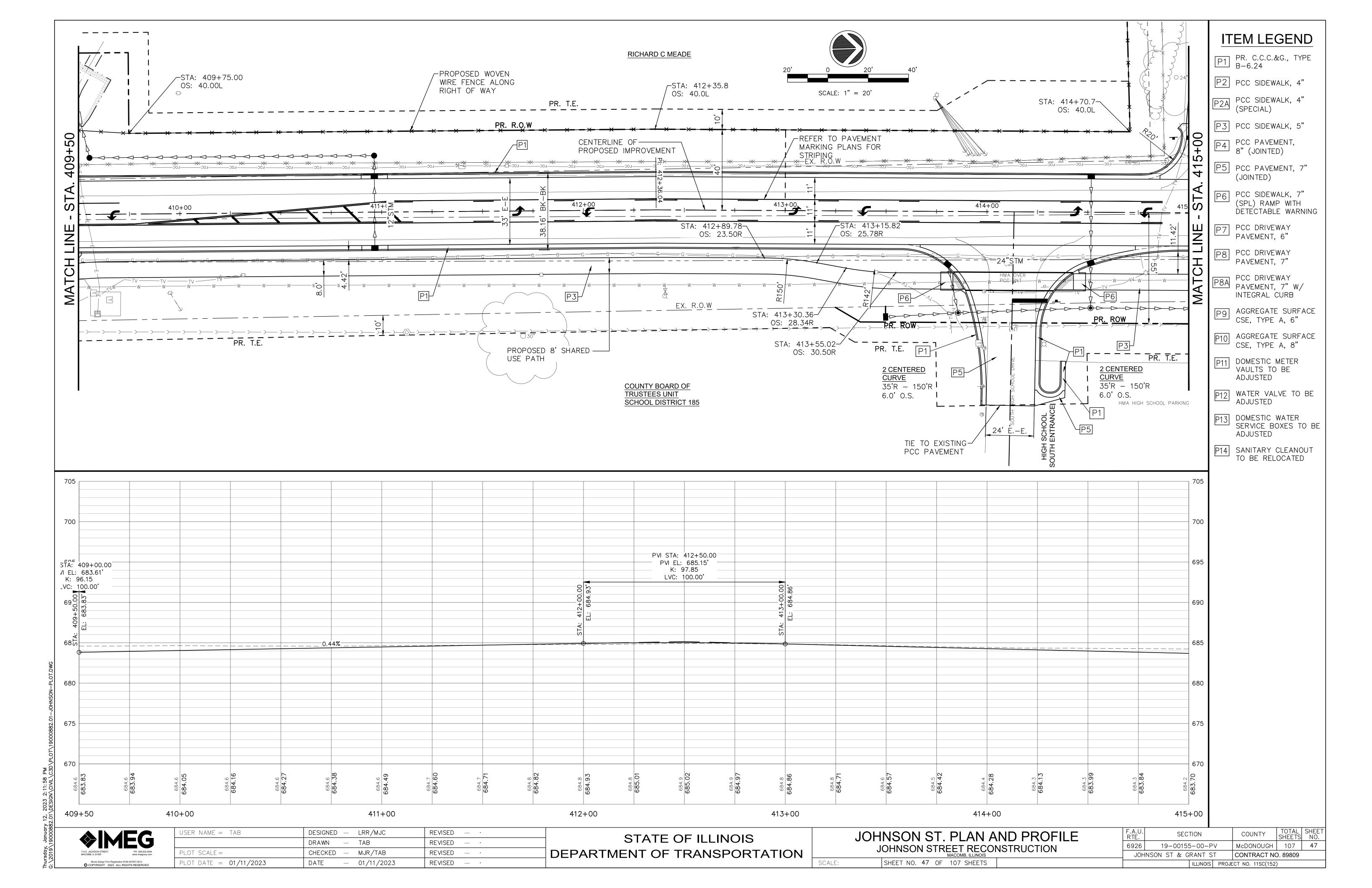


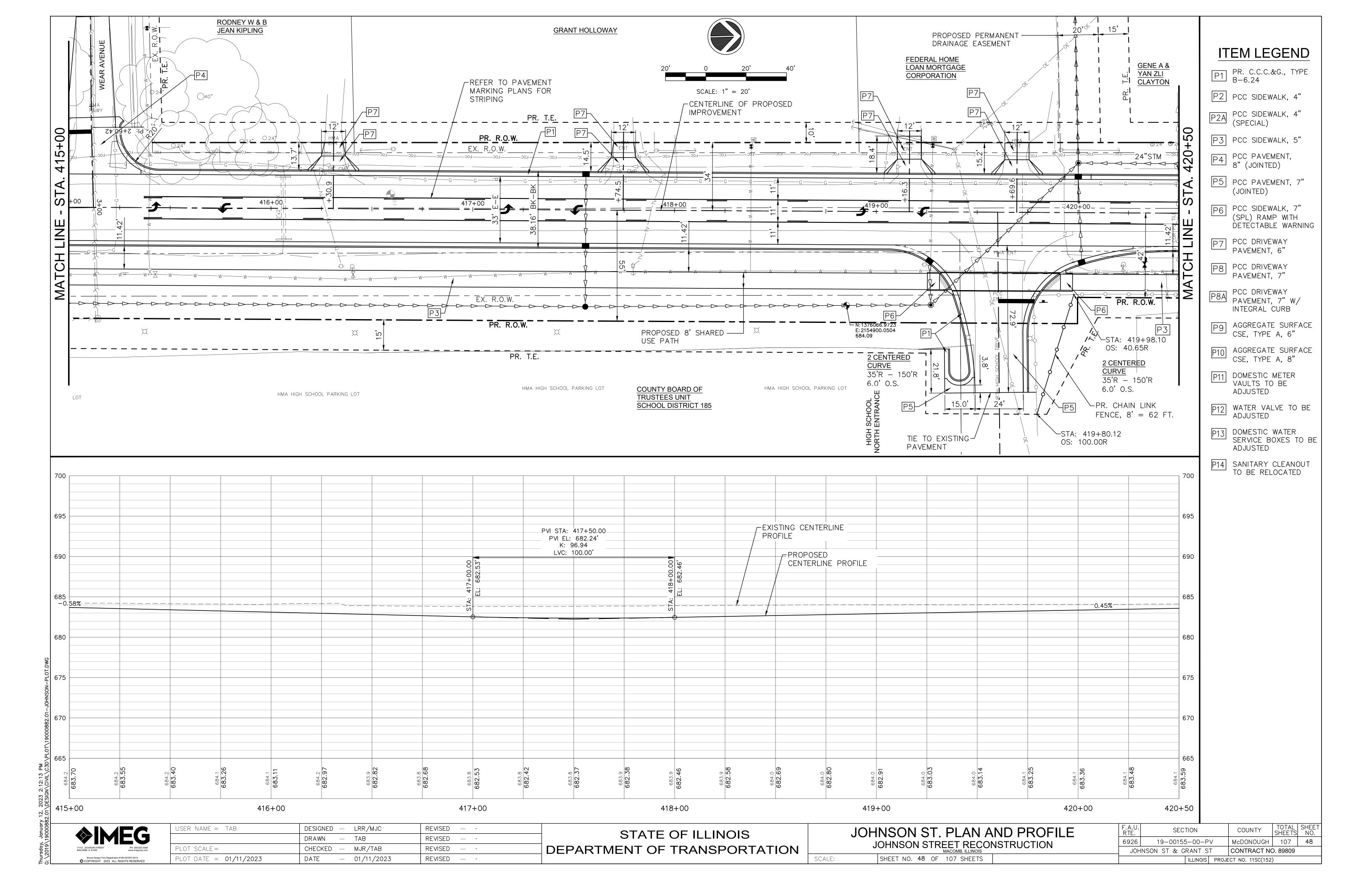





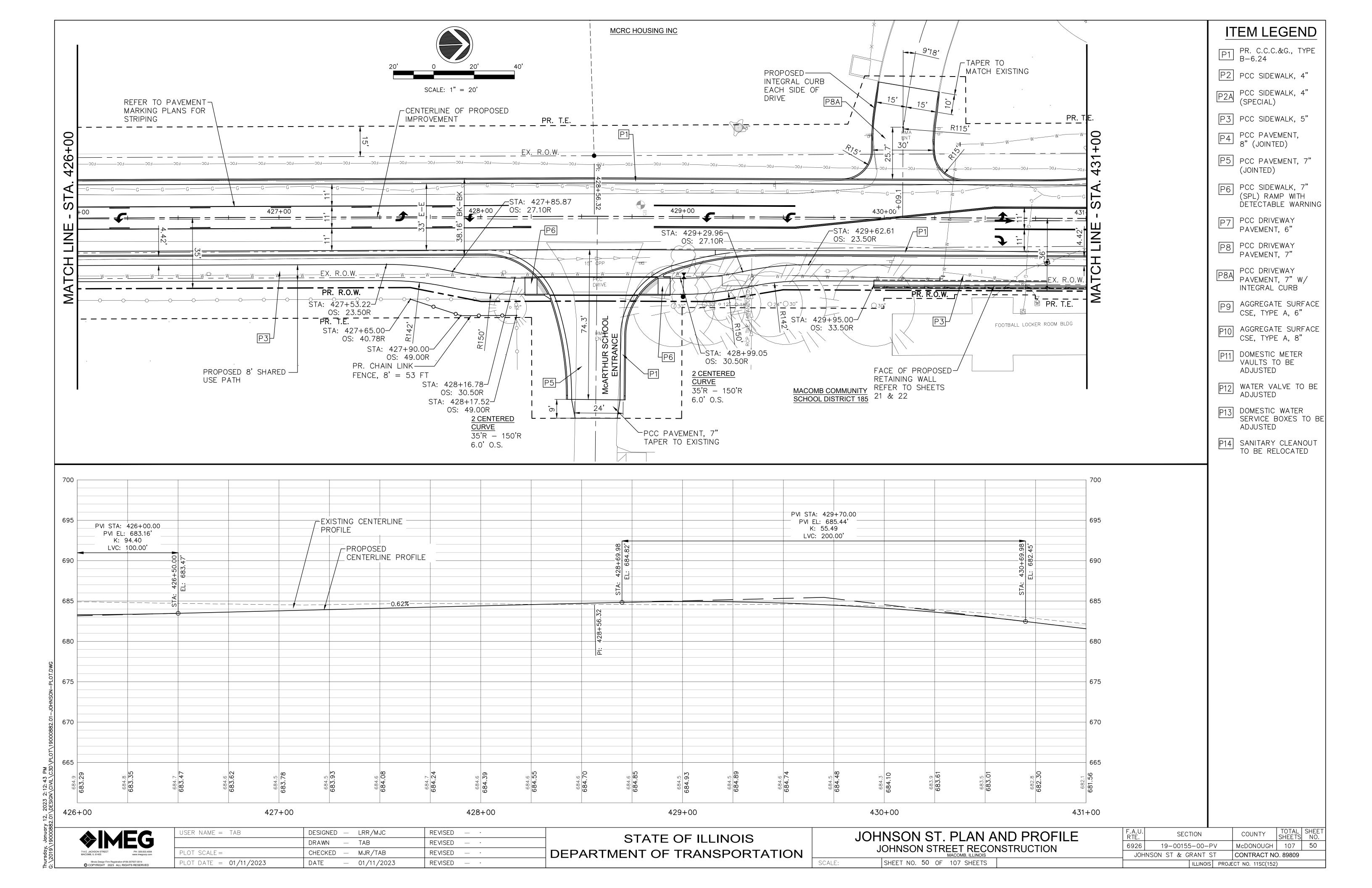


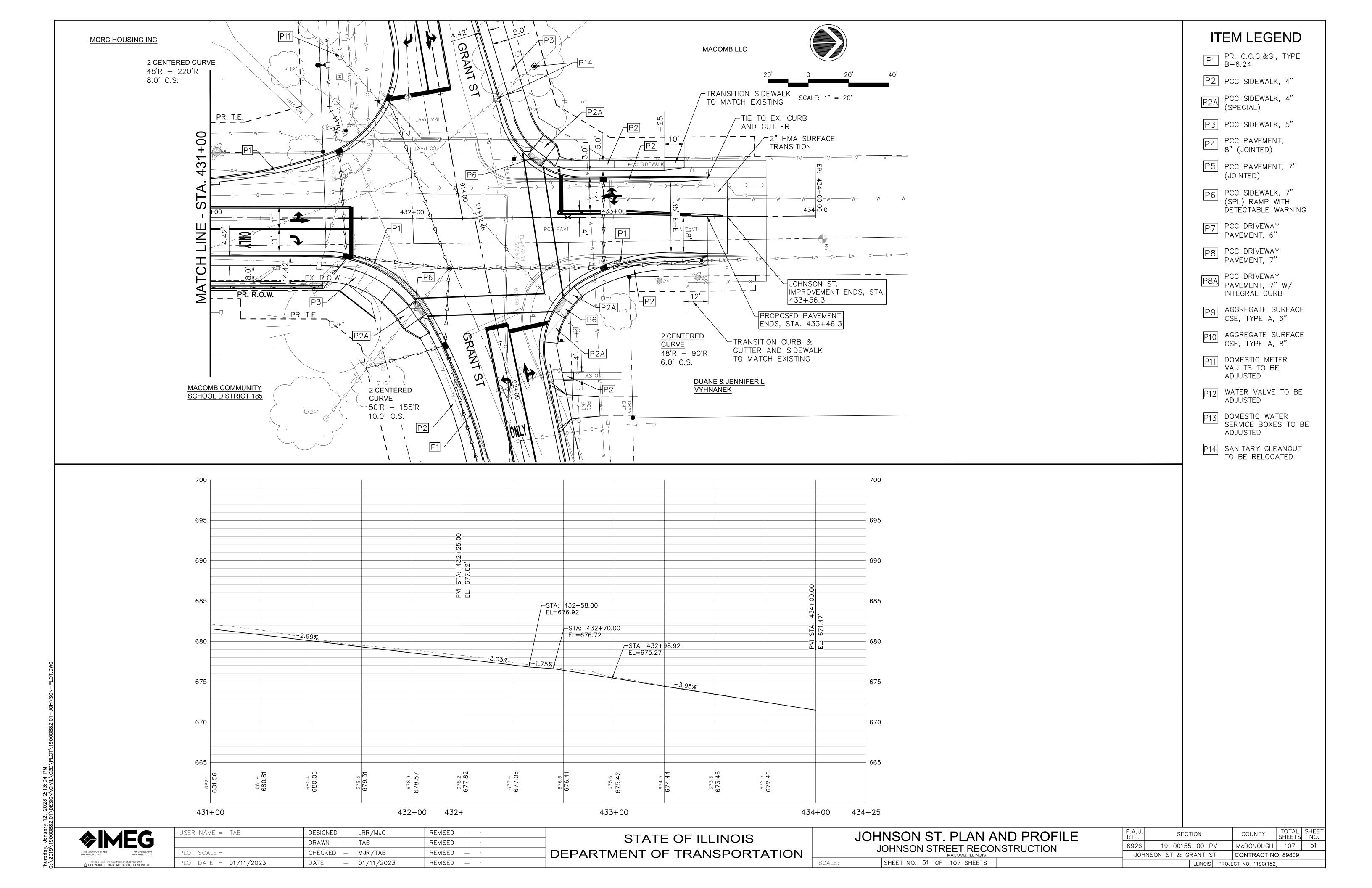


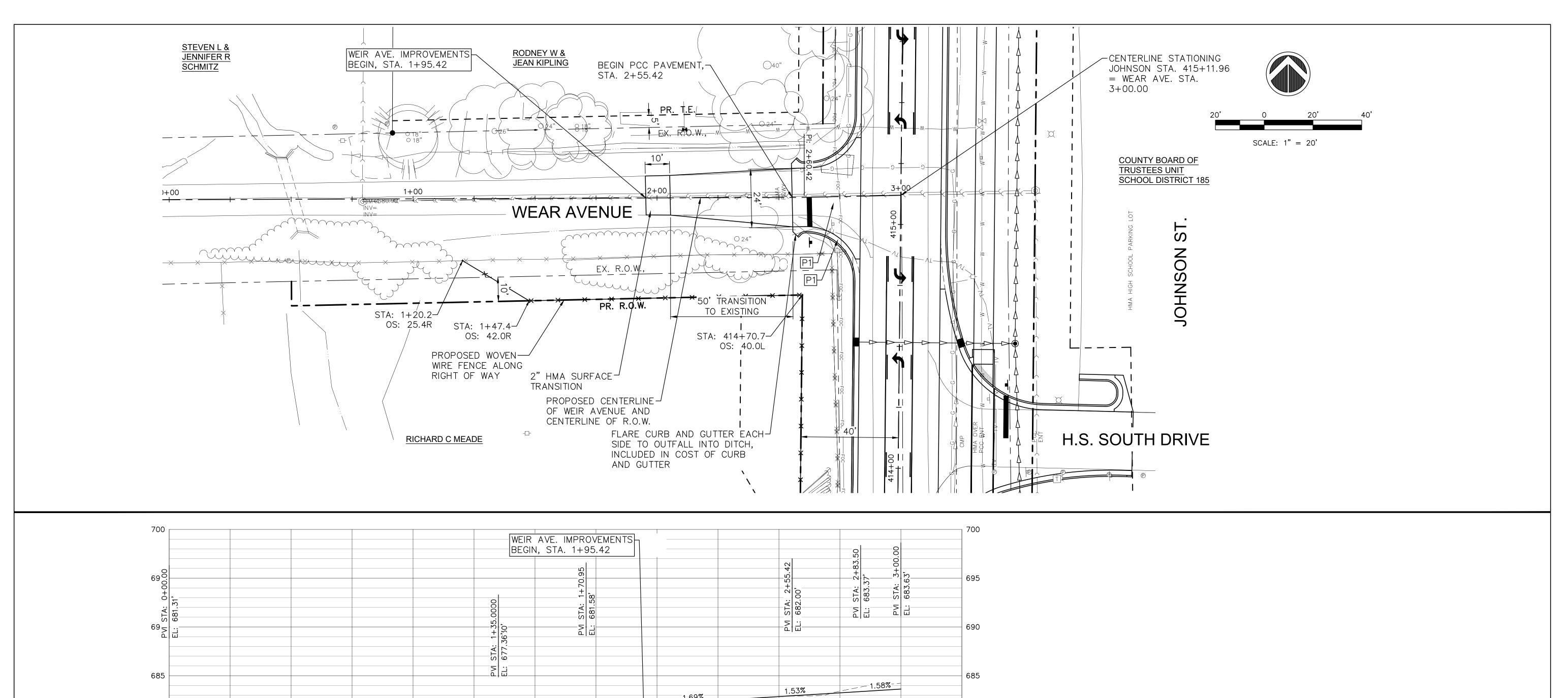


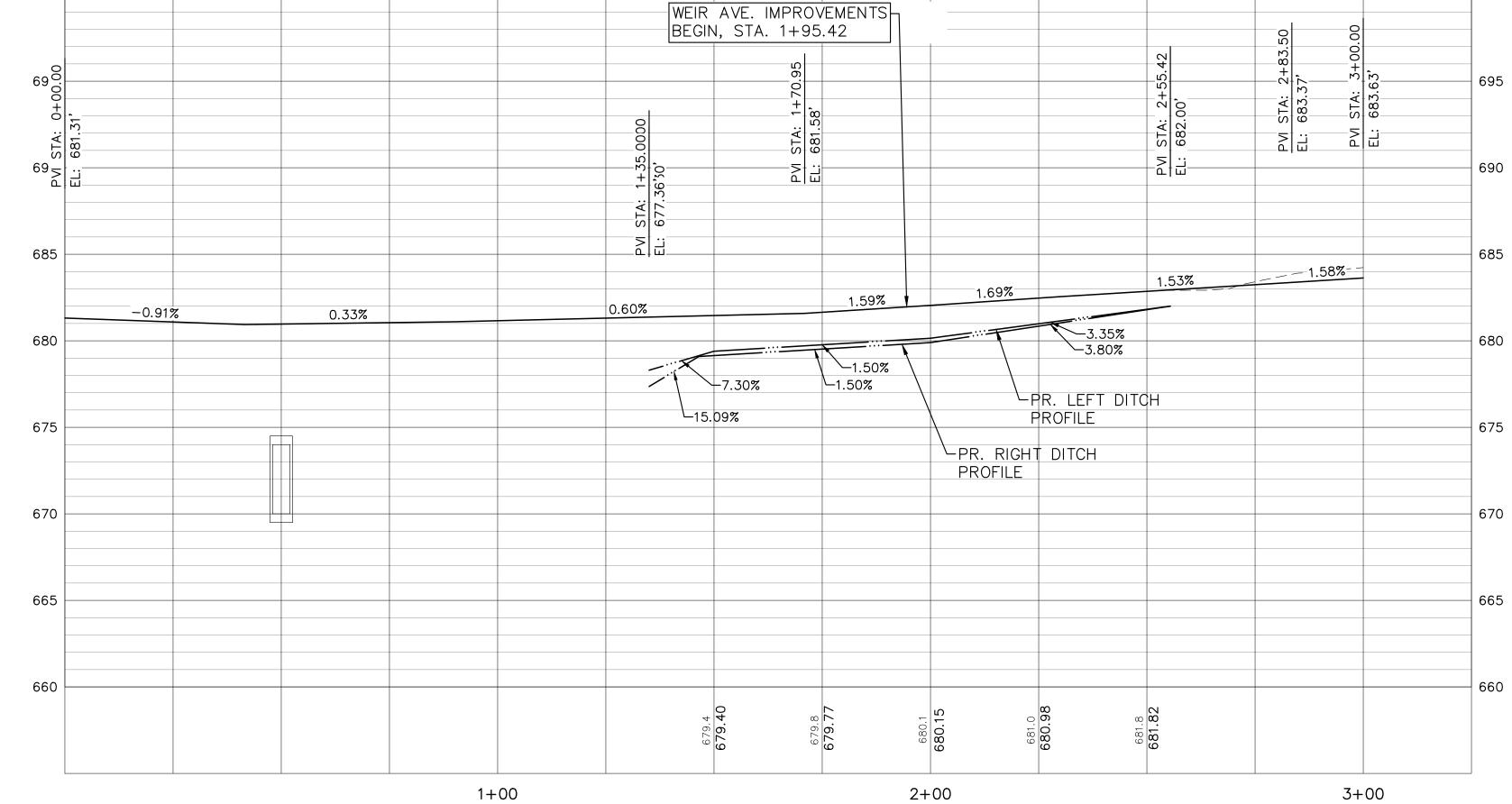












714 E. JACKSON STREET
MACOMB, IL 61455

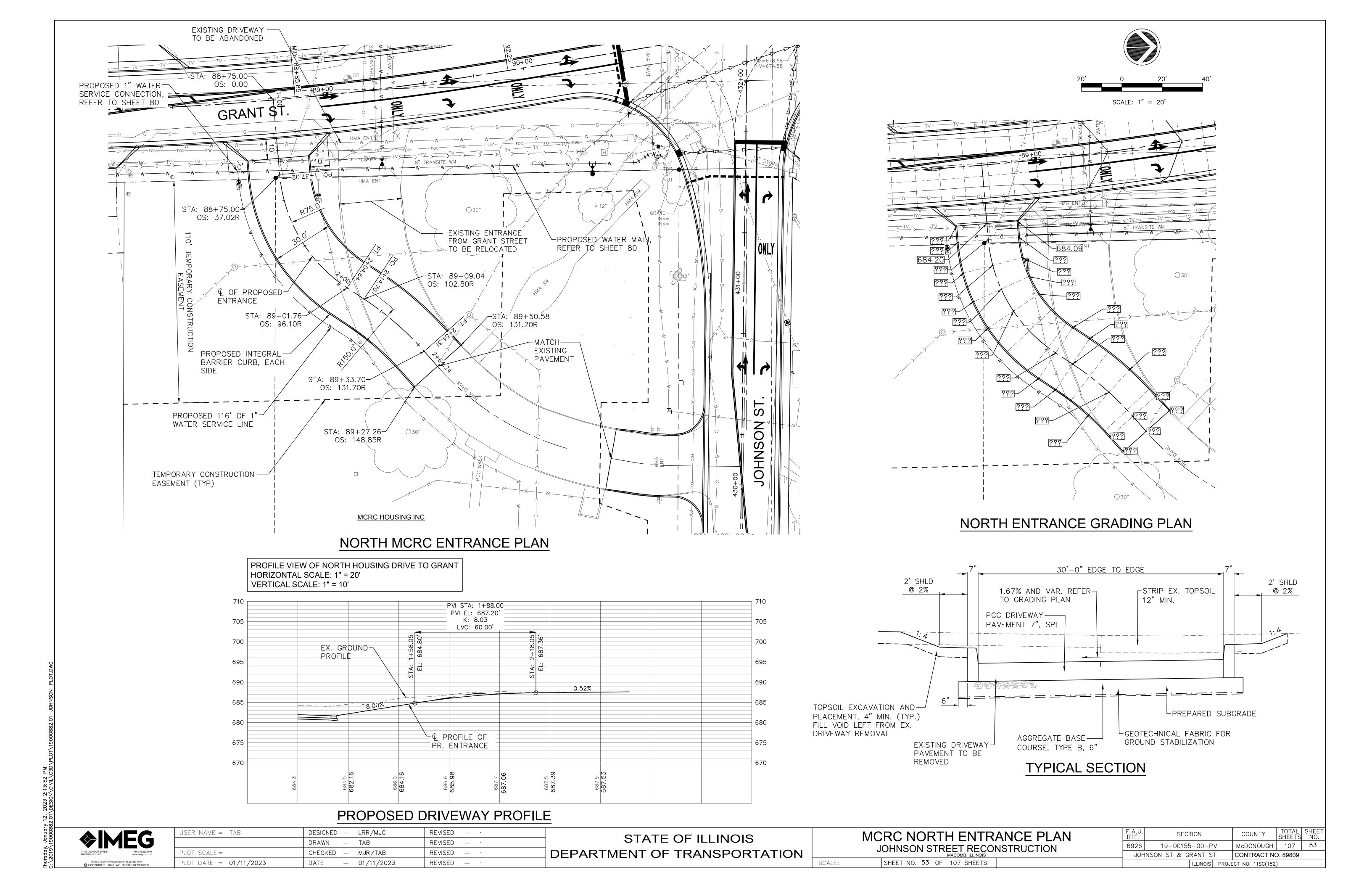
PH: 309.833.4594
www.lmsgcorp.com

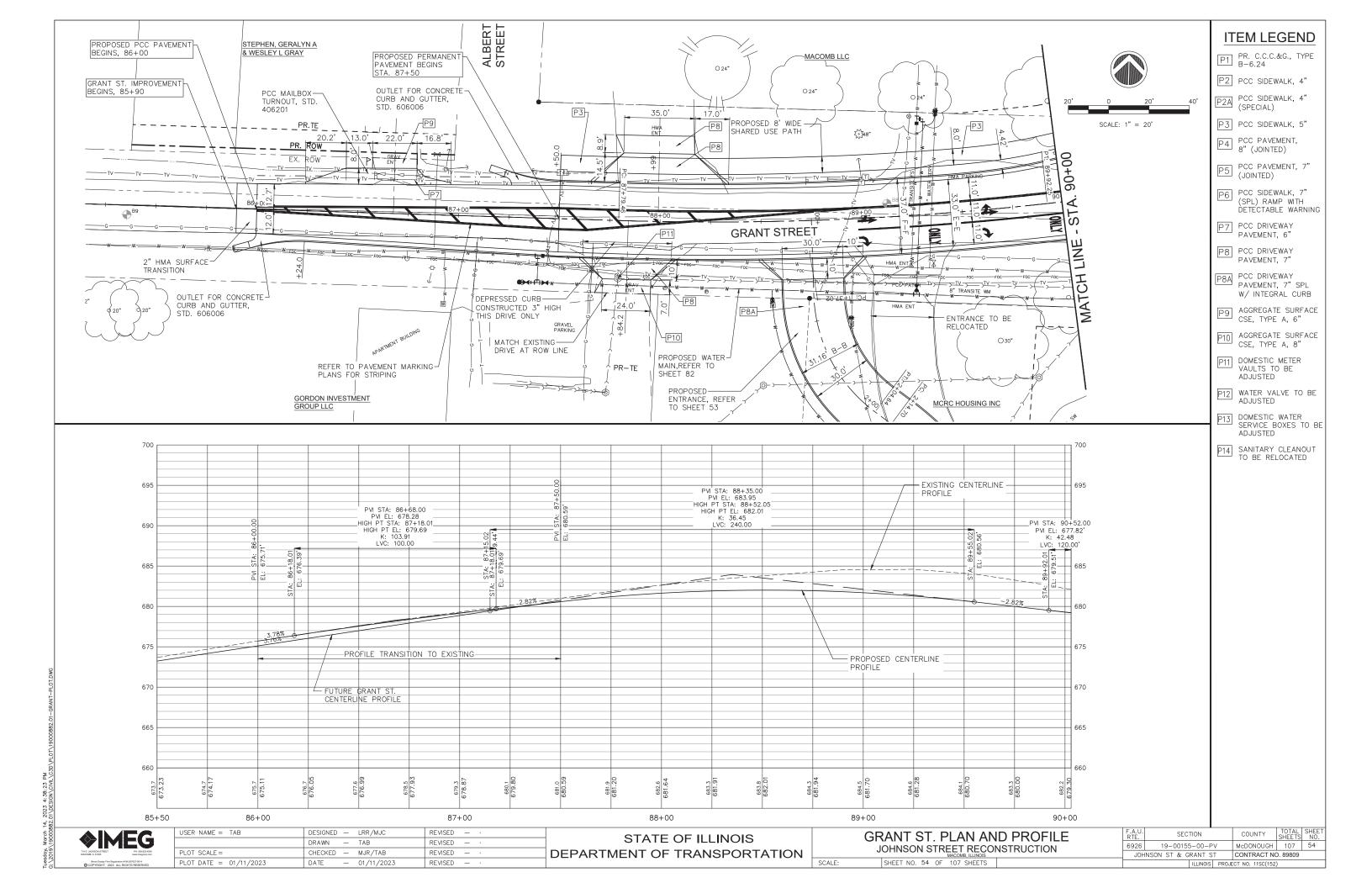
USER NAME = TAB	DESIGNED -		LRR/MJC	REVISED — -
	DRAWN -	_	TAB	REVISED — -
PLOT SCALE =	CHECKED -	_	MJR/TAB	REVISED — -
PLOT DATE = $01/11/2023$	DATE -	_	01/11/2023	REVISED — -

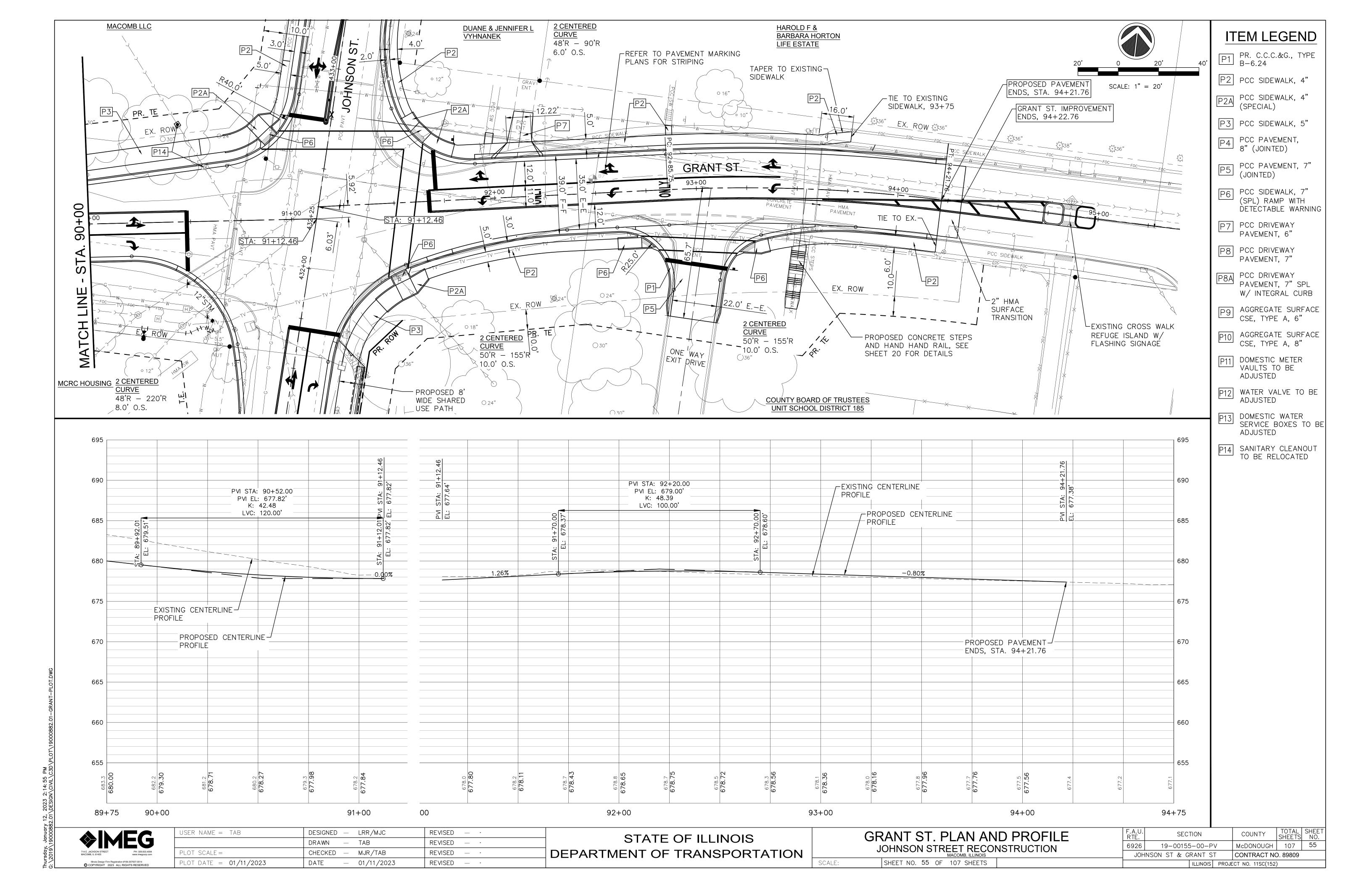
STATE OF ILLINOIS
DEPARTMENT OF TRANSPORTATION

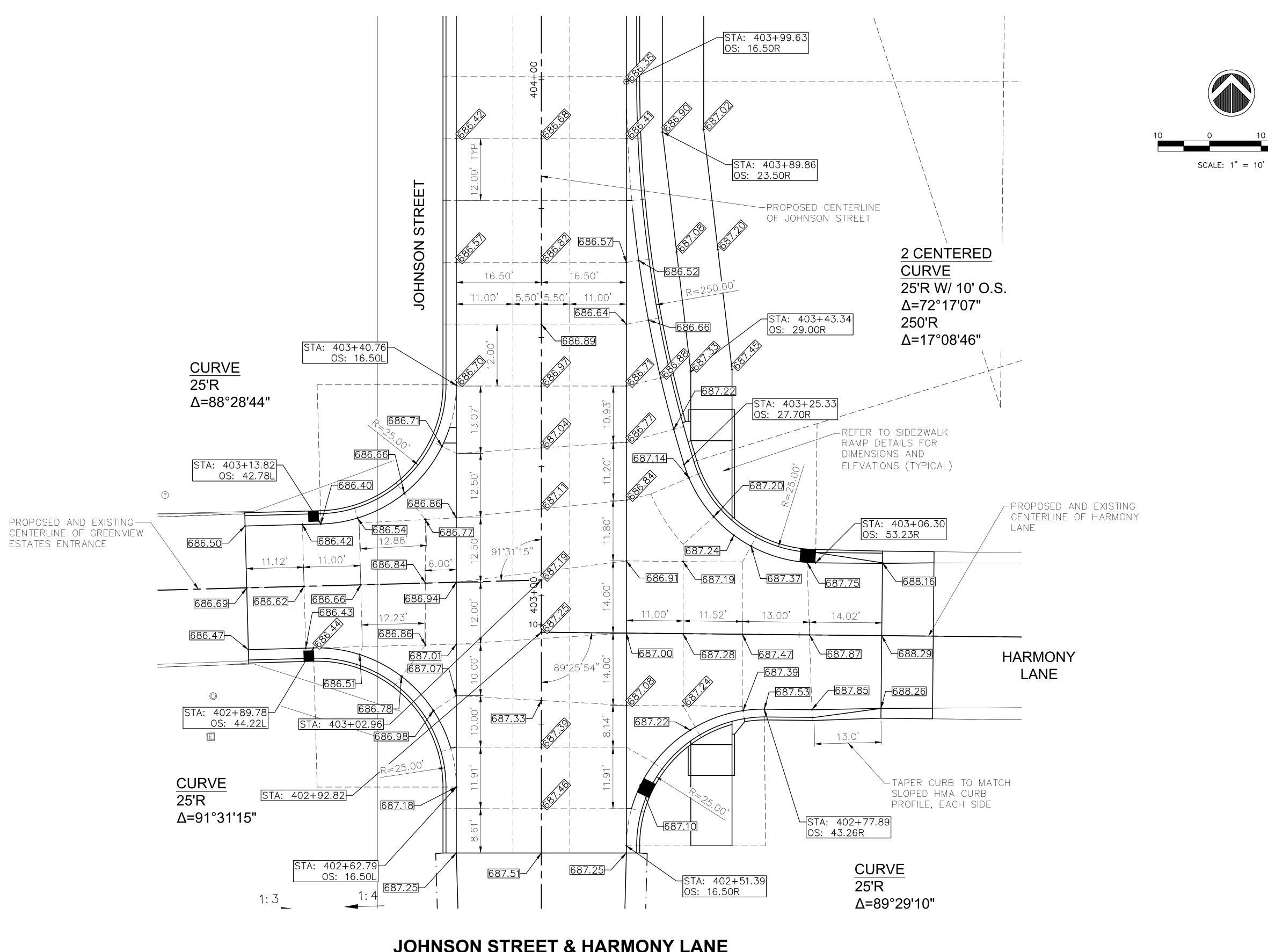
WI	EIR AVE	. P	LAN	AN	D PROFILE			
JOHNSON STREET RECONSTRUCTION								
SCALE:	SHEET NO. 52	OF	107 SHE	ETS				

RTE.	SECTION	COUNTY	SHEETS	
6926	19-00155-00-PV	McDONOUGH	107	
JO⊢	INSON ST & GRANT ST	CONTRACT NO	D. 89809	
	ILLINOIS PROJE	ECT NO. 11SC(152)	









JOHNSON STREET & HARMONY LANE INTERSECTION DETAIL

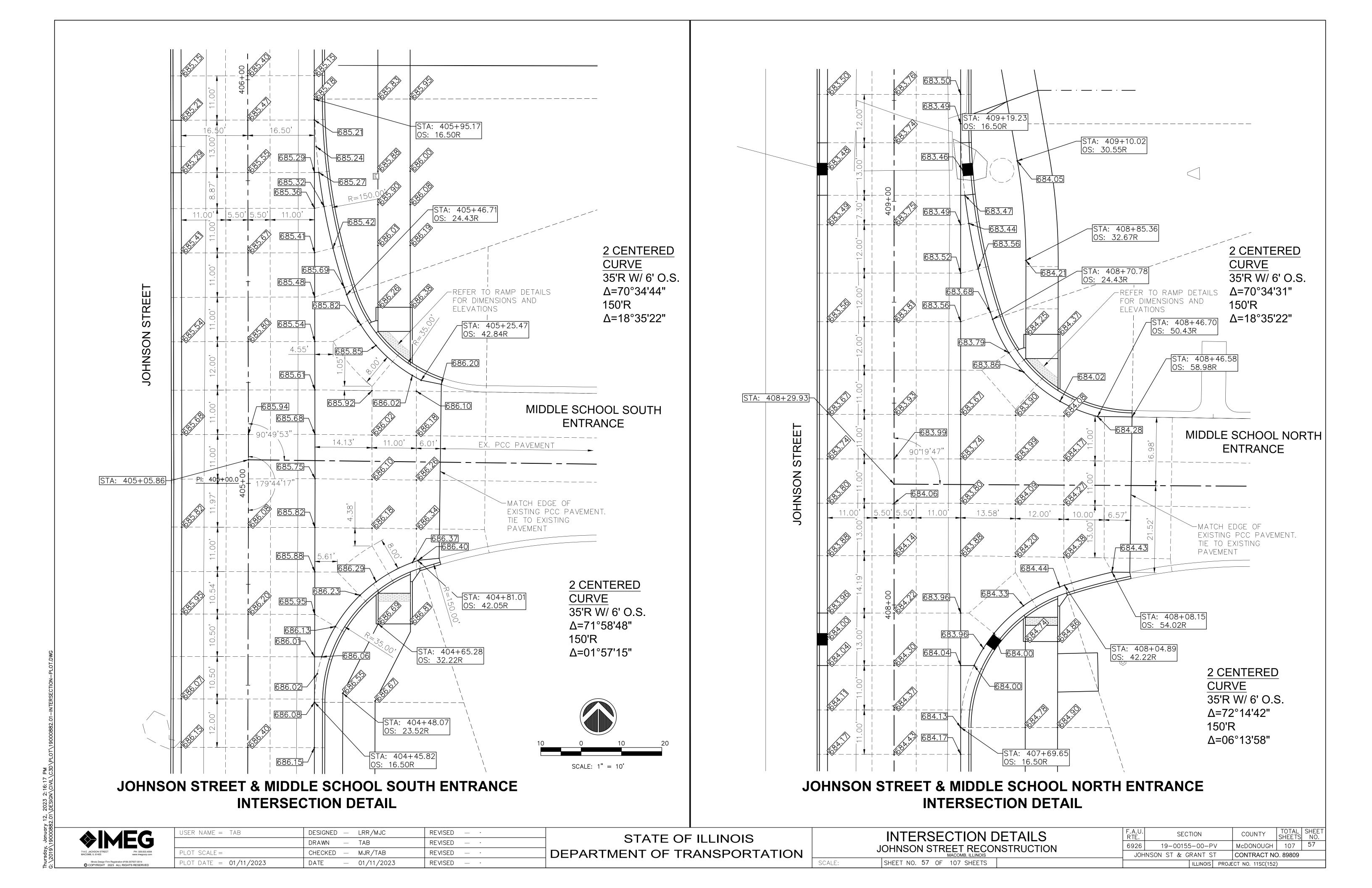
	EG
714 E. JACKSON STREET MACOMB, IL 61455	PH: 309.833.4594 www.imegcorp.com
Illinois Design Firm Registratio	

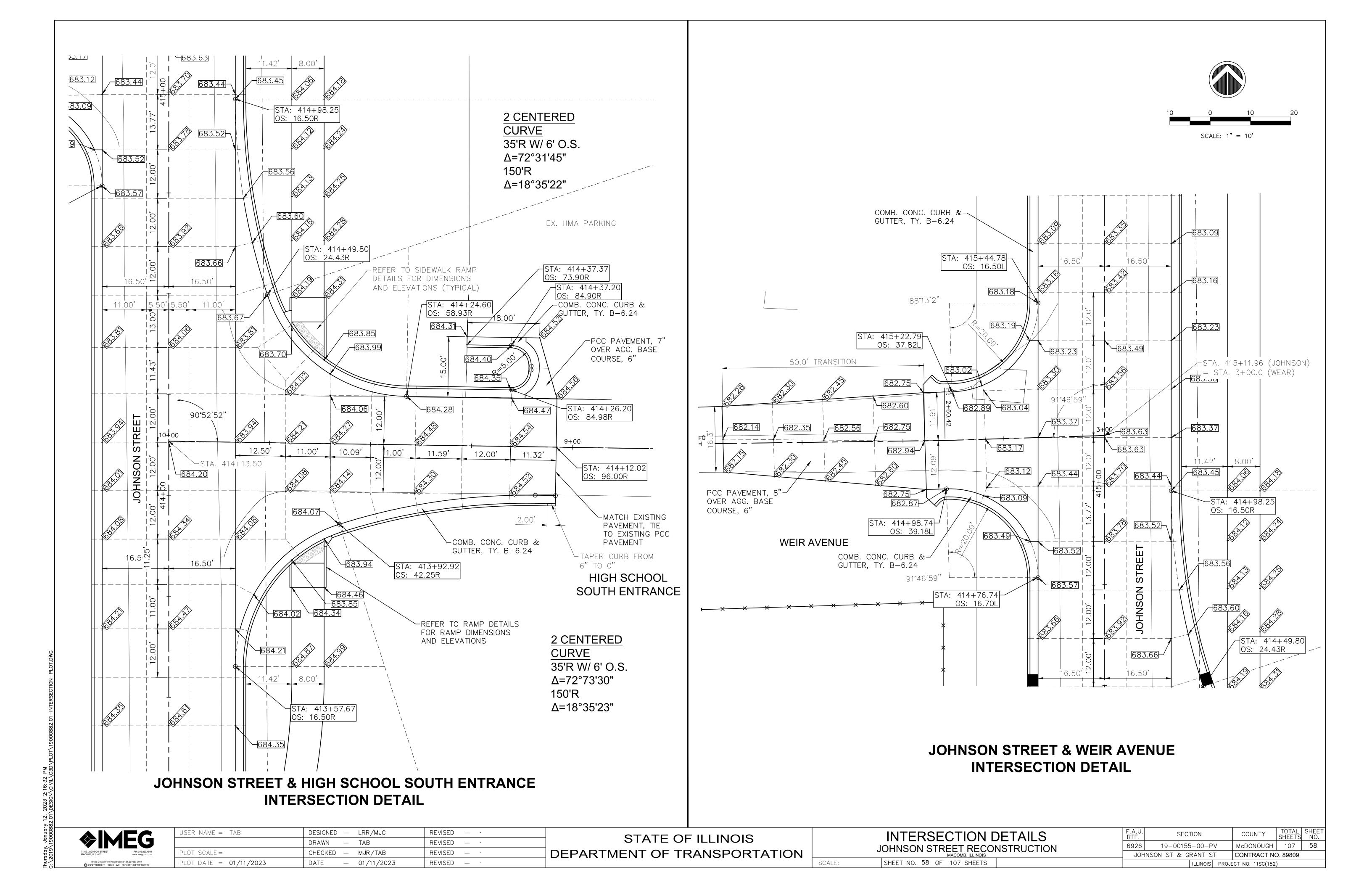
USER NAME = TAB	DESIGNED — LRR/MJC	REVISED — -
	DRAWN — TAB	REVISED - ·
PLOT SCALE =	CHECKED — MJR/TAB	REVISED — -
PLOT DATE = 01/11/2023	DATE - 01/11/2023	REVISED

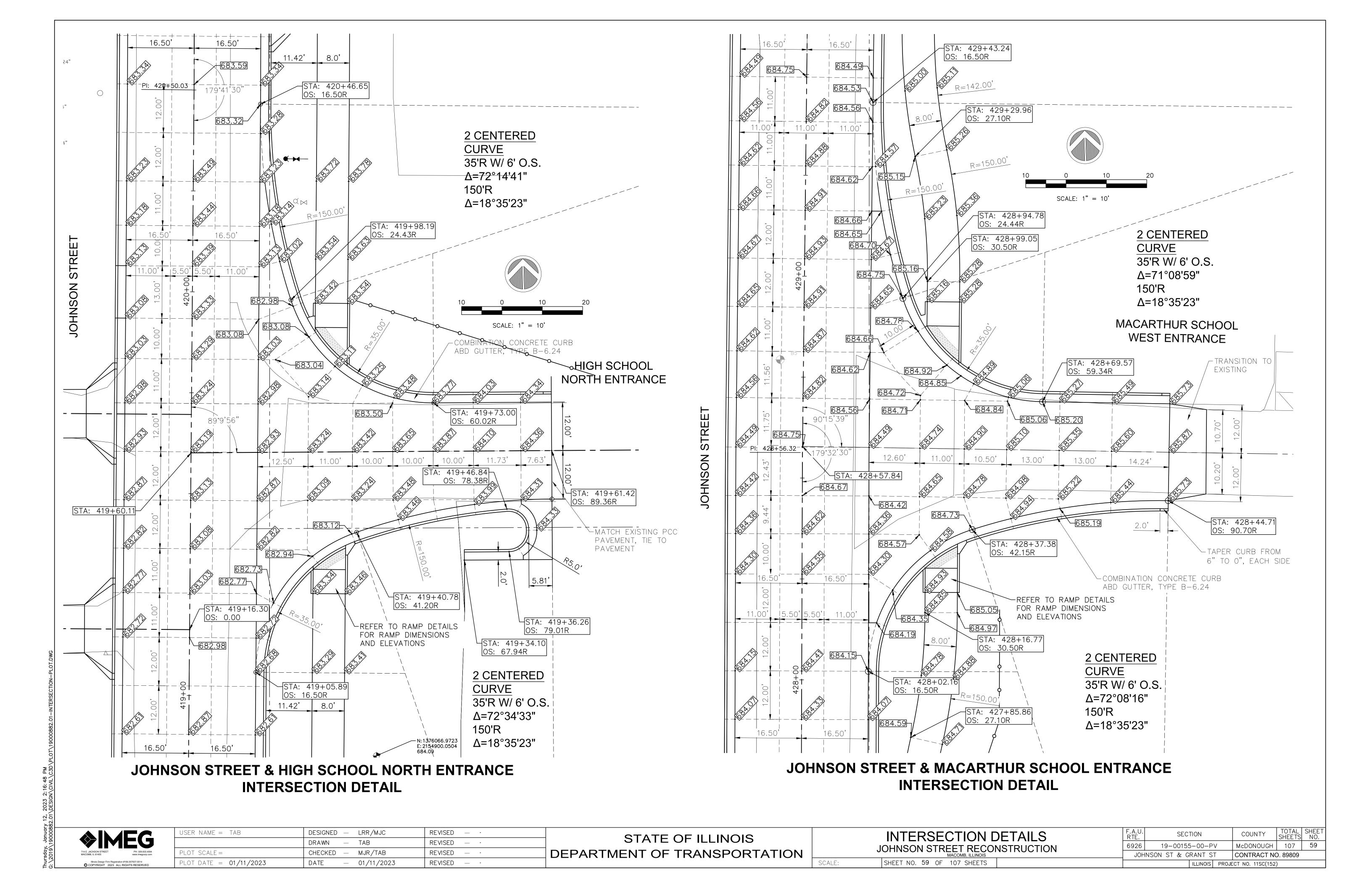
STATE OF ILLINOIS
DEPARTMENT OF TRANSPORTATION

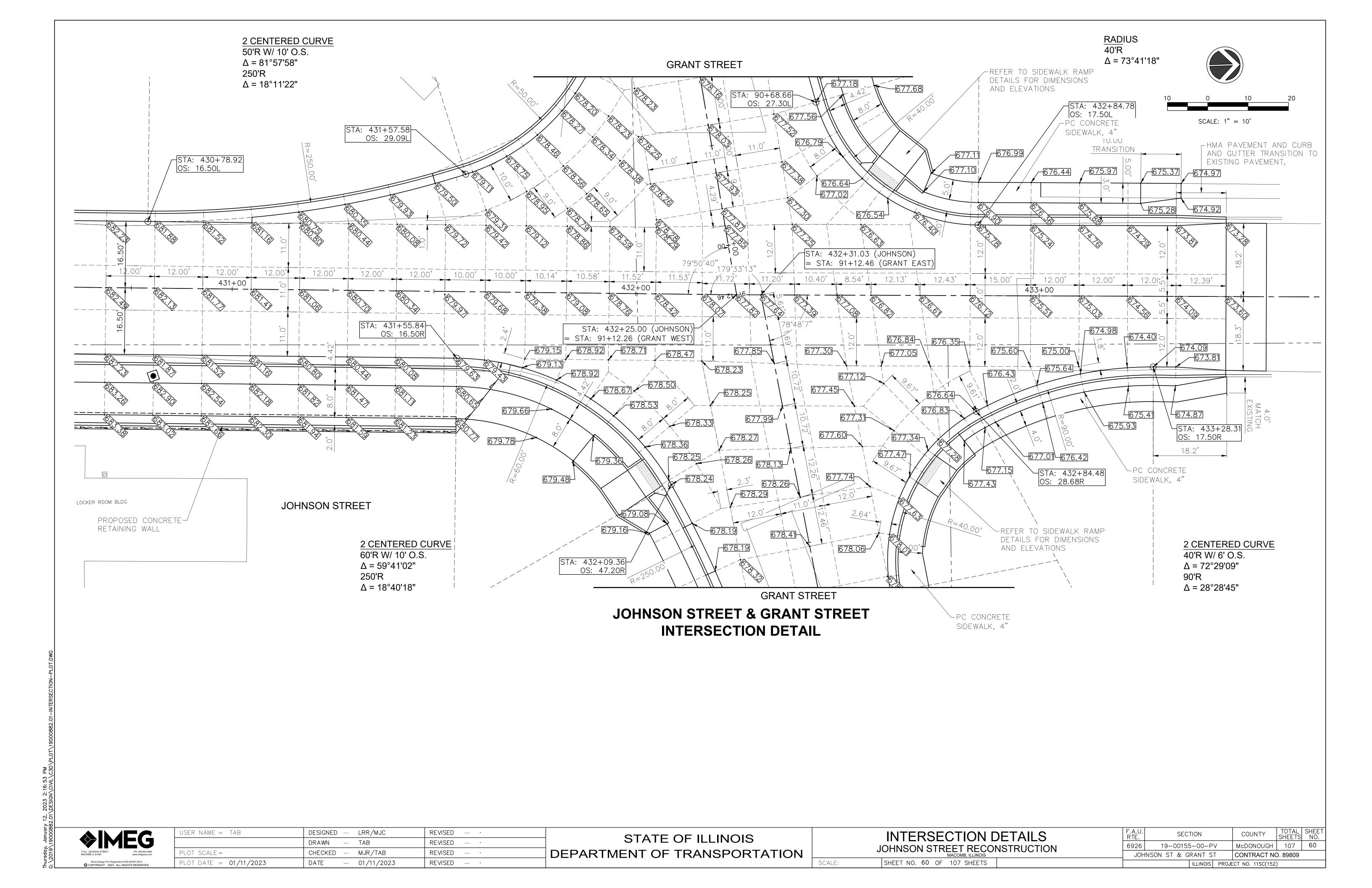
.J					DETAILS NSTRUCTION
<u> </u>	01111001	101		MB, ILLINOIS	101110011011
	SHEET NO	56 O	- 107	SHFFTS	

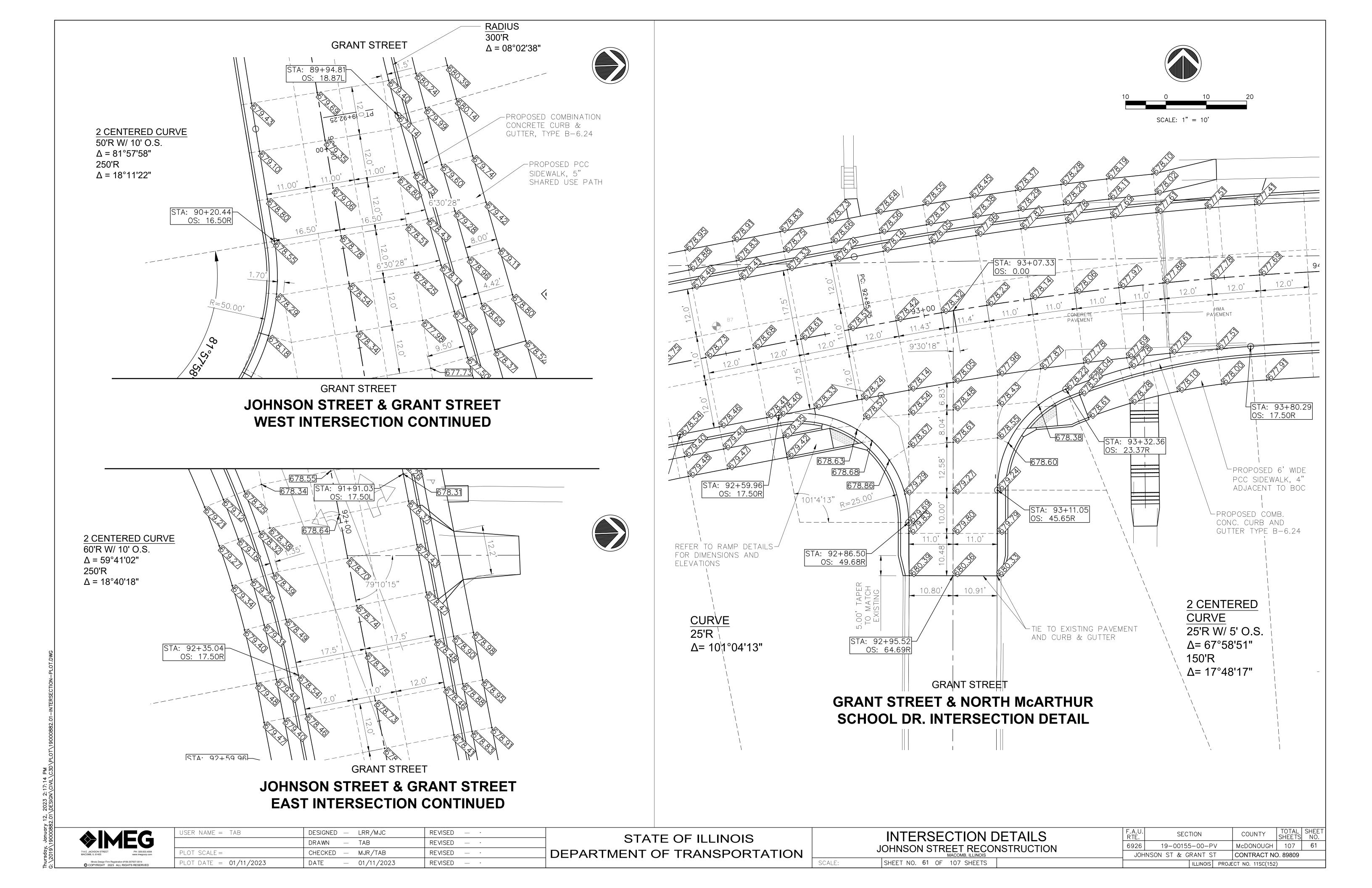
.A.U. RTE.	SEC ⁻	TION		COUNTY	TOTAL SHEETS	SHEET NO.
926	19-00155	5-00-P	\	McDONOUGH	107	56
JOHNSON ST & GRANT ST			CONTRACT NO	D. 89809		
		ILLINOIS	PROJE	CT NO. 11SC(152))	









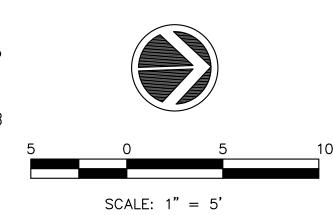


at HARMONY LANE

								_	_	_	
Point	Station	Offset FEET	Elevation FEET	Point t	o Point	Sidewalk Designation	Distance*	Δ Elevation	Slope	Legally Acceptable Range	Remarks
							FT	FT	%	Pos. or Neg.	
	HARMONY LA	NE LT, SW	SIDE:								
101	402+71.04	29.00	687.20	101	102	Crosswalk Cross Slope - Yield Condition	8.95	0.08	0.9%	0.0% to 2.0%	
102	402+74.93	37.00	687.28	102	103	Landing/Turning Space	3.89	0.04	1.0%	0.1% to 2.0%	
103	402+71.04	37.00	687.32	103	104	Ramp Running Slope	6.00	0.45	7.5%	0.5% to 8.3%	
104	402+65.04	37.00	687.77	104	105	Landing/Turning Space	13.64	0.17	1.2%	0.1% to 2.0%	
105	402+51.39	37.00	687.94	105	106	Sidewalk Cross Slope	8.00	-0.12	-1.5%	0.5% to 2.0%	
106	402+51.39	29.00	687.82	106	107	Landing/Turning Space	13.64	-0.17	-1.2%	0.1% to 2.0%	
107	402+65.04	29.00	687.65	107	101	Ramp Running Slope	6.00	-0.45	-7.5%	0.5% to 8.3%	
				103	101	Ramp Cross Slope	8.00	-0.12	-1.5%	0.1% to 2.0%	
				104	107	Ramp Cross Slope	8.00	-0.12	-1.5%		
	HARMONY LA	NE RT, SE S	SIDE:								
121	403+15.29	37.00	687.25	121	122	Crosswalk Cross Slope - Yield Condition	16.99	-0.14	-0.8%	0.0% to 2.0%	
122	403+29.98	29.00	687.11	122	123	Ramp Running Slope	6.00	0.27	4.5%	0.5% to 8.3%	
123	403+35.98	29.00	687.38	123	124	Ramp Cross Slope	8.00	0.12	1.5%	0.1% to 2.0%	
124	403+35.98	37.00	687.50	124	125	Ramp Running Slope	6.00	-0.25	-4.2%	0.5% to 8.3%	
125	403+29.98	37.00	687.25	125	121	Landing/Turning Space	14.69	0.00	0.0%	0.1% to 2.0%	
				122	125	Ramp Cross Slope	8.00	0.14	1.7%	0.1% to 2.0%	
126	403+40.98	29.00	687.36	123	126	Landing/Turning Space	5.00	-0.02	-0.4%	0.1% to 2.0%	
127	403+40.98	37.00	687.48	124	127	Landing/Turning Space	5.95	-0.02	-0.3%	0.1% to 2.0%	
				126	127	Sidewalk Cross Slope	8.00	0.12	1.5%	0.5% to 2.0%	

<u>GENERAL NOTES:</u>

- 1. ALL SPOT GRADES ARE TOP / EDGE OF PAVEMENT, SIDEWALK BREAKS, TOP / EDGE OF SIDEWALK, AND TOP OF DRIVEWAYS UNLESS NOTED OTHERWISE.
- 2. ALL ADA RAMPS SHALL HAVE A 1/2" DEPRESSED CURB AND 5% MAX GUTTER SLOPE PER STANDARD 606001.
- 3. INCLUDE ALL COST FOR 6" WIDE CONCRETE SIDEWALK SIDE CURBS IN THE SIDEWALK UNIT PRICE BID AND NO ADDITIONAL COMPENSATION WILL BE ALLOWED.
- 4. LANDING (UPPER & LOWER) AND TURNING AREAS ARE DESIGNATED WITH A "L".



LEGEND:

— (ADA) = PROPOSED ADA

DEPRESSED CURB SSC = PROPOSED 6" WIDE CONC SIDEWALK SIDE CURB

R = PROPOSED RAMP

L = PROPOSED LANDING

001 = SIDEWALK ELEVATION POINT LOCATION & NUMBER

+ 682.73 = PAVEMENT ELEVATION POINT & ELEVATION

---- = GRADE REFERENCE LINE

1.00% SLOPE

403+00 CENTERLINE OF PROPOSED JOHNSON STREET JOHNSON STREET -EAST EDGE OF PROPOSED JOHNSON ST. PAVEMENT -COMB. CONC. CURB & GUTTER, TY. B-6.24 (TYP) SIDE FLARE PER CITY-OF MACOMB STANDARD SSC PROPOSED SHARED DETAIL 204 SSC USE PATH -DETECTABLE WARNING 106 DETECTABLE — WARNING (ADA) ADA 122[/] 2.00' 104 102 14.69 105 125 121 124 PROPOSED SHARED USE PATH 13.64 6.00' SSC SSC SIDE FLARE PER CITY— OF MACOMB STANDARD DETAIL 204 HARMONY LANE CURB RAMP DESIGN BASED ON STANDARD 424001

HARMONY LANE = STOP CONDITION JOHNSON STREET = FREE FLOW

PAVEMENT & SIDEWALK ELEVATIONS STA. 402+93, JOHNSON STREET & HARMONY LANE INTERSECTION



USER NAME = TAB	DESIGNED — LRR/MJC	REVISED — -
	DRAWN — TAB	REVISED — ·
PLOT SCALE =	CHECKED — MJR/TAB	REVISED — -
PLOT DATE = 01/11/2023	DATE - 01/11/2023	REVISED — -

STATE OF ILLINOIS DEPARTMENT OF TRANSPORTATION

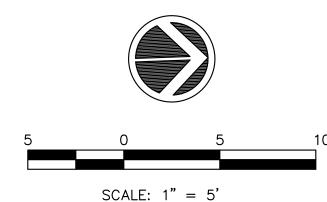
	ADA DETAILS										
JOHNSON STREET RECONSTRUCTION											
	SHEET NO.	62	OF	107	SHEETS						

at MIDDLE SCHOOL SOUTH ENTRANCE

Point	Station	Offset FEET	Elevation FEET	Point t	o Point	Sidewalk Designation	Distance*	Δ Elevation	Slope %	Legally Acceptable Range Pos. or Neg.	Remarks
	MIDDLE SCHO	OL SOUTH	ENTRANCE	LT. SW SID	E				70	103.011405.	
201	404+72.86	32.20'	686.24	201	202	Crosswalk Cross Slope - Yield Condition	9.30	0.10	1.1%	0.0% to 2.0%	
202	404+77.56	40.19'	686.34	202	203	Landing/Turning Space	4.68	0.02	0.4%	0.1% to 2.0%	
203	404+72.89	40.20'	686.36	203	204	Ramp Running Slope	7.58	0.45	5.9%	0.5% to 8.3%	
204	404+65.30	40.22'	686.81	204	205	Ramp Cross Slope	8.00	-0.12	-1.5%	0.1% to 2.0%	
205	404+65.28	32.22'	686.69	205	201	Ramp Running Slope	7.58	-0.45	-5.9%	0.5% to 8.3%	
				203	201	Ramp Cross Slope	8.00	-0.12	-1.5%	0.1% to 2.0%	
206	404+60.82	29.97	686.75	205	206	Landing/Turning Space	5.00	0.06	1.2%	0.1% to 2.0%	
207	404+57.21	37.11	686.90	204	207	Landing/Turning Space	8.84	0.09	1.0%	0.1% to 2.0%	
				206	207	Sidewalk Cross Slope	8.84	0.15	1.7%	0.5% to 2.0%	
	MIDDLE SCHO										
221	405+30.03	40.16'	685.97	221	222	Crosswalk Cross Slope - Yield Condition	11.04	-0.16	-1.4%	0.0% to 2.0%	
222	405+37.58	32.17'	685.81	222	223	Ramp Running Slope	6.00	0.45	7.5%	0.5% to 8.3%	
223	405+43.58	32.18'	686.26	223	224	Ramp Cross Slope	8.00	0.12	1.5%	0.1% to 2.0%	
224	405+43.57	40.18'	686.38	224	225	Ramp Running Slope	6.00	-0.43	-7.2%	0.5% to 8.3%	
225	405+37.57	40.17'	685.95	225	221	Landing/Turning Space	7.60	0.02	0.3%	0.1% to 2.0%	
				222	225	Ramp Cross Slope	8.00	0.14	1.8%	0.1% to 2.0%	
226	405+48.58	32.19	686.17	226	223	Landing/Turning Space	5.00	0.09	1.8%	0.1% to 2.0%	
227	405+48.57	40.19	686.29	227	224	Landing/Turning Space	5.00	0.09	1.8%	0.1% to 2.0%	
				226	227	Sidewalk Cross Slope	8.00	0.12	1.5%	0.5% to 2.0%	

<u>GENERAL NOTES:</u>

- 1. ALL SPOT GRADES ARE TOP / EDGE OF PAVEMENT, SIDEWALK BREAKS, TOP / EDGE OF SIDEWALK, AND TOP OF DRIVEWAYS UNLESS NOTED OTHERWISE.
- 2. ALL ADA RAMPS SHALL HAVE A 1/2" DEPRESSED CURB AND 5% MAX GUTTER SLOPE PER STANDARD 606001.
- 3. INCLUDE ALL COST FOR 6" WIDE CONCRETE SIDEWALK SIDE CURBS IN THE SIDEWALK UNIT PRICE BID AND NO ADDITIONAL COMPENSATION WILL BE ALLOWED.
- 4. LANDING (UPPER & LOWER) AND TURNING AREAS ARE DESIGNATED WITH A "L".



LEGEND:

— (ADA) = PROPOSED ADA DEPRESSED CURB SSC = PROPOSED 6" WIDE CONC

R = PROPOSED RAMP

L = PROPOSED LANDING

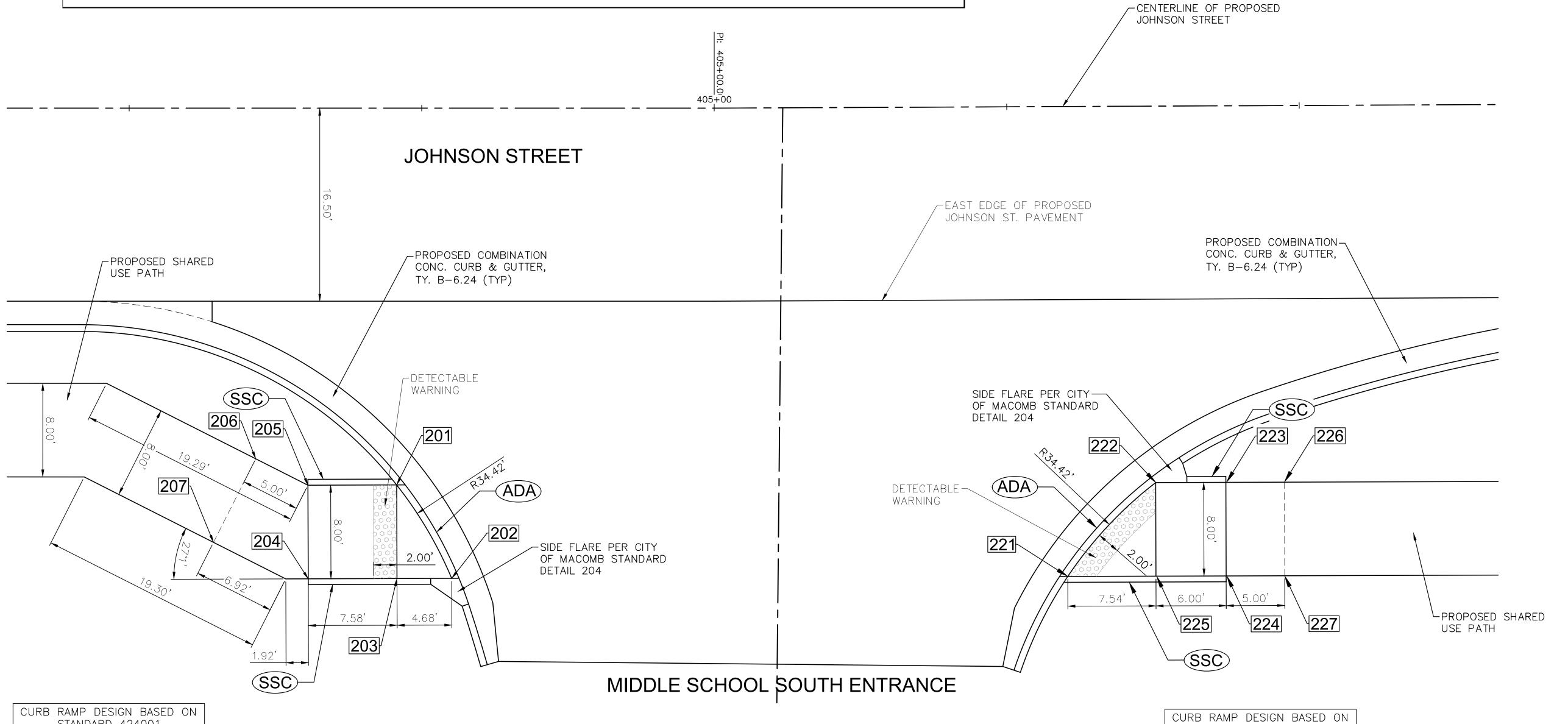
001 = SIDEWALK ELEVATION POINT **LOCATION & NUMBER**

SIDEWALK SIDE CURB

+ 682.73 = PAVEMENT ELEVATION POINT & ELEVATION

---- = GRADE REFERENCE LINE

1.00% SLOPE



SIDEWALK ELEVATIONS

STA. 405+06, JOHNSON STREET & MIDDLE SCHOOL SOUTH ENTRANCE INTERSECTION

STANDARD 424001

MIDDLE SCHOOL SOUTH = STOP CONDITION

JOHNSON STREET = FREE FLOW

DESIGNED — LRR/MJC JSER NAME = TAB REVISED - -REVISED - -DRAWN PLOT SCALE = CHECKED — MJR/TAB REVISED - -PLOT DATE = 01/11/2023— 01/11/2023 REVISED - -

STATE OF ILLINOIS DEPARTMENT OF TRANSPORTATION

ADA DETAILS JOHNSON STREET RECONSTRUCTION SHEET NO. 63 OF 107 SHEETS

STANDARD 424001

19-00155-00-PV McDONOUGH | 107 | 63 JOHNSON ST & GRANT ST CONTRACT NO. 89809

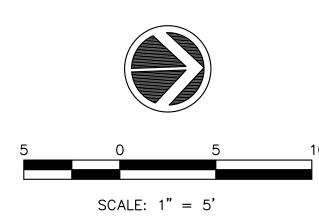
ILLINOIS PROJECT NO. 11SC(152)

at MIDDLE SCHOOL NORTH ENTRANCE

Point	Station	Offset FEET	Elevation FEET	Point t	o Point	Sidewalk Designation	Distance*	Δ Elevation	Slope	Legally Acceptable Range	Remarks
							FT	FT	%	Pos. or Neg.	
	MIDDLE SCHO	OL NORTH	ENTRANCE	LT, SW SID	E		•		, ,	1 001 01 11021	
301	407+96.95	32.54	684.29	301	302	Crosswalk Cross Slope - Yield Condition	9.25	0.08	0.9%	0.0% to 2.0%	
302	408+01.54	40.55	684.37	302	303	Landing/Turning Space	4.60	0.04	0.9%	0.1% to 2.0%	
303	407+96.94	40.54	684.41	303	304	Ramp Running Slope	6.00	0.45	7.5%	0.5% to 8.3%	
304	407+90.93	40.52	684.86	304	305	Ramp Cross Slope	8.00	-0.12	-1.5%	0.1% to 2.0%	
305	407+90.94	32.53	684.74	305	301	Ramp Running Slope	6.00	-0.45	-7.5%	0.5% to 8.3%	
306	407+85.95	32.53	684.82	305	306	Landing/Turning Space	5.00	0.08	1.6%	0.1% to 2.0%	
307	407+85.94	40.53	684.94	304	307	Landing/Turning Space	5.00	0.08	1.6%	0.1% to 2.0%	
				306	307	Sidewalk Cross Slope	8.00	0.12	1.5%	0.5% to 2.0%	
				303	301	Ramp Cross Slope	8.00	-0.12	-1.5%	0.1% to 2.0%	
	MIDDLE SCHO		_				,				
321	408+53.80	40.62	683.92	321	322	Crosswalk Cross Slope - Yield Condition	10.84	-0.12	-1.1%	0.0% to 2.0%	
322	408+61.06	32.63	683.80	322	323	Ramp Running Slope	6.00	0.45	7.5%	0.5% to 8.3%	
323	408+67.06	32.64	684.25	323	324	Ramp Cross Slope	8.00	0.12	1.5%	0.1% to 2.0%	
324	408+67.05	40.64	684.37	324	325	Ramp Running Slope	6.00	-0.43	-7.2%	0.5% to 8.3%	
325	408+61.05	40.63	683.94	325	321	Landing/Turning Space	7.25	-0.02	-0.3%	0.1% to 2.0%	
326	408+72.06	32.65	684.33	323	326	Landing/Turning Space	5.00	0.08	1.6%	0.1% to 2.0%	
327	408+72.05	40.65	684.45	324	327	Landing/Turning Space	5.00	0.08	1.6%	0.1% to 2.0%	
				326	327	Sidewalk Cross Slope	8.00	0.12	1.5%	0.5% to 2.0%	
				322	325	Ramp Cross Slope	8.00	0.14	1.8%	0.1% to 2.0%	

GENERAL NOTES:

- 1. ALL SPOT GRADES ARE TOP / EDGE OF PAVEMENT, SIDEWALK BREAKS, TOP / EDGE OF SIDEWALK, AND TOP OF DRIVEWAYS UNLESS NOTED OTHERWISE.
- 2. ALL ADA RAMPS SHALL HAVE A 1/2" DEPRESSED CURB AND 5% MAX GUTTER SLOPE PER STANDARD 606001.
- 3. INCLUDE ALL COST FOR 6" WIDE CONCRETE SIDEWALK SIDE CURBS IN THE SIDEWALK UNIT PRICE BID AND NO ADDITIONAL COMPENSATION WILL BE ALLOWED.
- 4. LANDING (UPPER & LOWER) AND TURNING AREAS ARE DESIGNATED WITH A "L".



LEGEND:

— ADA = PROPOSED ADA

DEPRESSED CURB SSC = PROPOSED 6" WIDE CONC SIDEWALK SIDE CURB

R = PROPOSED RAMP

L = PROPOSED LANDING

001 = SIDEWALK ELEVATION POINT LOCATION & NUMBER

+ 682.73 = PAVEMENT ELEVATION POINT & ELEVATION

---- = GRADE REFERENCE LINE

1.00% SLOPE

408+00 JOHNSON STREET CENTERLINE OF PROPOSED JOHNSON STREET

-EAST EDGE OF PROPOSED JOHNSON ST. PAVEMENT -PROPOSED COMB. CONC. CURB & GUTTER TY. B-6.24 (TYP) SSC SIDE FLARE PER CITY—OF MACOMB STANDARD DETAIL 204 SSC -DETECTABLE WARNING 305 (ADA)-(ADA) DETECTABLE-**WARNING** 304 327 SIDE FLARE PER CITY OF MACOMB STANDARD DETAIL 204 PROPOSED SHARED 321 USE PATH 303 (SSC) (SSC)

MIDDLE SCHOOL NORTH = STOP CONDITION JOHNSON STREET = FREE FLOW

CURB RAMP DESIGN BASED ON STANDARD 424001

PAVEMENT & SIDEWALK ELEVATIONS STA. 408+30, JOHNSON STREET & MIDDLE SCHOOL NORTH ENTRANCE INTERSECTION

MIDDLE SCHOOL NORTH ENTRANCE

SIDEWALK, SEE PLAN SHEETS

USER NAME = TAB	DESIGNED — LRR/MJC	REVISED — -
	DRAWN — TAB	REVISED - ·
PLOT SCALE =	CHECKED — MJR/TAB	REVISED — ·
PLOT DATE = 01/11/2023	DATE - 01/11/2023	REVISED — -

STATE OF ILLINOIS DEPARTMENT OF TRANSPORTATION

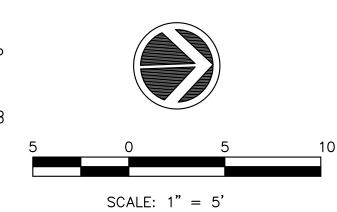
	ADA DETAILS										
JOHNSON STREET RECONSTRUCTION											
	SHEET NO.	64	OF	107	SHEETS						

at HIGH SCHOOL SOUTH ENTRANCE

Point Station Offset Elevation FEET Point to Point Sidewalk Designation Distance* Δ Elevation Slope Legally Acceptable Range Remarks												
Point Station FEET FEET Point to Point Sidewalk Designation Distance* A Elevation Slope Range Remarks				_								
HIGH SCHOOL SOUTH ENTRANCE LT. SW SIDE: 401	Point	Station			Point t	o Point	Sidewalk Designation				Range	Remarks
401 413+83.28 30.50 683.89 401 402 Crosswalk Cross Slope - Yield Condition 9.67 0.09 0.9% 0.0% to 2.0% 402 413+88.65 38.50 683.98 402 403 Landing/Turning Space 5.37 0.03 0.6% 0.1% to 2.0% 403 413+83.28 38.50 684.91 403 404 Ramp Running Slope 6.00 0.45 7.5% 0.5% to 8.3% 404 413+77.28 38.50 684.46 404 405 Ramp Cross Slope 8.00 -0.12 -1.5% 0.1% to 2.0% 405 413+77.28 30.50 684.34 405 401 Ramp Running Slope 6.00 -0.45 -7.5% 0.5% to 8.3% 406 413+72.28 38.50 684.54 404 407 Landing/Turning Space 5.00 0.08 1.6% 0.1% to 2.0% 407 413+72.28 38.50 684.54 404 407 Landing/Turning Space 5.00 0.08 1.6% 0.1% to 2.0% </td <td></td> <td>HIGH SCHOOL</td> <td>SOUTH EN</td> <td>TRANCE LT.</td> <td>SW SIDE:</td> <td></td> <td></td> <td></td> <td></td> <td>70</td> <td>1 OJ. OI NCS.</td> <td><u> </u></td>		HIGH SCHOOL	SOUTH EN	TRANCE LT.	SW SIDE:					70	1 OJ. OI NCS.	<u> </u>
402 413+88.65 38.50 683.98 402 403 Landing/Turning Space 5.37 0.03 0.6% 0.1% to 2.0% 403 413+83.28 38.50 684.01 403 404 Ramp Running Slope 6.00 0.45 7.5% 0.5% to 8.3% 404 413+77.28 38.50 684.46 404 405 Ramp Cross Slope 8.00 -0.12 -1.5% 0.1% to 2.0% 405 413+77.28 30.50 684.34 405 401 Ramp Running Slope 6.00 -0.45 -7.5% 0.5% to 8.3% 406 413+72.28 30.50 684.42 405 406 Landing/Turning Space 5.00 0.08 1.6% 0.1% to 2.0% 407 413+72.28 38.50 684.54 404 407 Landing/Turning Space 5.00 0.08 1.6% 0.1% to 2.0% HIGH SCHOOL SOUTH ENTRANCE RT, SE SIDE: 421 414+34.32 38.50 683.89 421 422 Crosswalk Cross Slope 8.00 <t< td=""><td>401</td><td></td><td></td><td></td><td></td><td>402</td><td>Crosswalk Cross Slope - Yield Condition</td><td>9.67</td><td>0.09</td><td>0.9%</td><td>0.0% to 2.0%</td><td></td></t<>	401					402	Crosswalk Cross Slope - Yield Condition	9.67	0.09	0.9%	0.0% to 2.0%	
403 413+83.28 38.50 684.01 403 404 Ramp Running Slope 6.00 0.45 7.5% 0.5% to 8.3% 404 413+77.28 38.50 684.46 404 405 Ramp Cross Slope 8.00 -0.12 -1.5% 0.5% to 8.3% 405 413+77.28 30.50 684.34 405 401 Ramp Running Slope 6.00 -0.45 -7.5% 0.5% to 8.3% 406 413+72.28 30.50 684.42 405 406 Landing/Turning Space 5.00 0.08 1.6% 0.1% to 2.0% 407 413+72.28 38.50 684.54 404 407 Landing/Turning Space 5.00 0.08 1.6% 0.1% to 2.0% 408 409 406 407 Sidewalk Cross Slope 8.00 0.12 1.5% 0.5% to 2.0% HIGH SCHOOL SOUTH ENTRANCE RT. SE SIDE: 421 414+34.32 38.50 683.89 421 422 Crosswalk Cross Slope - Yield Condition 11.90 -0.15 -1.3%	402				402							
405 413+77.28 30.50 684.34 405 401 Ramp Running Slope 6.00 -0.45 -7.5% 0.5% to 8.3% 406 413+72.28 30.50 684.42 405 406 Landing/Turning Space 5.00 0.08 1.6% 0.1% to 2.0% 407 413+72.28 38.50 684.54 404 407 Landing/Turning Space 5.00 0.08 1.6% 0.1% to 2.0% 408 409 406 407 Sidewalk Cross Slope 8.00 0.12 1.5% 0.5% to 2.0% HIGH SCHOOL SOUTH ENTRANCE RT. SE SIDE: 421 414+34.32 38.50 683.89 421 422 Crosswalk Cross Slope 8.00 -0.12 -1.5% 0.1% to 2.0% 422 414+43.0 30.50 683.74 422 423 Ramp Running Slope 6.00 0.45 7.5% 0.5% to 8.3% 423 414+49.05 38.50 684.31 424 Ramp Cross Slope 8.00 0.12 1.5% 0.1% to 2.0%	403				403							
406 413+72.28 30.50 684.42 405 406 Landing/Turning Space 5.00 0.08 1.6% 0.1% to 2.0% 407 413+72.28 38.50 684.54 404 407 Landing/Turning Space 5.00 0.08 1.6% 0.1% to 2.0% HIGH SCHOOL SOUTH ENTRANCE RT, SE SIDE: 421 414+34.32 38.50 683.89 421 422 Crosswalk Cross Slope - Yield Condition 11.90 -0.15 -1.3% 0.0% to 2.0% 422 414+43.0 30.50 683.74 422 423 Ramp Running Slope 6.00 0.45 7.5% 0.5% to 8.3% 423 414+49.05 30.50 684.19 423 424 Ramp Cross Slope 8.00 0.12 1.5% 0.1% to 2.0% 424 414+9.05 38.50 684.31 424 425 Ramp Running Slope 6.00 -0.42 -7.0% 0.5% to 8.3% 425 414+49.05 38.50 684.31 424 425 Ramp Running Slope 6.00 </td <td></td> <td></td> <td>38.50</td> <td></td> <td></td> <td></td> <td>Ramp Cross Slope</td> <td></td> <td></td> <td>-1.5%</td> <td></td> <td></td>			38.50				Ramp Cross Slope			-1.5%		
407 413+72.28 38.50 684.54 404 407 Landing/Turning Space 5.00 0.08 1.6% 0.1% to 2.0%												
HIGH SCHOOL SOUTH ENTRANCE RT. SE SIDE:												
HIGH SCHOOL SOUTH ENTRANCE RT, SE SIDE:	407	413+72.28	38.50	684.54								
HIGH SCHOOL SOUTH ENTRANCE RT, SE SIDE: 421 414+34.32 38.50 683.89 421 422 Crosswalk Cross Slope - Yield Condition 11.90 -0.15 -1.3% 0.0% to 2.0% 422 414+43.0 30.50 683.74 422 423 Ramp Running Slope 6.00 0.45 7.5% 0.5% to 8.3% 423 414+49.05 30.50 684.19 423 424 Ramp Cross Slope 8.00 0.12 1.5% 0.1% to 2.0% 424 414+49.05 38.50 684.31 424 425 Ramp Running Slope 6.00 -0.42 -7.0% 0.5% to 8.3% 425 414+43.05 38.50 683.89 425 421 Landing/Turning Space 8.73 0.00 -0.0% 0.1% to 2.0% 426 414+54.05 30.50 684.18 423 426 Landing/Turning Space 5.00 -0.01 -0.2% 0.1% to 2.0% 427 414+54.05 38.50 684.30 424 427 Landing/Turning Space 5.00 -0.01 -0.2% 0.1% to 2.0% 427 414+54.05 </td <td></td>												
421 414+34.32 38.50 683.89 421 422 Crosswalk Cross Slope - Yield Condition 11.90 -0.15 -1.3% 0.0% to 2.0% 422 414+43.0 30.50 683.74 422 423 Ramp Running Slope 6.00 0.45 7.5% 0.5% to 8.3% 423 414+49.05 30.50 684.19 423 424 Ramp Cross Slope 8.00 0.12 1.5% 0.1% to 2.0% 424 414+49.05 38.50 684.31 424 425 Ramp Running Slope 6.00 -0.42 -7.0% 0.5% to 8.3% 425 414+43.05 38.50 683.89 425 421 Landing/Turning Space 8.73 0.00 0.0% 0.1% to 2.0% 426 414+54.05 30.50 684.18 423 426 Landing/Turning Space 5.00 -0.01 -0.2% 0.1% to 2.0% 427 414+54.05 38.50 684.30 424 427 Landing/Turning Space 5.00 -0.01 -0.2% 0.1% to 2.0% 427 414+54.05 38.50 684.30 424 427					403	401	Ramp Cross Slope	8.00	-0.12	-1.5%	0.1% to 2.0%	
421 414+34.32 38.50 683.89 421 422 Crosswalk Cross Slope - Yield Condition 11.90 -0.15 -1.3% 0.0% to 2.0% 422 414+43.0 30.50 683.74 422 423 Ramp Running Slope 6.00 0.45 7.5% 0.5% to 8.3% 423 414+49.05 30.50 684.19 423 424 Ramp Cross Slope 8.00 0.12 1.5% 0.1% to 2.0% 424 414+49.05 38.50 684.31 424 425 Ramp Running Slope 6.00 -0.42 -7.0% 0.5% to 8.3% 425 414+43.05 38.50 683.89 425 421 Landing/Turning Space 8.73 0.00 0.0% 0.1% to 2.0% 426 414+54.05 30.50 684.18 423 426 Landing/Turning Space 5.00 -0.01 -0.2% 0.1% to 2.0% 427 414+54.05 38.50 684.30 424 427 Landing/Turning Space 5.00 -0.01 -0.2% 0.1% to 2.0% 427 426 427 Sidewalk Cross Slope 8.00 0.12												
422 414+43.0 30.50 683.74 422 423 Ramp Running Slope 6.00 0.45 7.5% 0.5% to 8.3% 423 414+49.05 30.50 684.19 423 424 Ramp Cross Slope 8.00 0.12 1.5% 0.1% to 2.0% 424 414+49.05 38.50 684.31 424 425 Ramp Running Slope 6.00 -0.42 -7.0% 0.5% to 8.3% 425 414+43.05 38.50 683.89 425 421 Landing/Turning Space 8.73 0.00 0.0% 0.1% to 2.0% 426 414+54.05 30.50 684.18 423 426 Landing/Turning Space 5.00 -0.01 -0.2% 0.1% to 2.0% 427 414+54.05 38.50 684.30 424 427 Landing/Turning Space 5.00 -0.01 -0.2% 0.1% to 2.0% 427 414+54.05 38.50 684.30 424 427 Landing/Turning Space 5.00 -0.01 -0.2% 0.1% to 2.0%												T
423 414+49.05 30.50 684.19 423 424 Ramp Cross Slope 8.00 0.12 1.5% 0.1% to 2.0% 424 414+49.05 38.50 684.31 424 425 Ramp Running Slope 6.00 -0.42 -7.0% 0.5% to 8.3% 425 414+43.05 38.50 683.89 425 421 Landing/Turning Space 8.73 0.00 0.0% 0.1% to 2.0% 426 414+54.05 30.50 684.18 423 426 Landing/Turning Space 5.00 -0.01 -0.2% 0.1% to 2.0% 427 414+54.05 38.50 684.30 424 427 Landing/Turning Space 5.00 -0.01 -0.2% 0.1% to 2.0% 427 414+54.05 38.50 684.30 424 427 Landing/Turning Space 5.00 -0.01 -0.2% 0.1% to 2.0% 428 429 426 427 Sidewalk Cross Slope 8.00 0.12 1.5% 0.5% to 2.0%												
424 414+49.05 38.50 684.31 424 425 Ramp Running Slope 6.00 -0.42 -7.0% 0.5% to 8.3% 425 414+43.05 38.50 683.89 425 421 Landing/Turning Space 8.73 0.00 0.0% 0.1% to 2.0% 426 414+54.05 30.50 684.18 423 426 Landing/Turning Space 5.00 -0.01 -0.2% 0.1% to 2.0% 427 414+54.05 38.50 684.30 424 427 Landing/Turning Space 5.00 -0.01 -0.2% 0.1% to 2.0% 428 429 Sidewalk Cross Slope 8.00 0.12 1.5% 0.5% to 2.0%												
425 414+43.05 38.50 683.89 425 421 Landing/Turning Space 8.73 0.00 0.0% 0.1% to 2.0% 426 414+54.05 30.50 684.18 423 426 Landing/Turning Space 5.00 -0.01 -0.2% 0.1% to 2.0% 427 414+54.05 38.50 684.30 424 427 Landing/Turning Space 5.00 -0.01 -0.2% 0.1% to 2.0% 426 427 Sidewalk Cross Slope 8.00 0.12 1.5% 0.5% to 2.0%												
426 414+54.05 30.50 684.18 423 426 Landing/Turning Space 5.00 -0.01 -0.2% 0.1% to 2.0% 427 414+54.05 38.50 684.30 424 427 Landing/Turning Space 5.00 -0.01 -0.2% 0.1% to 2.0% 426 427 Sidewalk Cross Slope 8.00 0.12 1.5% 0.5% to 2.0%												
427 414+54.05 38.50 684.30 424 427 Landing/Turning Space 5.00 -0.01 -0.2% 0.1% to 2.0% 426 427 Sidewalk Cross Slope 8.00 0.12 1.5% 0.5% to 2.0%												
426 427 Sidewalk Cross Slope 8.00 0.12 1.5% 0.5% to 2.0%												
	427	414+54.05	38.50	684.30								
Ramp Cross Slope 8.00 0.15 1.9% 0.1% to 2.0%												
					422	425	Ramp Cross Slope	8.00	0.15	1.9%	0.1% to 2.0%	

GENERAL NOTES:

- 1. ALL SPOT GRADES ARE TOP / EDGE OF PAVEMENT, SIDEWALK BREAKS, TOP / EDGE OF SIDEWALK, AND TOP OF DRIVEWAYS UNLESS NOTED OTHERWISE.
- 2. ALL ADA RAMPS SHALL HAVE A 1/2" DEPRESSED CURB AND 5% MAX GUTTER SLOPE PER STANDARD 606001.
- 3. INCLUDE ALL COST FOR 6" WIDE CONCRETE SIDEWALK SIDE CURBS IN THE SIDEWALK UNIT PRICE BID AND NO ADDITIONAL COMPENSATION WILL BE ALLOWED.
- 4. LANDING (UPPER & LOWER) AND TURNING AREAS ARE DESIGNATED WITH A "L".



LEGEND:

— (ADA) = PROPOSED ADA

DEPRESSED CURB SSC = PROPOSED 6" WIDE CONC SIDEWALK SIDE CURB

R = PROPOSED RAMP

L = PROPOSED LANDING

001 = SIDEWALK ELEVATION POINT LOCATION & NUMBER

+ 682.73 = PAVEMENT ELEVATION POINT & ELEVATION

---- = GRADE REFERENCE LINE

1.00% SLOPE

414+00 CENTERLINE OF PROPOSED JOHNSON STREET JOHNSON STREET -EAST EDGE OF PROPOSED JOHNSON ST. PAVEMENT -PROPOSED COMB. CONC. CURB & GUTTER, TY. B-6.24 (TYP) SSC SIDE FLARE PER CITY— OF MACOMB STANDARD DETAIL 204 SSC 422 406 405 426 423 (ADA) (ADA)-5.00' DETECTABLE — WARNING 407 404 5.00' -SIDE FLARE PER CITY
OF MACOMB STANDARD PROPOSED J SHARED USE PATH └PROPOSED SHARED 424 427 USE PATH DETAIL 204 SSC DETECTABLE —/ WARNING CURB RAMP DESIGN BASED ON STANDARD 424001 HIGH SCHOOL SOUTH ENTRANCE HIGH SCHOOL SOUTH = STOP CONDITION JOHNSON STREET = FREE FLOW

PAVEMENT & SIDEWALK ELEVATIONS STA. 414+14, JOHNSON STREET & HIGH SCHOOL SOUTH ENTRANCE INTERSECTION

♦IMEG

USER NAME = TAB	DESIGNED — LRR/MJC	REVISED — -
	DRAWN — TAB	REVISED — -
PLOT SCALE =	CHECKED — MJR/TAB	REVISED — -
PLOT DATE = 01/11/2023	DATE - 01/11/2023	REVISED — -

STATE OF ILLINOIS DEPARTMENT OF TRANSPORTATION

	ADA DETAILS											
JOHNSON STREET RECONSTRUCTION												
	SHEET	NO.	65	OF	107	SHEETS						

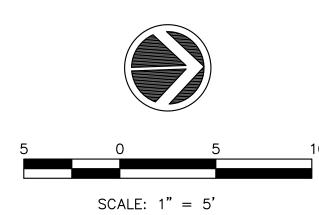
ILLINOIS PROJECT NO. 11SC(152)

at HIGH SCHOOL NORTH ENTRANCE

Point	Station	Offset FEET	Elevation FEET	Point to Point		Sidewalk Designation		Δ Elevation	Slope	Legally Acceptable Range	Remarks
	HIGH SCHOOL	NODTH EN	ITD A NICE LT	CWCIDE			FT	FT	%	Pos. or Neg.	
F.0.1					F02	Consequelly Consequence Winds Consequence	0.67	0.15	1 60/	0.00/ +- 2.00/	
501	419+31.50	30.50	682.89	501	502	Crosswalk Cross Slope - Yield Condition	9.67	0.15	1.6%	0.0% to 2.0%	
502	419+36.87	38.50	683.04	502	503	Landing/Turning Space	5.37	0.00	0.0%	0.1% to 2.0%	
<u>503</u>	419+31.50	38.50	683.04	503	504	Ramp Running Slope	6.00	0.42	7.0%	0.5% to 8.3%	
504	419+25.50	38.50	683.46	504	505	Ramp Cross Slope	8.00	-0.12	-1.5%	0.1% to 2.0%	
505	419+25.50	30.50	683.34	505	501	Ramp Running Slope	6.00	-0.45	<u>-7.5%</u>	0.5% to 8.3%	
506	419+20.50	30.50	683.33	505	506	Landing/Turning Space	5.00	-0.01	-0.2%	0.1% to 2.0%	
507	419+20.50	38.50	683.45	504	507	Landing/Turning Space	5.00	-0.01	-0.2%	0.1% to 2.0%	
				506	507	Sidewalk Cross Slope	8.00	0.12	1.5%	0.5% to 2.0%	
				503	501	Ramp Cross Slope	8.00	-0.15	-1.9%	0.1% to 2.0%	
	HIGH SCHOOL										
521	419+82.72	38.50	683.09	521	522	Crosswalk Cross Slope - Yield Condition	11.90	-0.12	-1.0%	0.0% to 2.0%	
522	419+91.45	30.50	682.97	522	523	Ramp Running Slope	6.00	0.45	7.5%	0.5% to 8.3%	
523	419+97.45	30.50	683.42	523	524	Ramp Cross Slope	8.00	0.12	1.5%	0.1% to 2.0%	
524	419+97.45	38.50	683.54	524	525	Ramp Running Slope	6.00	-0.43	-7.2%	0.5% to 8.3%	
525	419+91.45	38.50	683.11	525	521	Landing/Turning Space	8.73	-0.02	-0.2%	0.1% to 2.0%	
526	420+02.45	30.50	683.49	523	526	Landing/Turning Space	5.00	0.07	1.4%	0.1% to 2.0%	
527	420+02.45	38.50	683.61	524	527	Landing/Turning Space	5.00	0.07	1.4%	0.1% to 2.0%	
				526	527	Sidewalk Cross Slope	8.00	0.12	1.5%	0.5% to 2.0%	
				522	525	Ramp Cross Slope	8.00	0.14	1.7%	0.1% to 2.0%	

GENERAL NOTES:

- 1. ALL SPOT GRADES ARE TOP / EDGE OF PAVEMENT, SIDEWALK BREAKS, TOP / EDGE OF SIDEWALK, AND TOP OF DRIVEWAYS UNLESS NOTED OTHERWISE.
- 2. ALL ADA RAMPS SHALL HAVE A 1/2" DEPRESSED CURB AND 5% MAX GUTTER SLOPE PER STANDARD 606001.
- 3. INCLUDE ALL COST FOR 6" WIDE CONCRETE SIDEWALK SIDE CURBS IN THE SIDEWALK UNIT PRICE BID AND NO ADDITIONAL COMPENSATION WILL BE ALLOWED.
- 4. LANDING (UPPER & LOWER) AND TURNING AREAS ARE DESIGNATED WITH A "L".



LEGEND:

ADA = PROPOSED ADA
DEPRESSED CURB
SSC = PROPOSED 6" WIDE CONC

R = PROPOSED RAMP

L = PROPOSED LANDING

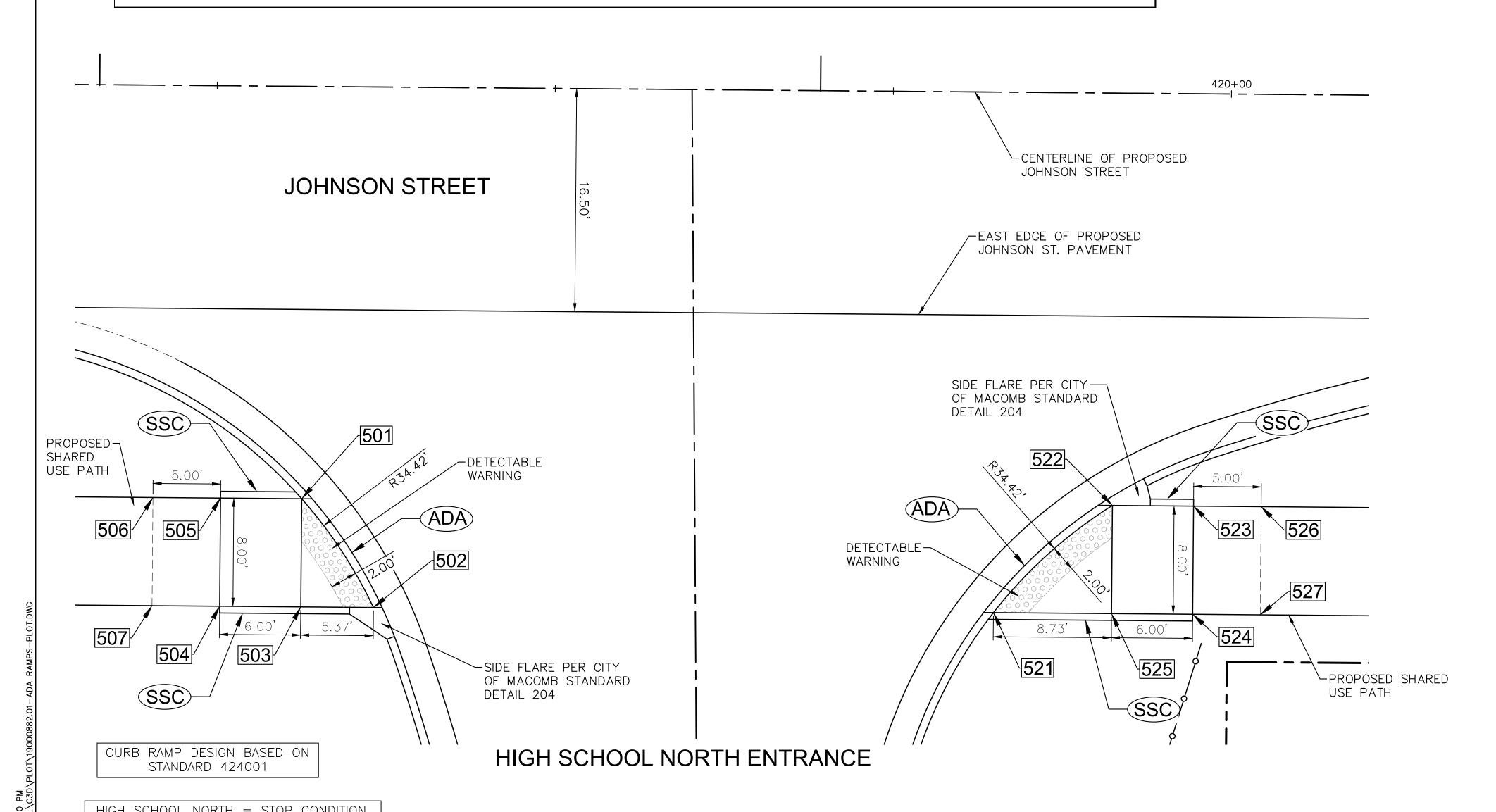
001 = SIDEWALK ELEVATION POINT LOCATION & NUMBER

SIDEWALK SIDE CURB

* 682.73 = PAVEMENT ELEVATION POINT & ELEVATION

---- = GRADE REFERENCE LINE

1.00% SLOPE



HIGH SCHOOL NORTH = STOP CONDITION JOHNSON STREET = FREE FLOW

PAVEMENT & SIDEWALK ELEVATIONS STA. 419+60, JOHNSON STREET & HIGH SCHOOL NORTH ENTRANCE INTERSECTION

	EG
714 E. JACKSON STREET MACOMB, IL 61455	PH: 309.833.4594 www.imegcorp.com
Illinois Design Firm Registration COPYRIGHT 2023 ALL	


USER NAME = TAB	DESIGNED — LRR/MJC	REVISED — -
	DRAWN — TAB	REVISED — -
PLOT SCALE =	CHECKED — MJR/TAB	REVISED — ·
PLOT DATE = 01/11/2023	DATE - 01/11/2023	REVISED — -

at MACARTHUR SCHOOL ENTRANCE

Point	Station	Offset FEET	Elevation FEET	Point t	o Point	Sidewalk Designation	Distance*	Δ Elevation	Slope	Legally Acceptable Range	Remarks
							FT	FT	%	Pos. or Neg.	
	MACARTHUR	SCHOOL E	NTRANCE LT	, SW SIDE:					, ,		
601	428+27.78	30.50	684.48	601	602	Crosswalk Cross Slope - Yield Condition	9.67	0.13	1.3%	0.0% to 2.0%	
602	428+33.15	38.50	684.61	602	603	Landing/Turning Space	5.37	0.01	0.2%	0.1% to 2.0%	
603	428+27.78	38.50	684.62	603	604	Ramp Running Slope	6.00	0.43	7.2%	0.5% to 8.3%	
604	428+21.70	38.50	685.05	604	605	Ramp Cross Slope	8.00	-0.12	-1.5%	0.1% to 2.0%	
605	428+21.78	30.50	684.93	605	601	Ramp Running Slope	6.00	-0.45	-7.5%	0.5% to 8.3%	
606	428+16.78	30.50	684.85	605	606	Landing/Turning Space	5.00	-0.08	-1.6%	0.1% to 2.0%	
607	428+16.78	38.50	684.97	604	607	Landing/Turning Space	5.00	-0.08	-1.6%	0.1% to 2.0%	
				606	607	Sidewalk Cross Slope	8.00	0.12	1.5%	0.5% to 2.0%	
				603	601	Ramp Cross Slope	8.00	-0.14	-1.7%	0.1% to 2.0%	
	MACARTHUR	SCHOOL E	NTRANCE RT	, SE SIDE:							
621	428+79.31	38.50	684.78	621	622	Crosswalk Cross Slope - Yield Condition	11.91	-0.06	-0.5%	0.0% to 2.0%	
622	428+88.05	30.50	684.72	622	623	Ramp Running Slope	6.00	0.44	7.3%	0.5% to 8.3%	
623	428+94.05	30.50	685.16	623	624	Ramp Cross Slope	8.00	0.12	1.5%	0.1% to 2.0%	
624	428+94.05	38.50	685.28	624	625	Ramp Running Slope	6.00	-0.44	-7.3%	0.5% to 8.3%	
625	428+88.05	38.50	684.84	625	621	Landing/Turning Space	8.74	-0.06	-0.7%	0.1% to 2.0%	
626	428+99.05	30.50	685.18	623	626	Landing/Turning Space	5.00	0.02	0.4%	0.1% to 2.0%	
627	428+99.05	38.50	685.30	624	627	Landing/Turning Space	5.00	0.02	0.4%	0.1% to 2.0%	
				626	627	Sidewalk Cross Slope	8.00	0.12	1.5%	0.5% to 2.0%	
				622	625	Ramp Cross Slope	8.00	0.12	1.5%	0.1% to 2.0%	

GENERAL NOTES:

- 1. ALL SPOT GRADES ARE TOP / EDGE OF PAVEMENT, SIDEWALK BREAKS, TOP / EDGE OF SIDEWALK, AND TOP OF DRIVEWAYS UNLESS NOTED OTHERWISE.
- 2. ALL ADA RAMPS SHALL HAVE A 1/2" DEPRESSED CURB AND 5% MAX GUTTER SLOPE PER STANDARD 606001.
- 3. INCLUDE ALL COST FOR 6" WIDE CONCRETE SIDEWALK SIDE CURBS IN THE SIDEWALK UNIT PRICE BID AND NO ADDITIONAL COMPENSATION WILL BE ALLOWED.
- 4. LANDING (UPPER & LOWER) AND TURNING AREAS ARE DESIGNATED WITH A "L".



LEGEND:

— ADA = PROPOSED ADA

DEPRESSED CURB SSC = PROPOSED 6" WIDE CONC SIDEWALK SIDE CURB

R = PROPOSED RAMP

L = PROPOSED LANDING

001 = SIDEWALK ELEVATION POINT

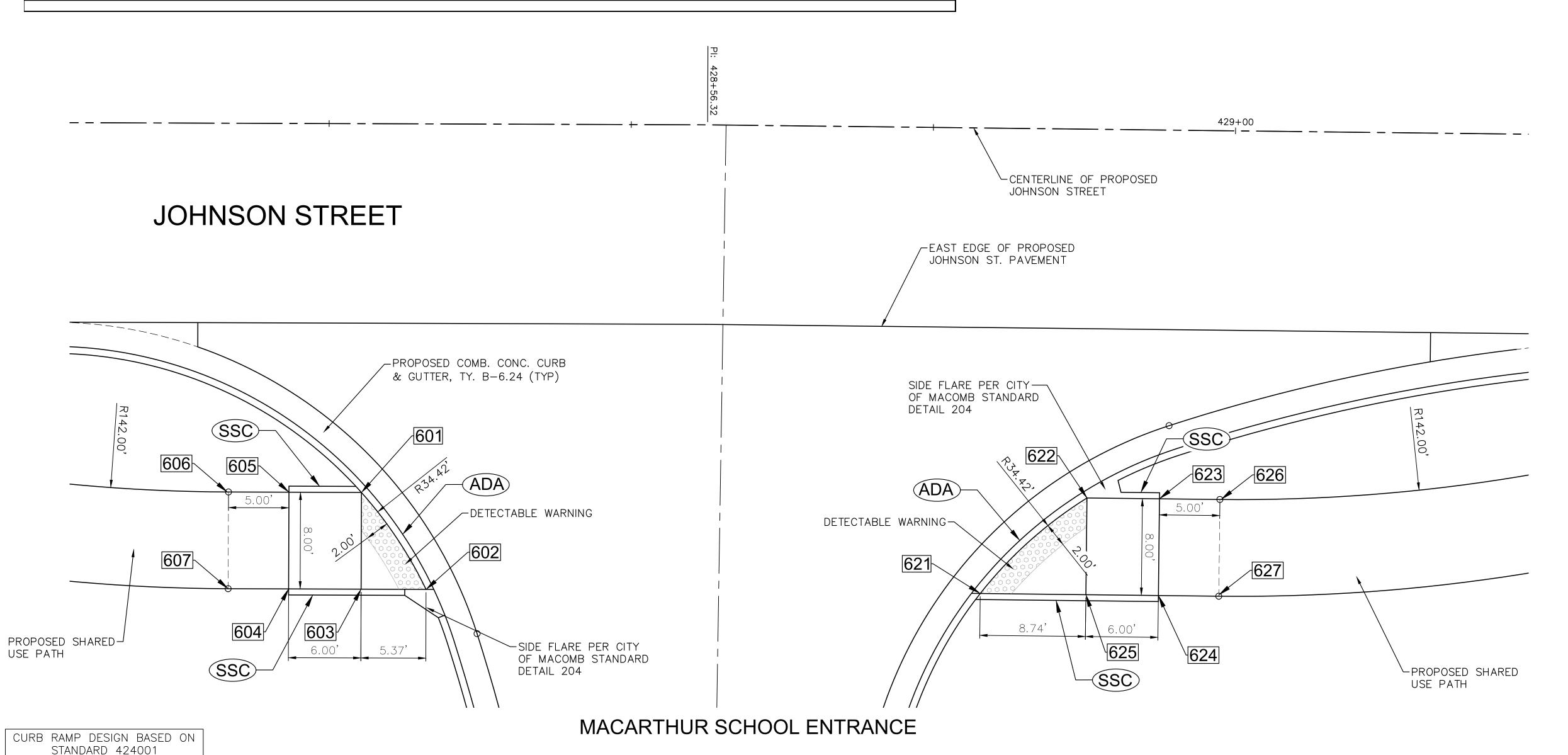
LOCATION & NUMBER

+ 682.73 = PAVEMENT ELEVATION

POINT & ELEVATION

---- = GRADE REFERENCE LINE 1.00%

SLOPE



MACARTHUR SCHOOL = STOP CONDITION JOHNSON STREET = FREE FLOW

PAVEMENT & SIDEWALK ELEVATIONS STA. 428+59, JOHNSON STREET & MACARTHUR SCHOOL ENTRANCE INTERSECTION



USER NAME = TAB	DESIGNED — LRR/MJC	REVISED — ·
	DRAWN — TAB	REVISED — -
PLOT SCALE =	CHECKED — MJR/TAB	REVISED — -
PLOT DATE = $01/11/2023$	DATE - 01/11/2023	REVISED — -

STATE OF ILLINOIS DEPARTMENT OF TRANSPORTATION

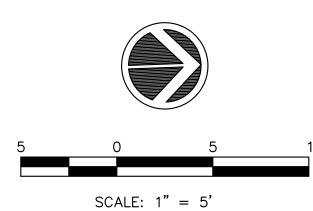
ADA DETAILS						
JOHNSON STREET RECONSTRUCTION MACOMB, ILLINOIS						
	SHEET NO	67	ΩF	107	SHEETS	

at GRANT STREET

Point	Station	Offset FEET	Elevation FEET	Point to Point		Sidewalk Designation	Distance*	Δ Elevation FT	Slope %	Legally Acceptable Range Pos. or Neg.	Remarks
	GRANT STREE										
701	432+02.12	41.23	678.28	701	702	Crosswalk Cross Slope - Yield Condition	8.01	-0.08	-1.0%	0.0% to 2.0%	
702	432+06.71	47.79	678.20	702	703	Ramp Running Slope	4.43	0.33	7.4%	0.5% to 8.3%	
703	432+03.08	50.33	678.53	703	704	Ramp Running Slope	8.54	0.55	6.4%	0.5% to 8.3%	
704	432+08.45	56.96	679.08	704	705	Crosswalk Cross Slope - Yield Condition	5.00	0.08	1.6%	0.0% to 2.0%	
705	432+04.06	59.34	679.16	705	706	Ramp Running Slope	8.75	-0.51	-5.8%	0.5% to 8.3%	
706	431+96.50	54.93	678.65	706	707	Ramp Running Slope	8.00	0.08	1.0%	0.5% to 8.3%	
707	431+91.91	48.38	678.73	707	708	Ramp Running Slope	9.69	0.75	7.7%	0.5% to 8.3%	
708	431+84.98	41.63	679.48	708	709	Landing/Turning Space	8.00	-0.12	-1.5%	0.1% to 2.0%	
709	431+89.94	35.35	679.36	709	710	Ramp Running Slope	12.02	-0.75	-6.2%	0.5% to 8.3%	
710	431+98.49	43.77	678.61	710	701	Ramp Running Slope	4.34	-0.33	-7.6%	0.5% to 8.3%	
				703	706	Landing/Turning Space	8.02	0.12	1.5%	0.1% to 2.0%	
				703	710	Landing/Turning Space	8.00	0.08	1.0%	0.1% to 2.0%	
				707	710	Landing/Turning Space	8.02	-0.12	-1.5%	0.1% to 2.0%	
	GRANT STREE	T LT, SW SII	DE:								
721	432+65.83	58.69	678.27	721	722	Crosswalk Cross Slope - Yield Condition	16.00	-0.85	-5.3%	0.0% to 2.0%	
722	432+70.17	46.39	677.42	722	723	Ramp Running Slope	8.01	-0.13	-1.6%	0.5% to 8.3%	
723	432+74.73	39.81	677.29	723	724	Ramp Running Slope	7.81	0.11	1.4%	0.5% to 8.3%	
724	432+80.37	34.43	677.40	724	725	Landing/Turning Space	6.00	0.09	1.5%	0.1% to 2.0%	
725	432+84.07	39.15	677.49	725	726	Ramp Running Slope	6.01	-0.14	-2.3%	0.5% to 8.3%	
726	432+79.68	43.31	677.35	726	727	Ramp Running Slope	8.00	0.16	2.0%	0.5% to 8.3%	
727	432+75.13	49.83	677.51	727	728	Landing/Turning Space	9.03	-0.15	-1.7%	0.1% to 2.0%	
728	732+71.75	59.68	677.36	728	721	Ramp Running Slope	12.95	0.91	7.0%	0.5% to 8.3%	
				722	727	Landing/Turning Space	6.04	0.09	1.5%	0.1% to 2.0%	
				723	726	Landing/Turning Space	6.04	0.06	1.0%	0.1% to 2.0%	

GENERAL NOTES:

- 1. ALL SPOT GRADES ARE TOP / EDGE OF PAVEMENT, SIDEWALK BREAKS, TOP / EDGE OF SIDEWALK, AND TOP OF DRIVEWAYS UNLESS NOTED OTHERWISE.
- 2. ALL ADA RAMPS SHALL HAVE A 1/2" DEPRESSED CURB AND 5% MAX GUTTER SLOPE PER STANDARD 606001.
- 3. INCLUDE ALL COST FOR 6" WIDE CONCRETE SIDEWALK SIDE CURBS IN THE SIDEWALK UNIT PRICE BID AND NO ADDITIONAL COMPENSATION WILL BE ALLOWED.
- 4. LANDING (UPPER & LOWER) AND TURNING AREAS ARE DESIGNATED WITH A "L".



LEGEND:

— (ADA) = PROPOSED ADA DEPRESSED CURB SSC = PROPOSED 6" WIDE CONC

R = PROPOSED RAMP

L = PROPOSED LANDING

= SIDEWALK ELEVATION POINT LOCATION & NUMBER

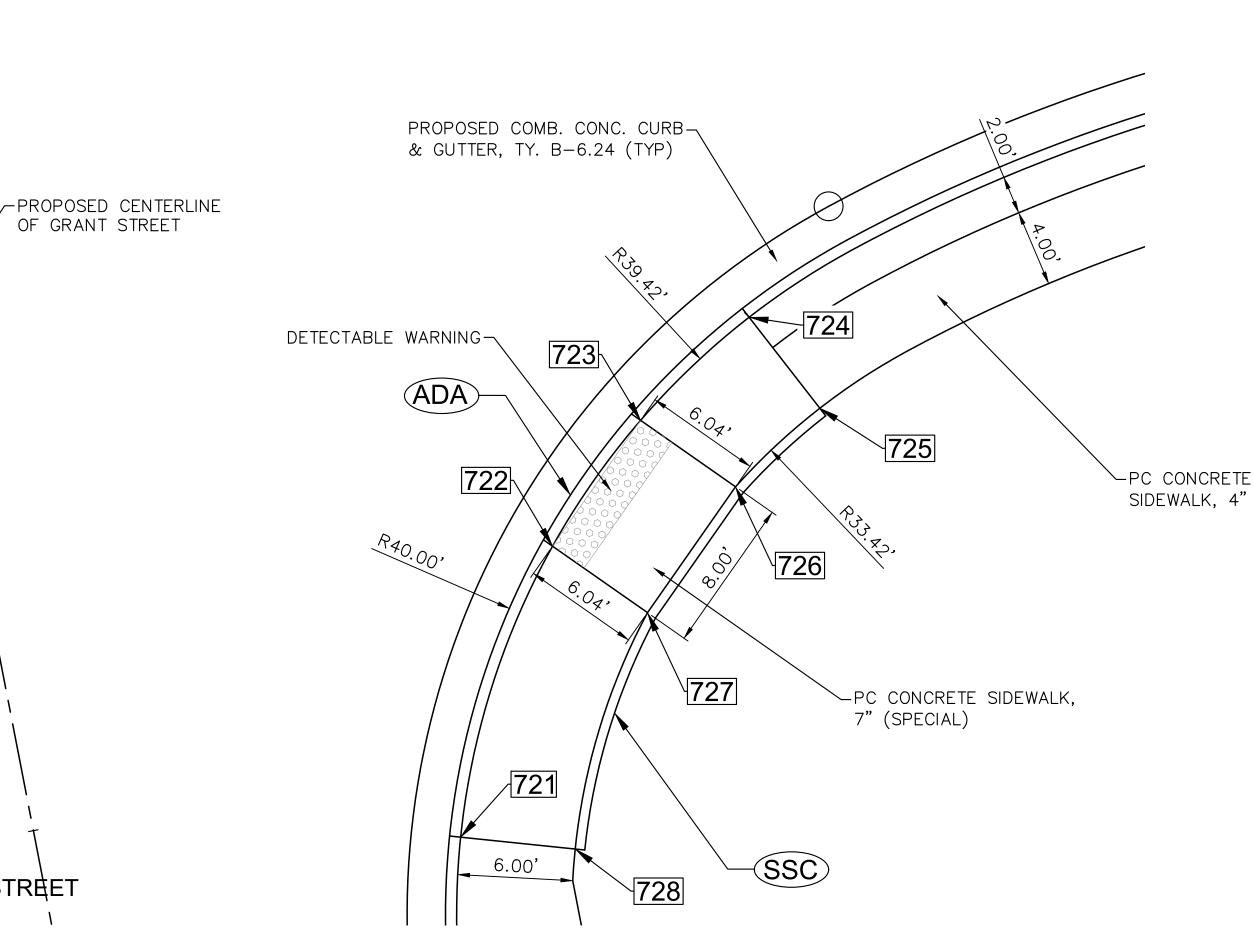
SIDEWALK SIDE CURB

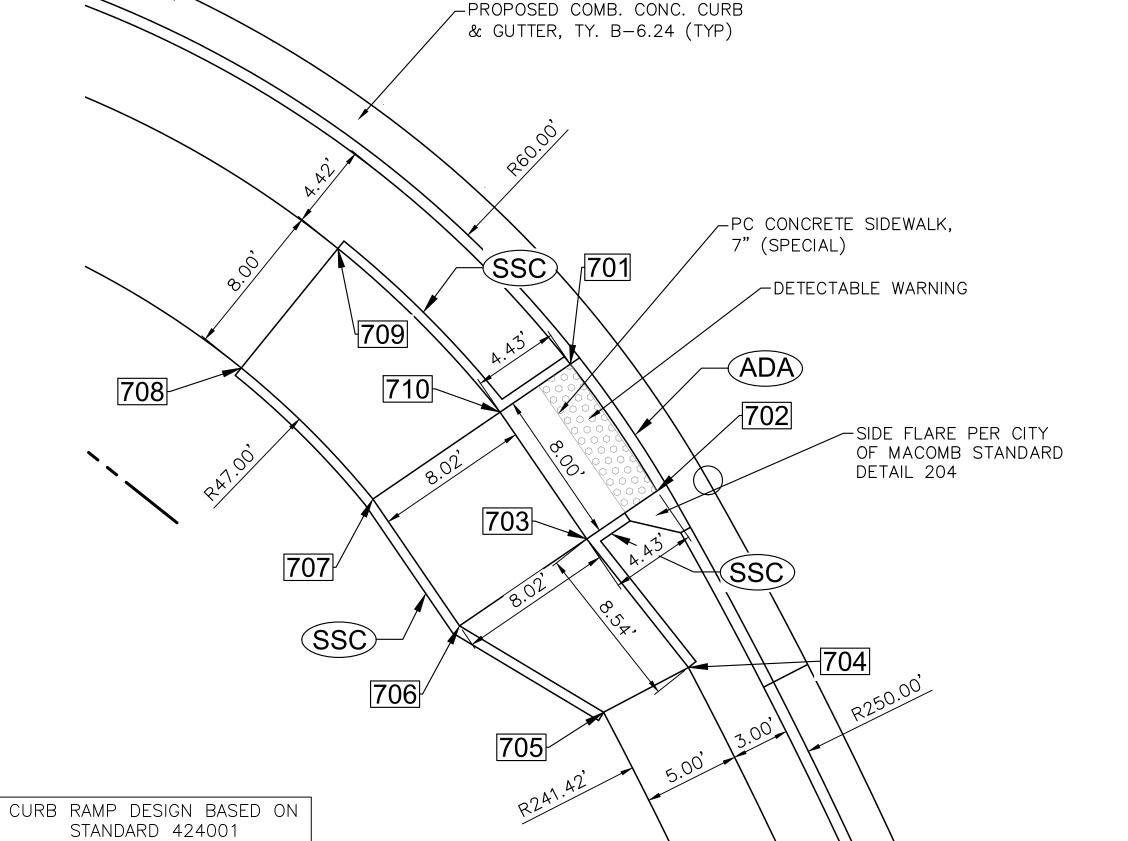
+ 682.73 = PAVEMENT ELEVATION POINT & ELEVATION

---- = GRADE REFERENCE LINE

1.00% SLOPE

JOHNSON STREET





GRANT STREET = STOP CONDITION JOHNSON STREET = STOP CONDITION

PAVEMENT & SIDEWALK ELEVATIONS STA. 432+25, JOHNSON STREET & GRANT STREET INTERSECTION

GRANT STREET



USER NAME = TAB	DESIGNED — LRR/MJC	REVISED
	DRAWN — TAB	REVISED — ·
PLOT SCALE =	CHECKED — MJR/TAB	REVISED — -
PLOT DATE = 01/11/2023	DATE - 01/11/2023	REVISED — -

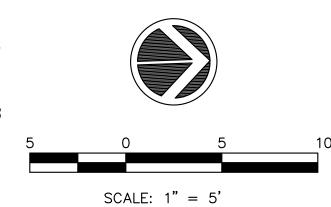
STATE OF ILLINOIS
DEPARTMENT OF TRANSPORTATION

OF GRANT STREET

ADA DETAILS	F.A.U. RTE.	SECTIO
JOHNSON STREET RECONSTRUCTION	6926	19-00155-
MACOMB, ILLINOIS	JOH	INSON ST & GRA
SHEFT NO. 68 OF 107 SHEFTS		l II

GENERAL NOTES:

- 1. ALL SPOT GRADES ARE TOP / EDGE OF PAVEMENT, SIDEWALK BREAKS, TOP / EDGE OF SIDEWALK, AND TOP OF DRIVEWAYS UNLESS NOTED OTHERWISE.
- 2. ALL ADA RAMPS SHALL HAVE A 1/2" DEPRESSED CURB AND 5% MAX GUTTER SLOPE PER STANDARD 606001.
- 3. INCLUDE ALL COST FOR 6" WIDE CONCRETE SIDEWALK SIDE CURBS IN THE SIDEWALK UNIT PRICE BID AND NO ADDITIONAL COMPENSATION WILL BE ALLOWED.
- 4. LANDING (UPPER & LOWER) AND TURNING AREAS ARE DESIGNATED WITH A "L".



LEGEND:

— ADA = PROPOSED ADA

DEPRESSED CURB SSC = PROPOSED 6" WIDE CONC SIDEWALK SIDE CURB

R = PROPOSED RAMP

L = PROPOSED LANDING

= SIDEWALK ELEVATION POINT LOCATION & NUMBER

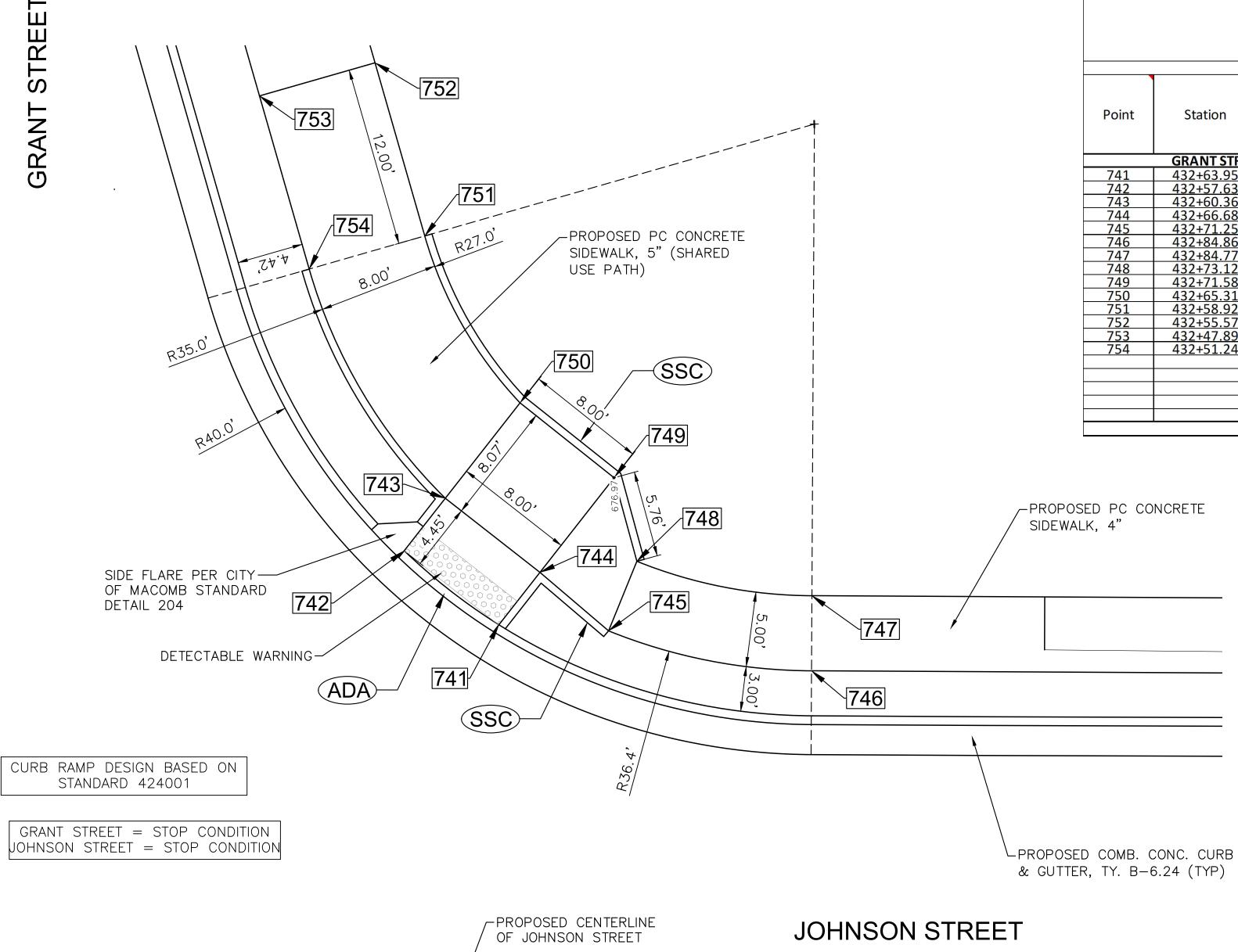
◆ 682.73 = PAVEMENT ELEVATION POINT & ELEVATION

---- = GRADE REFERENCE LINE

1.00% SLOPE

JOHNSON STREET SIDEWALK COMPLIANCE TABLE at GRANT STREET

					_						
Point	Station	Offset FEET	Elevation FEET	Point to	o Point	Sidewalk Designation		Δ Elevation	Slope	Legally Acceptable Range	Remarks
	CD ANT CTREE	T T N N N N N N N N	D.F.				FT	FT	%	Pos. or Neg.	
	GRANT STREE										
741	432+63.95	26.06	676.49	741	742	Crosswalk Cross Slope - Yield Condition	7.84	0.10	1.3%	0.0% to 2.0%	
742	432+57.63	30.97	676.59	742	743	Ramp Running Slope	4.45	0.33	7.4%	0.5% to 8.3%	
743	432+60.36	34.47	676.92	743	744	Ramp Running Slope	8.00	-0.09	-1.1%	0.5% to 8.3%	
744	432+66.68	29.57	676.83	744	745	Sidewalk Running Slope	6.00	0.27	4.5%	0.5% to 5.0%	
745	432+71.25	25.69	677.10	745	746	Landing/Turning Space	13.85	-0.04	-0.3%	0.1% to 2.0%	
746	432+84.86	23.07	677.06	746	747	Landing/Turning Space	5.00	-0.09	-1.8%	0.1% to 2.0%	
747	432+84.77	28.07	676.97	747	748	Landing/Turning Space	11.94	0.14	1.2%	0.1% to 2.0%	
748	432+73.12	30.32	677.11	748	749	Sidewalk Running Slope	5.76	-0.13	-2.3%	0.5% to 5.0%	
749	432+71.58	35.88	676.98	749	750	Landing/Turning Space	8.00	-0.08	-1.0%	0.1% to 2.0%	
750	432+65.31	40.84	676.90	750	751	Ramp Running Slope	12.92	0.78	6.0%	0.5% to 8.3%	
751	432+58.92	51.94	677.68	751	752	Sidewalk Running Slope	12.00	0.58	4.8%	0.5% to 5.0%	
752	432+55.57	63.45	678.26	752	753	Landing/Turning Space	8.00	-0.14	-1.7%	0.1% to 2.0%	
753	432+47.89	61.22	678.12	753	754	Sidewalk Running Slope	12.00	-0.56	-4.7%	0.5% to 5.0%	
754	432+51.24	49.70	677.56	754	743	Ramp Running Slope	17.94	-0.64	-3.6%	0.5% to 8.3%	
				744	741	Ramp Running Slope	4.45	-0.34	-7.6%	0.5% to 8.3%	
				749	744	Landing/Turning Space	8.00	-0.15	-1.9%	0.1% to 2.0%	
				748	745	Landing/Turning Space	5.00	-0.01	-0.2%	0.1% to 2.0%	
				750	743	Landing/Turning Space	8.07	0.02	0.2%	0.1% to 2.0%	
				751	754	Landing/Turning Space	8.00	-0.12	-1.5%	0.1% to 2.0%	



PAVEMENT & SIDEWALK ELEVATIONS STA. 432+25, JOHNSON STREET & GRANT STREET INTERSECTION

	EG
714 E. JACKSON STREET	PH: 309.833.4594
MACOMB, IL 61455	www.imegcorp.com

USER NAME = TAB	DESIGNED — LRR/MJC	REVISED — -
	DRAWN — TAB	REVISED - ·
PLOT SCALE =	CHECKED — MJR/TAB	REVISED
PLOT DATE = 01/11/2023	DATE - 01/11/2023	REVISED - ·

STATE OF ILLINOIS	
DEPARTMENT OF TRANSPORTA	TION

433+00

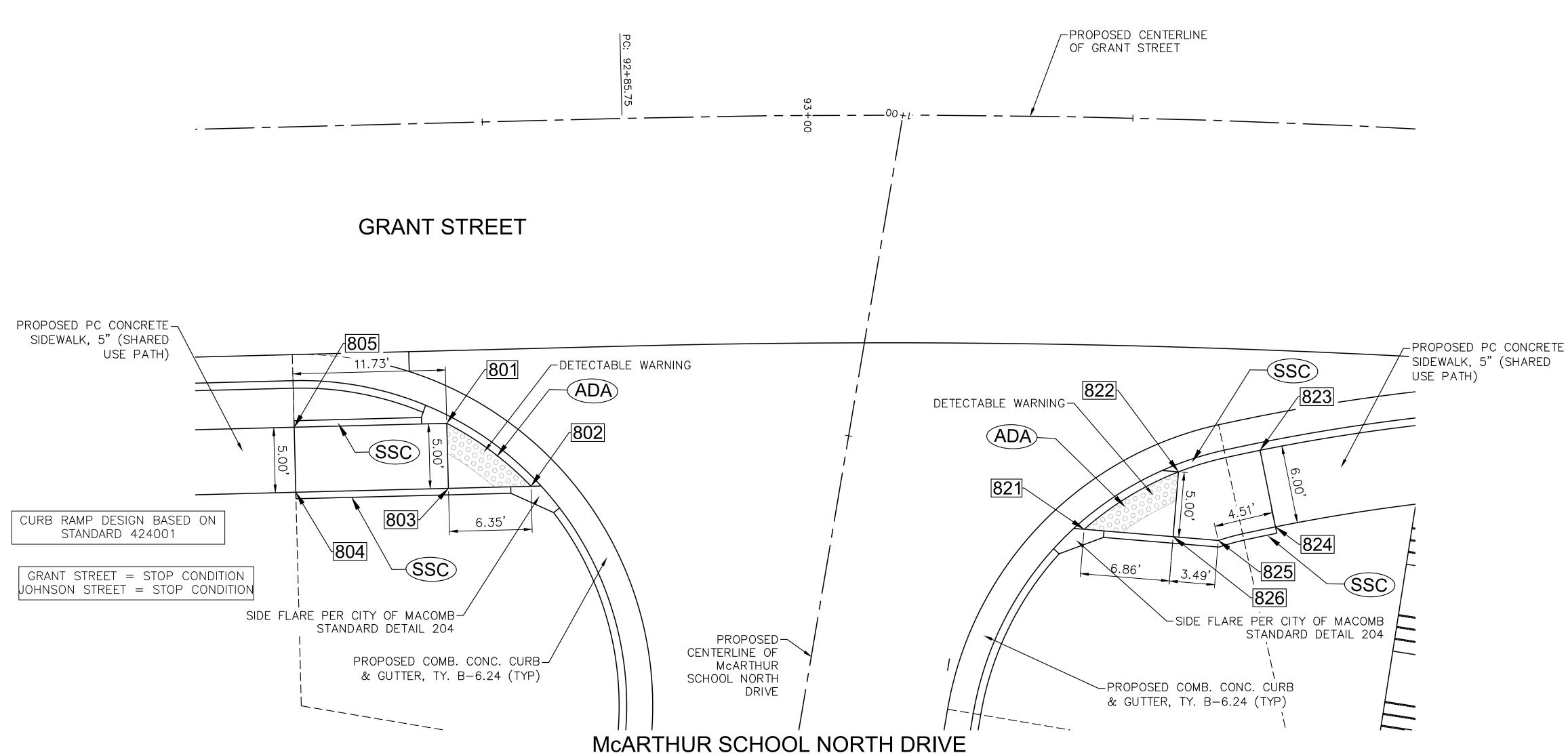
ADA DETAILS										
JOHNSON STREET RECONSTRUCTION MACOMB, ILLINOIS										
	SHEET NO.	69	OF	107	SHEETS					

SCALE:

GRANT STREET SIDEWALK COMPLIANCE TABLE

at McARTHUR SCHOOL NORTH DRIVE

Point Station Offset Elevation FEET Point to Point Sidewalk Designation Distance* Δ Elevation Slope Legally Acceptable Range Remarks												
McCarthur School North Drive Lt, SW Side: 801 92+71.69 23.08 678.49 801 802 Crosswalk Cross Slope - Yield Condition 8.12 0.12 1.5% 0.0% to 2.0%	Point	Station			Point to Point		Sidewalk Designation			•	Range	Remarks
801 92+71.69 23.08 678.49 801 802 Crosswalk Cross Slope - Yield Condition 8.12 0.12 1.5% 0.0% to 2.0% 802 92+78.03 28.08 678.61 802 803 Landing/Turning Space 6.34 -0.04 -0.6% 0.1% to 2.0% 803 92+71.69 28.08 678.57 803 804 Ramp Running Slope 11.73 0.85 7.2% 0.5% to 8.3% 804 92+59.96 28.08 679.35 805 801 Ramp Cross Slope 5.00 -0.07 -1.4% 0.1% to 2.0% 805 92+59.96 23.08 679.35 805 801 Ramp Cross Slope 11.73 -0.86 -7.3% 0.5% to 8.3% McARTHUR SCHHOOL NORTH DRIVE RT, SE SIDE: 821 93+21.89 31.68 678.39 821 822 Crosswalk Cross Slope - Yield Condition 8.53 -0.10 -1.2% 0.0% to 2.0% 822 93+29.30 27.09 678.29 822 823 Sidewalk Running Slope </td <td></td> <td>McCADTHIID</td> <td>SCHOOL NO</td> <td>DTH DDIVE</td> <td>IT SWELL</td> <td>NE.</td> <td></td> <td>F</td> <td>FI</td> <td>%</td> <td>Pos. or Neg.</td> <td></td>		McCADTHIID	SCHOOL NO	DTH DDIVE	IT SWELL	NE.		F	FI	%	Pos. or Neg.	
802 92+78.03 28.08 678.61 802 803 Landing/Turning Space 6.34 -0.04 -0.6% 0.1% to 2.0% 803 92+71.69 28.08 678.57 803 804 Ramp Running Slope 11.73 0.85 7.2% 0.5% to 8.3% 804 92+59.96 28.08 679.42 804 805 Ramp Cross Slope 5.00 -0.07 -1.4% 0.1% to 2.0% 805 92+59.96 23.08 679.35 805 801 Ramp Running Slope 11.73 -0.86 -7.3% 0.5% to 8.3% 805 92+59.96 23.08 679.35 805 801 Ramp Running Slope 11.73 -0.86 -7.3% 0.5% to 8.3% 805 92+59.96 23.08 679.35 805 801 Ramp Running Slope 5.00 -0.08 -1.6% 0.1% to 2.0% 821 93+21.89 31.68 678.39 821 822 Crosswalk Cross Slope - Yield Condition 8.53 -0.10 -1.2% 0.											0.0% to 2.0%	
803 92+71.69 28.08 678.57 803 804 Ramp Running Slope 11.73 0.85 7.2% 0.5% to 8.3% 804 92+59.96 28.08 679.42 804 805 Ramp Cross Slope 5.00 -0.07 -1.4% 0.1% to 2.0% 805 92+59.96 23.08 679.35 805 801 Ramp Running Slope 11.73 -0.86 -7.3% 0.5% to 8.3% McARTHUR SCHHOOL NORTH DRIVE RT, SE SIDE: 821 93+21.89 31.68 678.39 821 822 Crosswalk Cross Slope - Yield Condition 8.53 -0.10 -1.2% 0.0% to 2.0% 822 93+29.30 27.09 678.29 822 823 Sidewalk Running Slope 6.49 0.23 3.5% 0.5% to 5.0% 823 93+35.72 25.22 678.52 823 824 Sidewalk Running Slope 6.00 0.09 1.5% 0.5% to 2.0% 824 93+37.19 31.05 678.61 824 825 Sidewalk Running Slope												
804 92+59.96 28.08 679.42 804 805 Ramp Cross Slope 5.00 -0.07 -1.4% 0.1% to 2.0% 805 92+59.96 23.08 679.35 805 801 Ramp Running Slope 11.73 -0.86 -7.3% 0.5% to 8.3% McARTHUR SCHHOOL NORTH DRIVE RT, SE SIDE: 821 93+21.89 31.68 678.39 821 822 Crosswalk Cross Slope - Yield Condition 8.53 -0.10 -1.2% 0.0% to 2.0% 822 93+29.30 27.09 678.29 822 823 Sidewalk Running Slope 6.49 0.23 3.5% 0.5% to 5.0% 823 93+35.72 25.22 678.52 823 824 Sidewalk Cross Slope 6.00 0.09 1.5% 0.5% to 2.0% 824 93+37.19 31.05 678.61 824 825 Sidewalk Running Slope 4.51 -0.13 -2.9% 0.5% to 5.0% 825 93+32.66 32.26 678.48 825 Sidewalk Running Slope 3.49											i	
805 92+59.96 23.08 679.35 805 801 Ramp Running Slope 11.73 -0.86 -7.3% 0.5% to 8.3% McARTHUR SCHHOOL NORTH DRIVE RT, SE SIDE: 821 93+21.89 31.68 678.39 821 822 Crosswalk Cross Slope - Yield Condition 8.53 -0.10 -1.2% 0.0% to 2.0% 822 93+29.30 27.09 678.29 822 823 Sidewalk Running Slope 6.49 0.23 3.5% 0.5% to 5.0% 823 93+35.72 25.22 678.52 823 824 Sidewalk Cross Slope 6.00 0.09 1.5% 0.5% to 5.0% 824 93+37.19 31.05 678.61 824 825 Sidewalk Running Slope 4.51 -0.13 -2.9% 0.5% to 5.0% 825 93+32.66 32.26 678.48 825 826 Sidewalk Running Slope 3.49 -0.10 -2.9% 0.5% to 5.0% 826 93+29.03 32.08 678.38 826 821 Landing/Turning Space												
McARTHUR SCHHOOL NORTH DRIVE RT, SE SIDE: 821 93+21.89 31.68 678.39 821 822 Crosswalk Cross Slope - Yield Condition 8.53 -0.10 -1.2% 0.0% to 2.0% 822 93+29.30 27.09 678.29 822 823 Sidewalk Running Slope 6.49 0.23 3.5% 0.5% to 5.0% 823 93+35.72 25.22 678.52 823 824 Sidewalk Cross Slope 6.00 0.09 1.5% 0.5% to 2.0% 824 93+37.19 31.05 678.61 824 825 Sidewalk Running Slope 4.51 -0.13 -2.9% 0.5% to 5.0% 825 93+32.66 32.26 678.48 825 826 Sidewalk Running Slope 3.49 -0.10 -2.9% 0.5% to 5.0% 826 93+29.03 32.08 678.38 826 821 Landing/Turning Space 6.86 0.01 0.2% 0.1% to 2.0%												
McARTHUR SCHHOOL NORTH DRIVE RT, SE SIDE: 821 93+21.89 31.68 678.39 821 822 Crosswalk Cross Slope - Yield Condition 8.53 -0.10 -1.2% 0.0% to 2.0% 822 93+29.30 27.09 678.29 822 823 Sidewalk Running Slope 6.49 0.23 3.5% 0.5% to 5.0% 823 93+35.72 25.22 678.52 823 824 Sidewalk Cross Slope 6.00 0.09 1.5% 0.5% to 2.0% 824 93+37.19 31.05 678.61 824 825 Sidewalk Running Slope 4.51 -0.13 -2.9% 0.5% to 5.0% 825 93+32.66 32.26 678.48 825 826 Sidewalk Running Slope 3.49 -0.10 -2.9% 0.5% to 5.0% 826 93+29.03 32.08 678.38 826 821 Landing/Turning Space 6.86 0.01 0.2% 0.1% to 2.0%	805	92+59.96	23.08	679.35			Ramp Running Slope	11.73	-0.86	-7.3%	0.5% to 8.3%	
821 93+21.89 31.68 678.39 821 822 Crosswalk Cross Slope - Yield Condition 8.53 -0.10 -1.2% 0.0% to 2.0% 822 93+29.30 27.09 678.29 822 823 Sidewalk Running Slope 6.49 0.23 3.5% 0.5% to 5.0% 823 93+35.72 25.22 678.52 823 824 Sidewalk Cross Slope 6.00 0.09 1.5% 0.5% to 2.0% 824 93+37.19 31.05 678.61 824 825 Sidewalk Running Slope 4.51 -0.13 -2.9% 0.5% to 5.0% 825 93+32.66 32.26 678.48 825 826 Sidewalk Running Slope 3.49 -0.10 -2.9% 0.5% to 5.0% 826 93+29.03 32.08 678.38 826 821 Landing/Turning Space 6.86 0.01 0.2% 0.1% to 2.0%					803	801	Landing/Turning Space	5.00	-0.08	-1.6%	0.1% to 2.0%	
821 93+21.89 31.68 678.39 821 822 Crosswalk Cross Slope - Yield Condition 8.53 -0.10 -1.2% 0.0% to 2.0% 822 93+29.30 27.09 678.29 822 823 Sidewalk Running Slope 6.49 0.23 3.5% 0.5% to 5.0% 823 93+35.72 25.22 678.52 823 824 Sidewalk Cross Slope 6.00 0.09 1.5% 0.5% to 2.0% 824 93+37.19 31.05 678.61 824 825 Sidewalk Running Slope 4.51 -0.13 -2.9% 0.5% to 5.0% 825 93+32.66 32.26 678.48 825 826 Sidewalk Running Slope 3.49 -0.10 -2.9% 0.5% to 5.0% 826 93+29.03 32.08 678.38 826 821 Landing/Turning Space 6.86 0.01 0.2% 0.1% to 2.0%												
822 93+29.30 27.09 678.29 822 823 Sidewalk Running Slope 6.49 0.23 3.5% 0.5% to 5.0% 823 93+35.72 25.22 678.52 823 824 Sidewalk Cross Slope 6.00 0.09 1.5% 0.5% to 2.0% 824 93+37.19 31.05 678.61 824 825 Sidewalk Running Slope 4.51 -0.13 -2.9% 0.5% to 5.0% 825 93+32.66 32.26 678.48 825 826 Sidewalk Running Slope 3.49 -0.10 -2.9% 0.5% to 5.0% 826 93+29.03 32.08 678.38 826 821 Landing/Turning Space 6.86 0.01 0.2% 0.1% to 2.0%		McARTHUR S	CHHOOL NO	ORTH DRIVE	RT, SE SID	E:						
822 93+29.30 27.09 678.29 822 823 Sidewalk Running Slope 6.49 0.23 3.5% 0.5% to 5.0% 823 93+35.72 25.22 678.52 823 824 Sidewalk Cross Slope 6.00 0.09 1.5% 0.5% to 2.0% 824 93+37.19 31.05 678.61 824 825 Sidewalk Running Slope 4.51 -0.13 -2.9% 0.5% to 5.0% 825 93+32.66 32.26 678.48 825 826 Sidewalk Running Slope 3.49 -0.10 -2.9% 0.5% to 5.0% 826 93+29.03 32.08 678.38 826 821 Landing/Turning Space 6.86 0.01 0.2% 0.1% to 2.0%	821	93+21.89	31.68	678.39	821	822	Crosswalk Cross Slope - Yield Condition	8.53	-0.10	-1.2%	0.0% to 2.0%	
823 93+35.72 25.22 678.52 823 824 Sidewalk Cross Slope 6.00 0.09 1.5% 0.5% to 2.0% 824 93+37.19 31.05 678.61 824 825 Sidewalk Running Slope 4.51 -0.13 -2.9% 0.5% to 5.0% 825 93+32.66 32.26 678.48 825 826 Sidewalk Running Slope 3.49 -0.10 -2.9% 0.5% to 5.0% 826 93+29.03 32.08 678.38 826 821 Landing/Turning Space 6.86 0.01 0.2% 0.1% to 2.0%	822	93+29.30	27.09	678.29	822	823	Sidewalk Running Slope		0.23		0.5% to 5.0%	
824 93+37.19 31.05 678.61 824 825 Sidewalk Running Slope 4.51 -0.13 -2.9% 0.5% to 5.0% 825 93+32.66 32.26 678.48 825 826 Sidewalk Running Slope 3.49 -0.10 -2.9% 0.5% to 5.0% 826 93+29.03 32.08 678.38 826 821 Landing/Turning Space 6.86 0.01 0.2% 0.1% to 2.0%	823	93+35.72	25.22	678.52	823	824						
825 93+32.66 32.26 678.48 825 826 Sidewalk Running Slope 3.49 -0.10 -2.9% 0.5% to 5.0% 826 93+29.03 32.08 678.38 826 821 Landing/Turning Space 6.86 0.01 0.2% 0.1% to 2.0%												
826 93+29.03 32.08 678.38 826 821 Landing/Turning Space 6.86 0.01 0.2% 0.1% to 2.0%												
826 822 Landing/Turning Space 5.00 -0.09 -1.8% 0.1% to 2.0%												
					826	822	Landing/Turning Space	5.00	-0.09	-1.8%	0.1% to 2.0%	



PAVEMENT & SIDEWALK ELEVATIONS STA. 432+25, GRANT STREET & McARTHUR SCHOOL NORTH INTERSECTION

714 E. JACKSON STREET PH: 309.833.4594
MACOMB, IL 61455

PH: 309.833.4594
WWW.limegcorp.com

USER NAME = TAB	DESIGNED — LRR/MJC	REVISED — -
	DRAWN — TAB	REVISED — -
PLOT SCALE =	CHECKED — MJR/TAB	REVISED — ·
PLOT DATE = 01/11/2023	DATE - 01/11/2023	REVISED — -

STATE OF ILLINOIS DEPARTMENT OF TRANSPORTATION

ADA DETAILS										
J	JOHNSON STREET RECONSTRUCTION MACOMB, ILLINOIS									
	SHEET	NO.	70	OF	107	SHEETS				

RTE.	SEC ⁻	TION		COUNTY	TOTAL SHEETS	SHEET NO.			
5926	19-00155	5-00-P	McDONOUGH	107	70				
JOHNSON ST & GRANT ST CONTRACT NO. 89809									
ILLINOIS PROJECT NO. 11SC(152)									
		ILLIIVOIS	111000	101 110. 1100(102	<u>, </u>				

LEGEND:

ADA = PROPOSED ADA
DEPRESSED CURB

SSC = PROPOSED 6" WIDE CONC

R = PROPOSED RAMP

L = PROPOSED LANDING

= SIDEWALK ELEVATION POINT LOCATION & NUMBER

SIDEWALK SIDE CURB

+ 682.73 = PAVEMENT ELEVATION POINT & ELEVATION

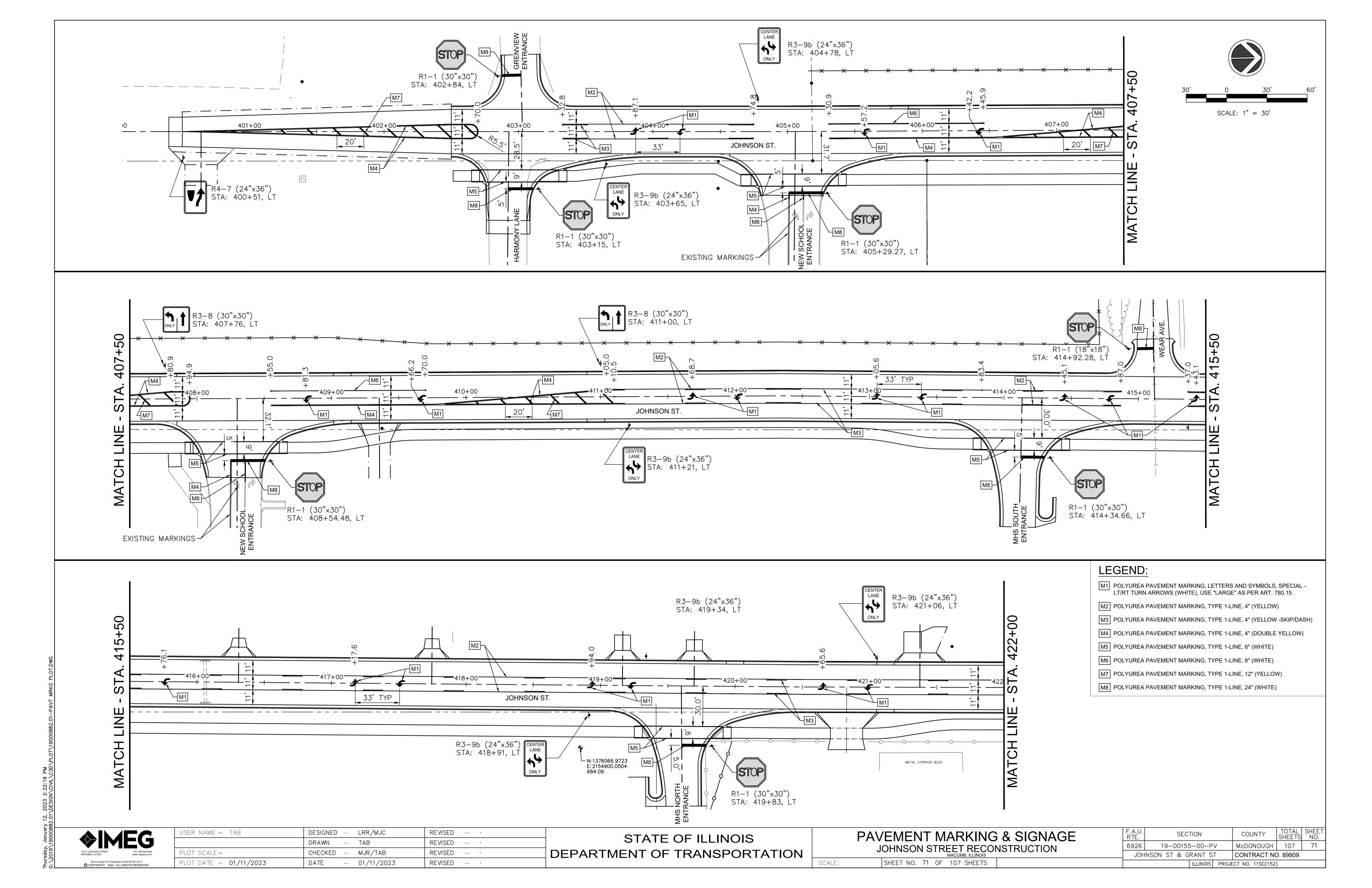
---- = GRADE REFERENCE LINE

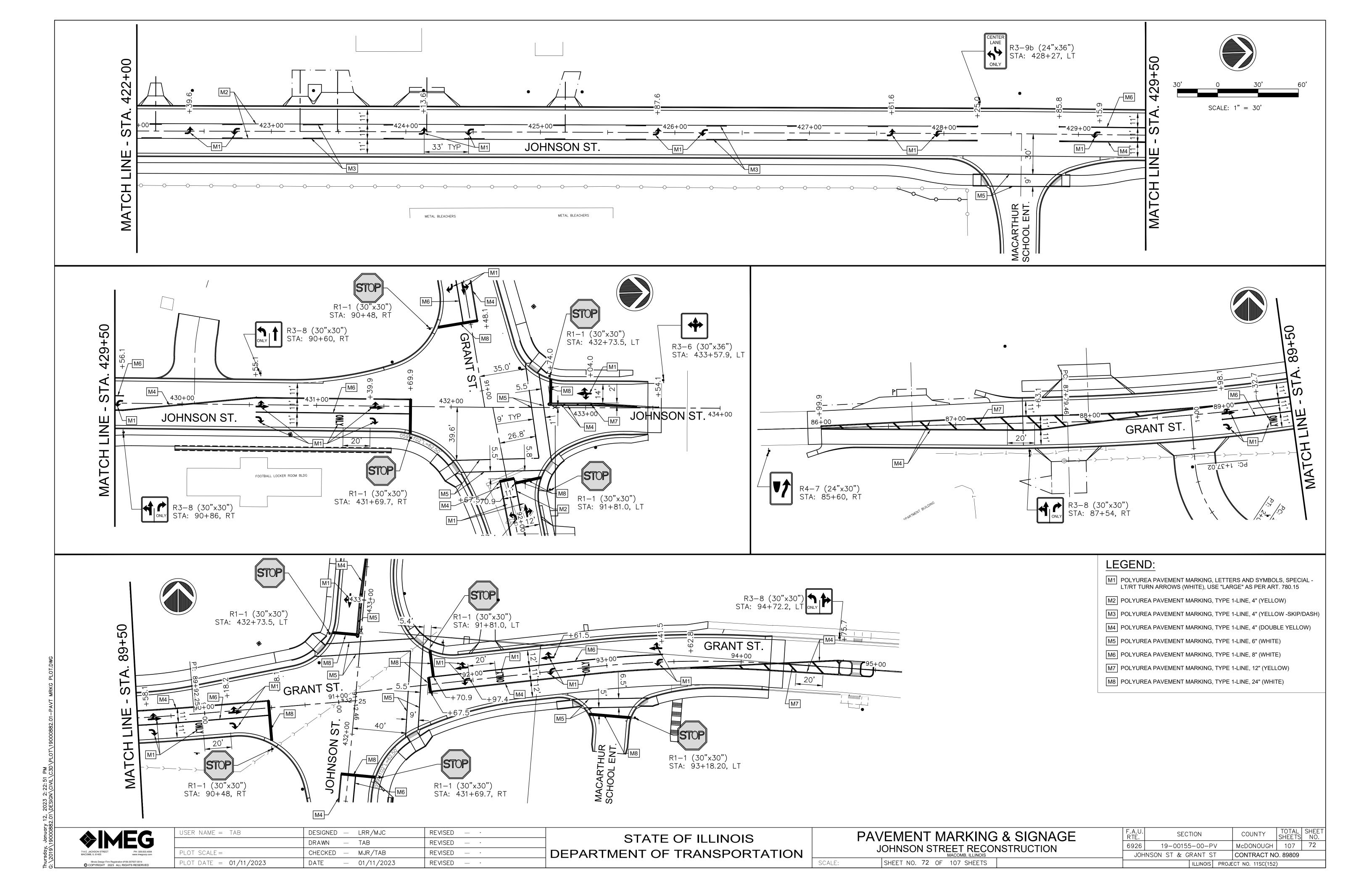
1.00% SLOPE

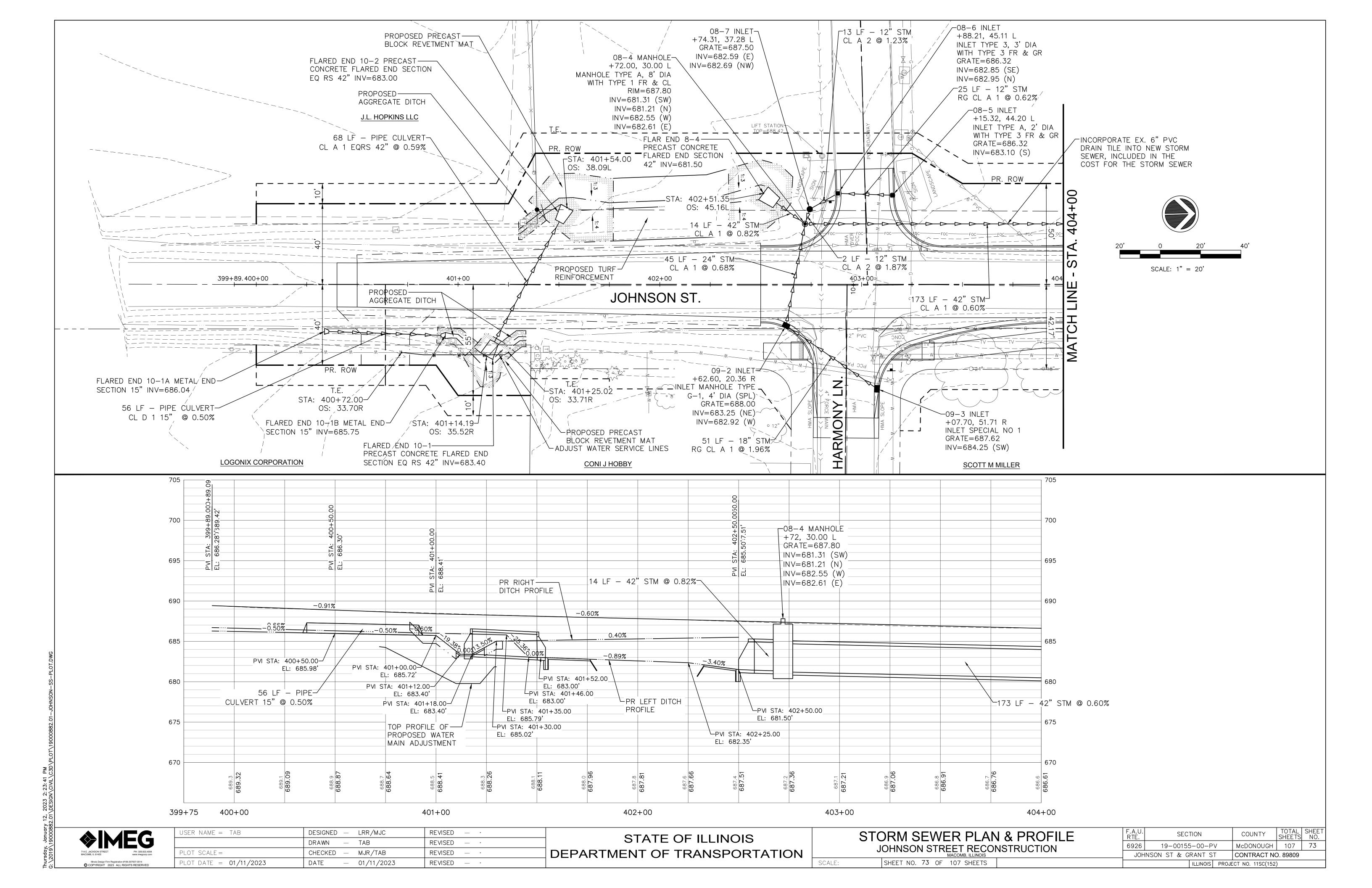
GENERAL NOTES:

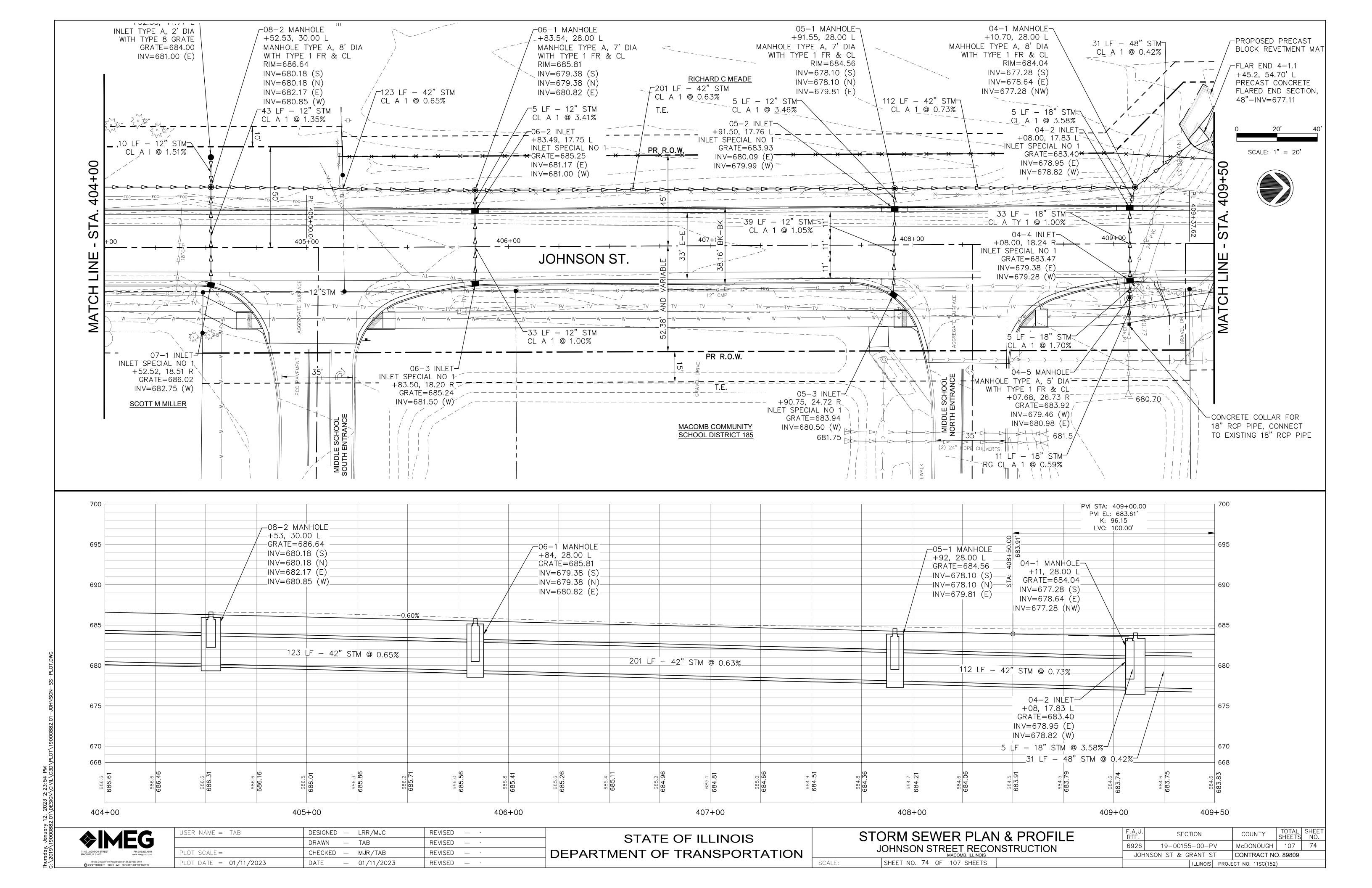
SCALE: 1" = 5

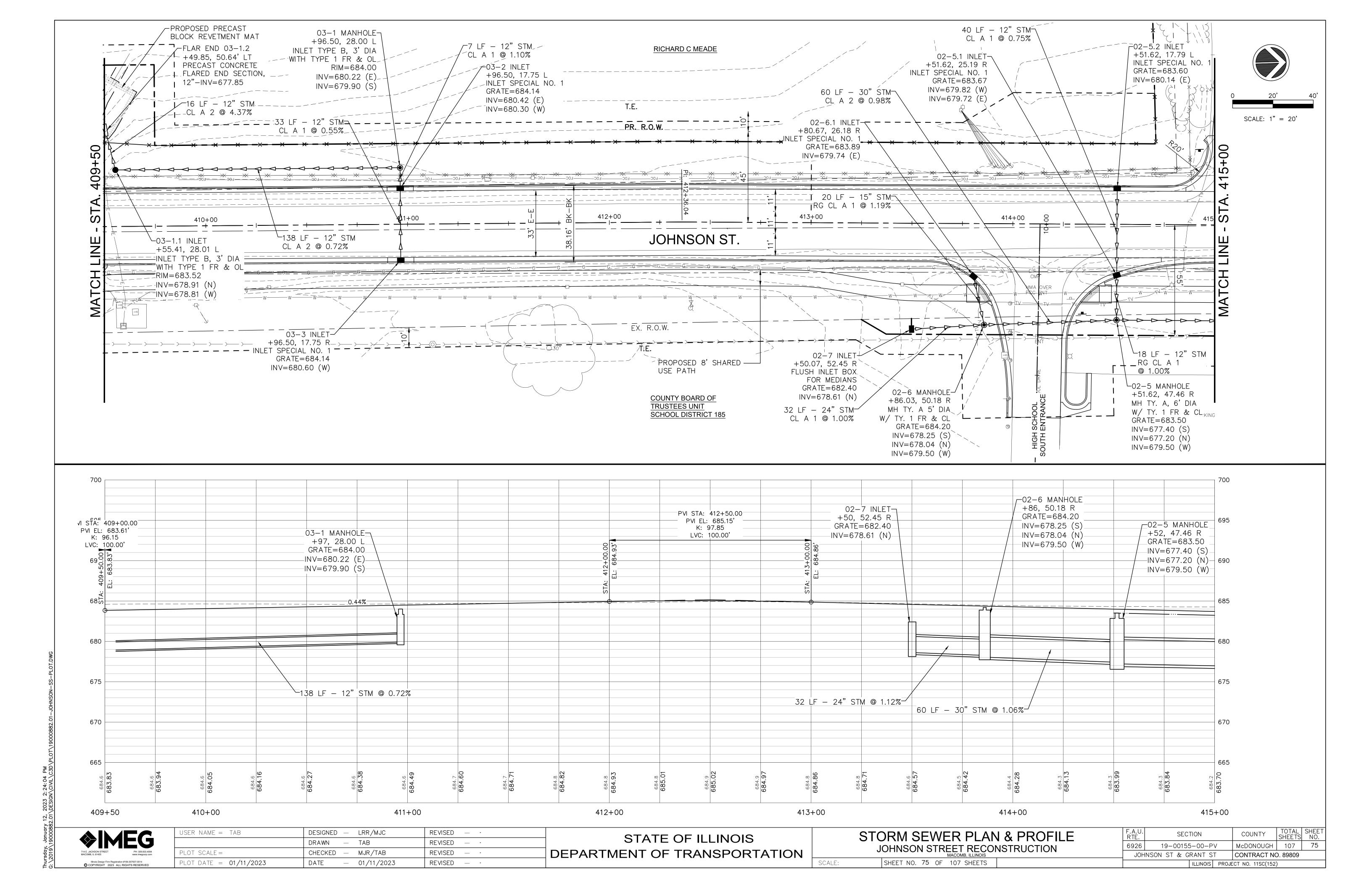
- 1. ALL SPOT GRADES ARE TOP / EDGE OF PAVEMENT, SIDEWALK BREAKS, TOP / EDGE OF SIDEWALK, AND TOP OF DRIVEWAYS UNLESS NOTED OTHERWISE.
- 2. ALL ADA RAMPS SHALL HAVE A 1/2" DEPRESSED CURB AND 5% MAX GUTTER SLOPE PER STANDARD 606001.
- 3. INCLUDE ALL COST FOR 6" WIDE CONCRETE SIDEWALK SIDE CURBS IN THE SIDEWALK UNIT PRICE BID AND NO ADDITIONAL COMPENSATION WILL BE ALLOWED.
- 4. LANDING (UPPER & LOWER) AND TURNING AREAS ARE DESIGNATED WITH A "L".

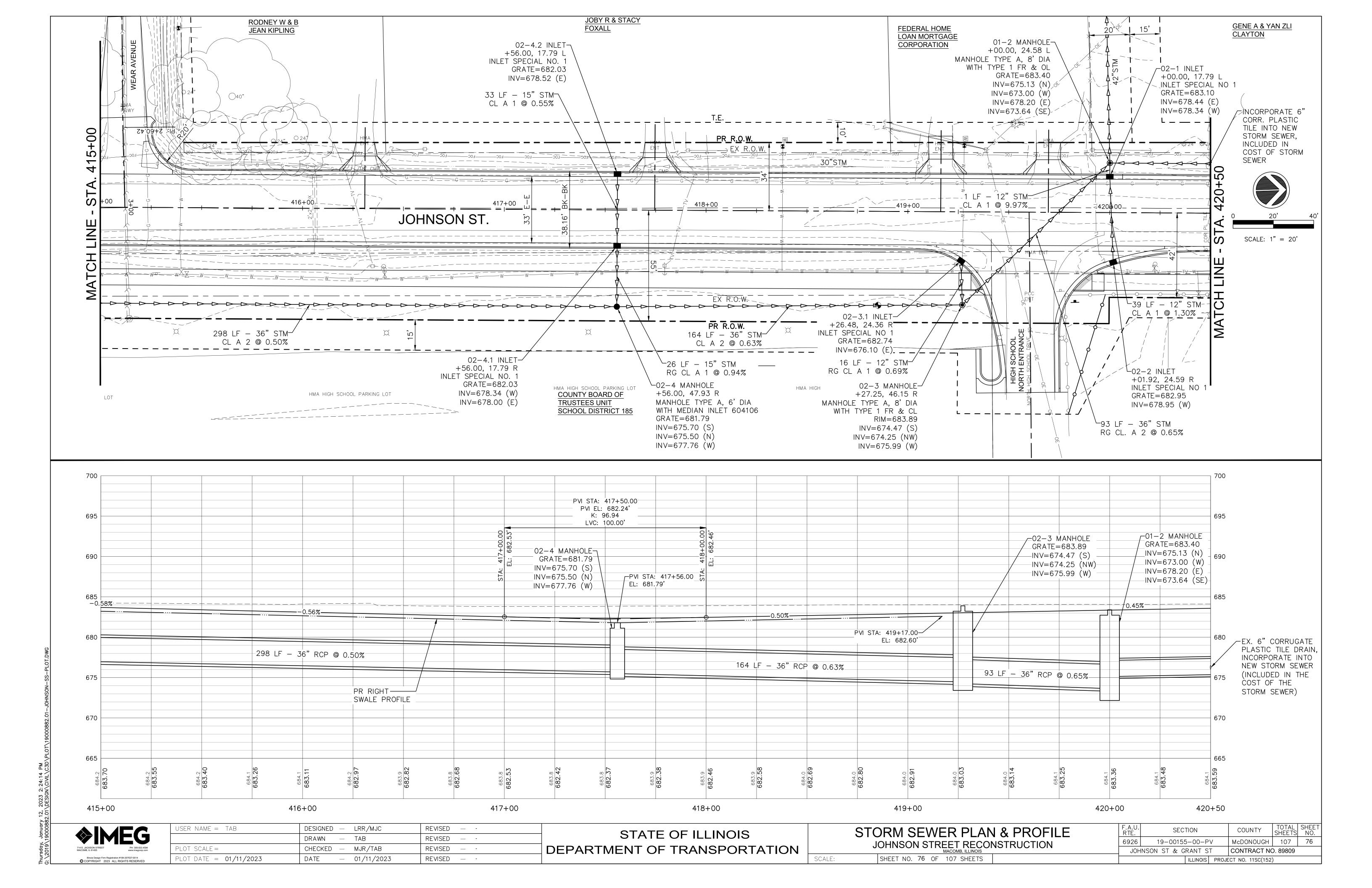


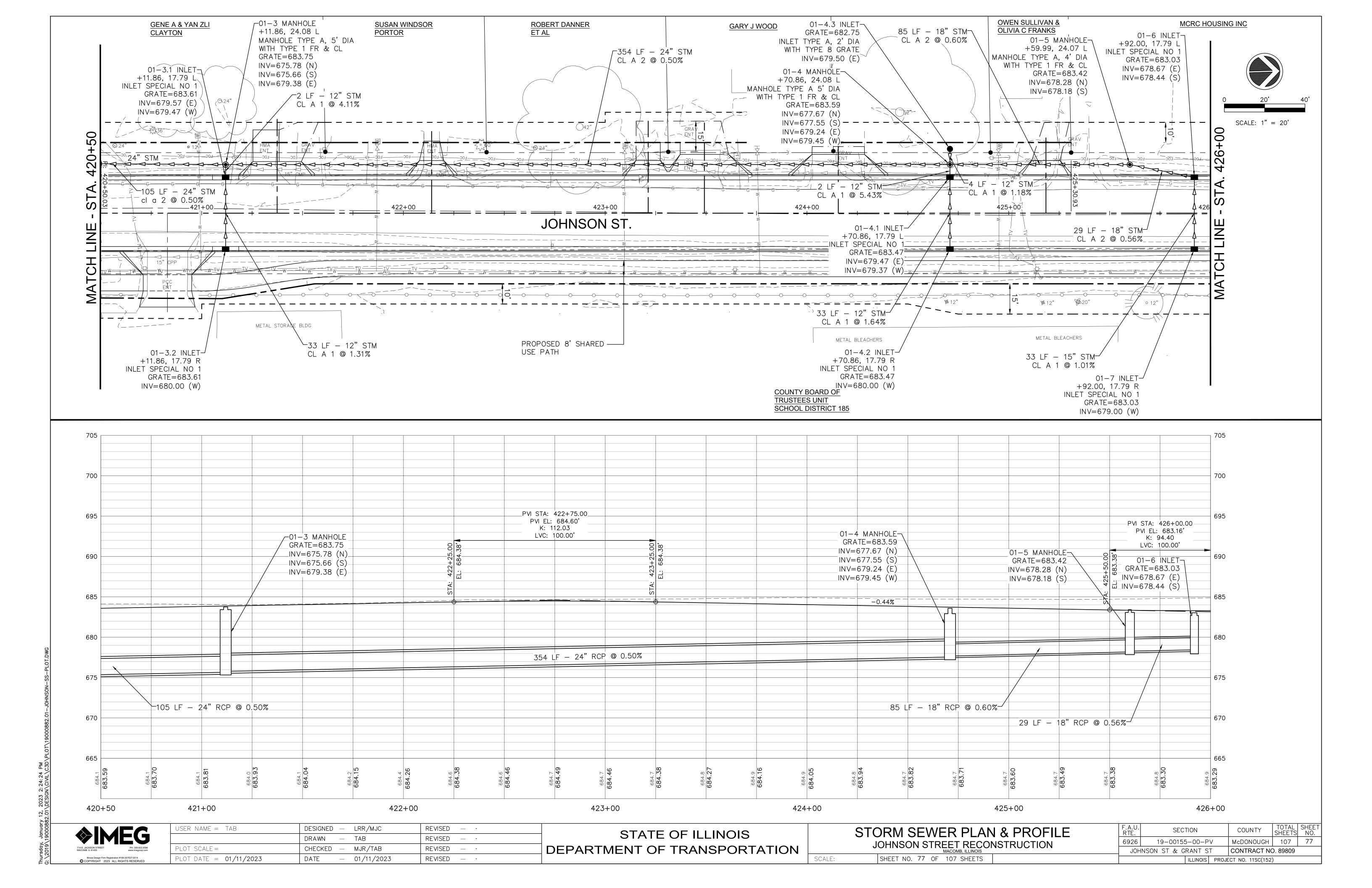


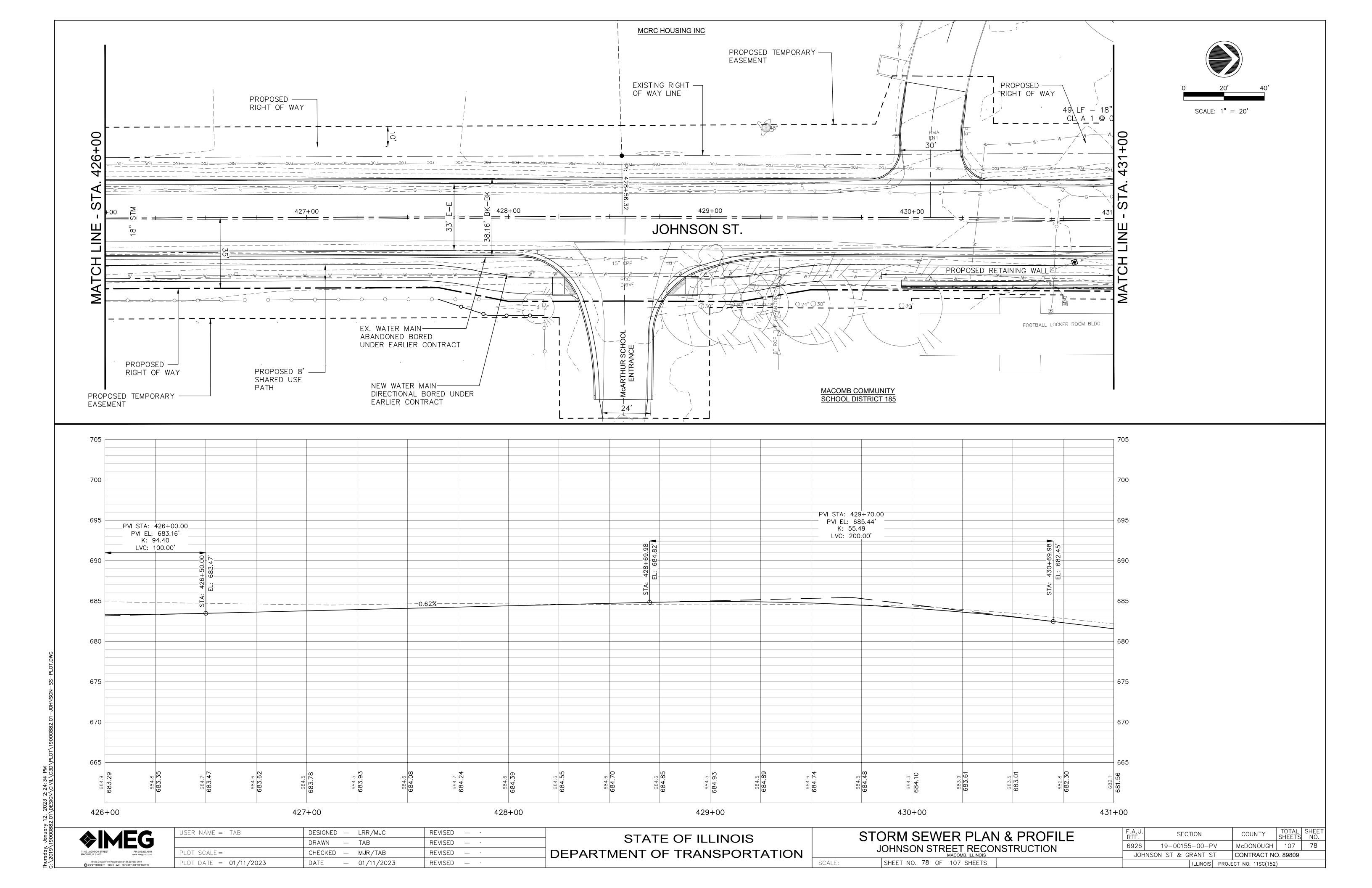


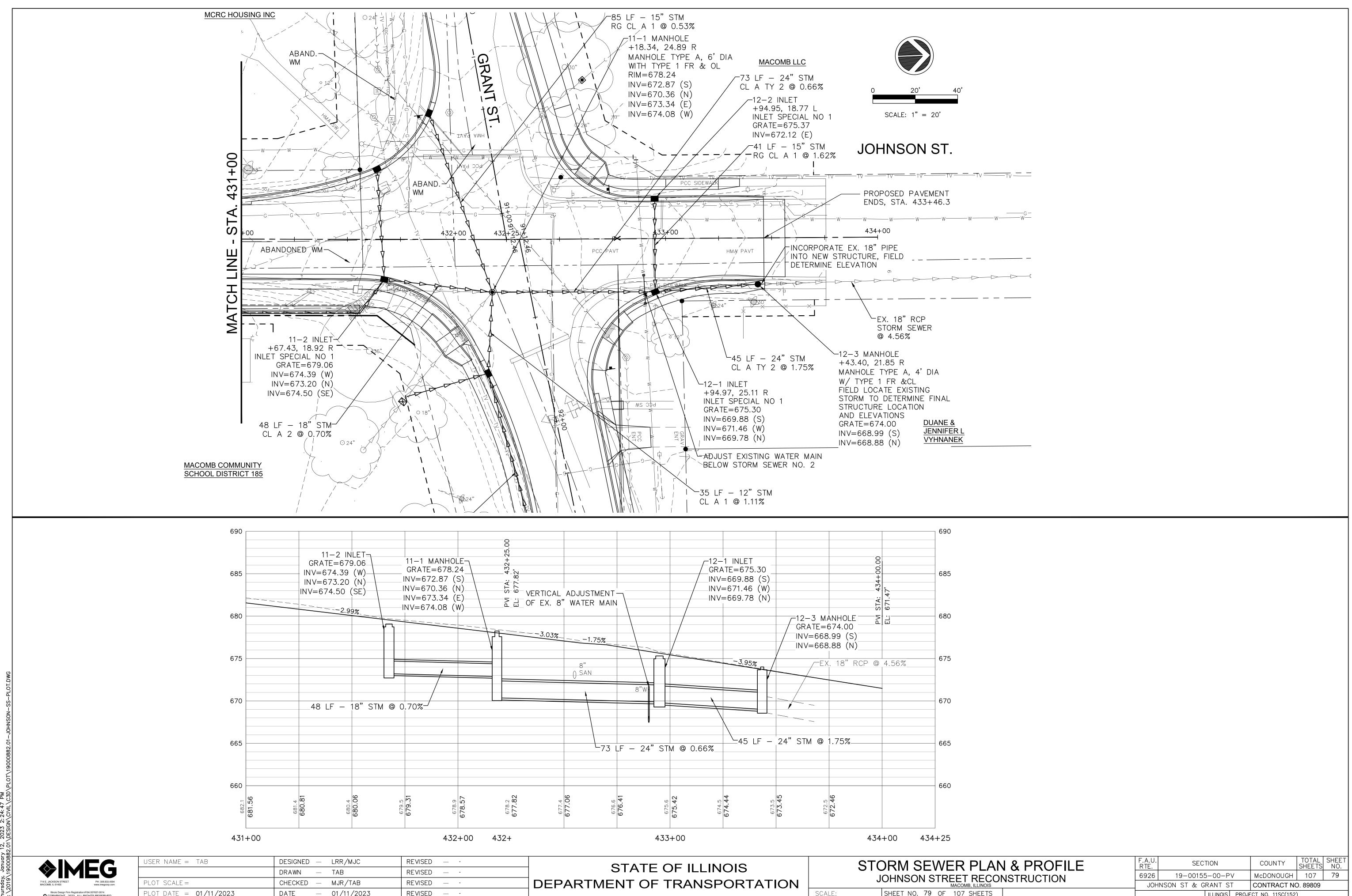








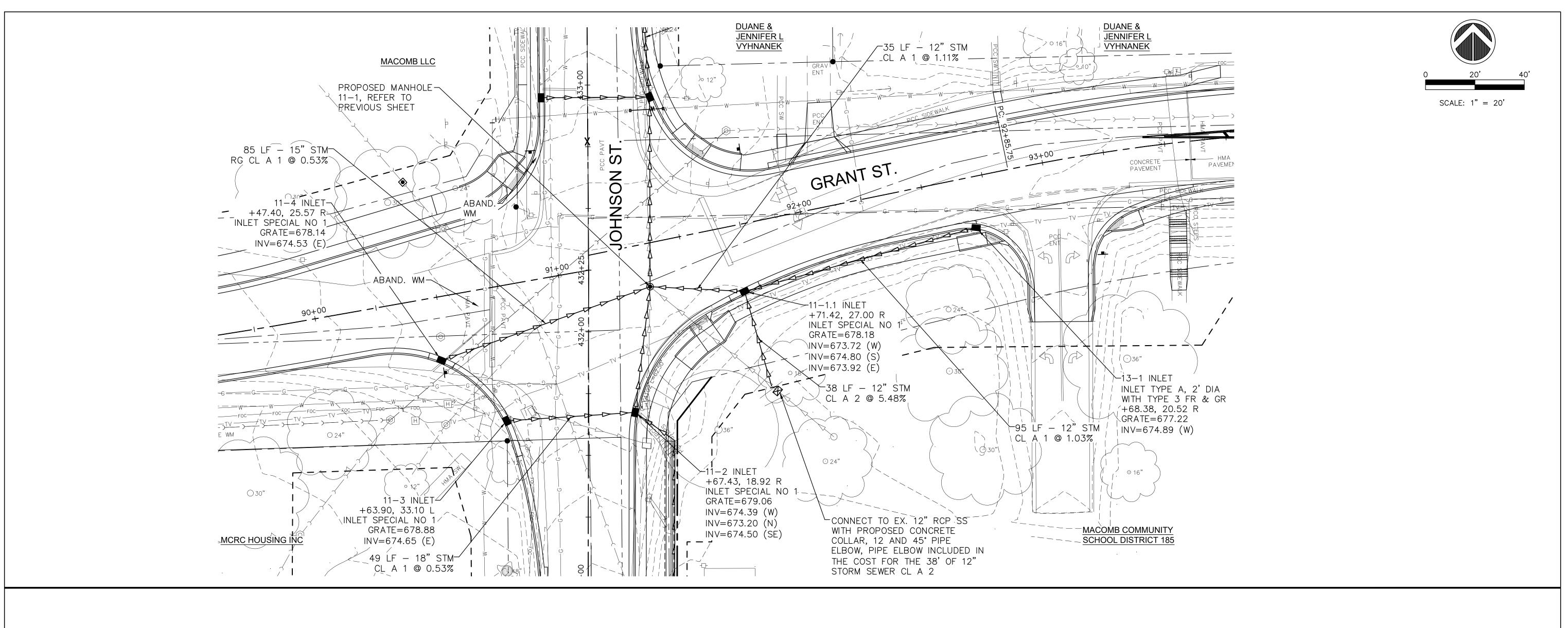


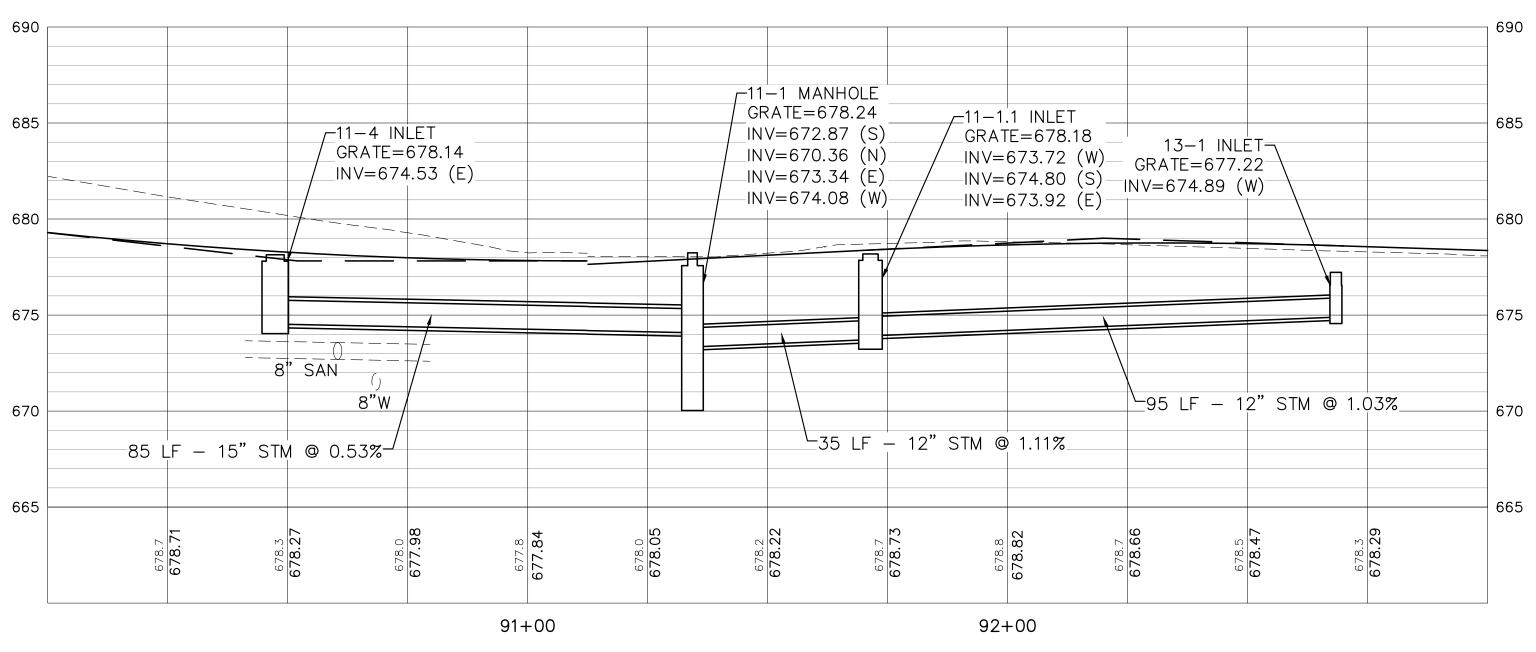


PLOT DATE = 01/11/2023— 01/11/2023 REVISED - -DATE

SHEET NO. 79 OF 107 SHEETS

ILLINOIS PROJECT NO. 11SC(152)





714 E. JACKSON STREET
MACOMB, IL 61455

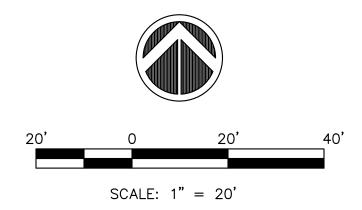
PH: 309.833.4594
www.imegcorp.com

U	SER NAME = TAB	DESIGNED	_	LRR/MJC	REVISED — -	
		DRAWN	_	TAB	REVISED	
Р	LOT SCALE =	CHECKED	_	MJR/TAB	REVISED - ·	
Р	LOT DATE = 01/11/2023	DATE	_	01/11/2023	REVISED — ·	

STATE OF ILLINOIS
DEPARTMENT OF TRANSPORTATION

STORM SEWER PLAN AND PROFILE JOHNSON STREET RECONSTRUCTION MACOMB, ILLINOIS						
SCALE:	SHEET NO. 80 OF 107 SHEETS					

RIE.	DN	COUNTY	SHEETS	NO.	
6926 19-00155-	00-PV	McDONOUGH	80		
JOHNSON ST & GR	CONTRACT NO). 89809			
ILLINOIS PROJECT NO. 11SC(152)					

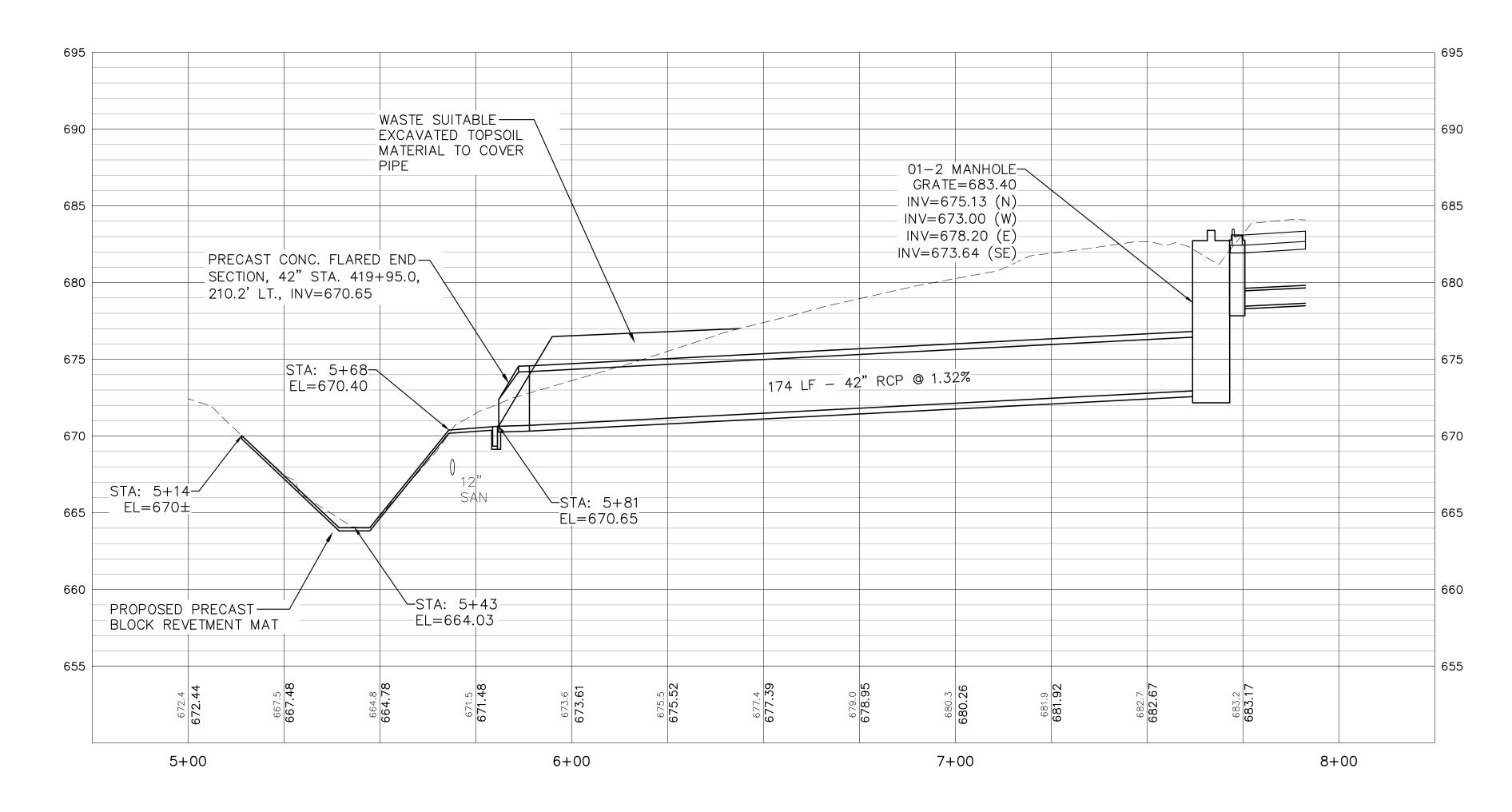


McDONOUGH 107 81

CONTRACT NO. 89809

COUNTY BOARD OF TRUSTEES UNIT SCHOOL DISTRICT 185

LT. STA. 420+00




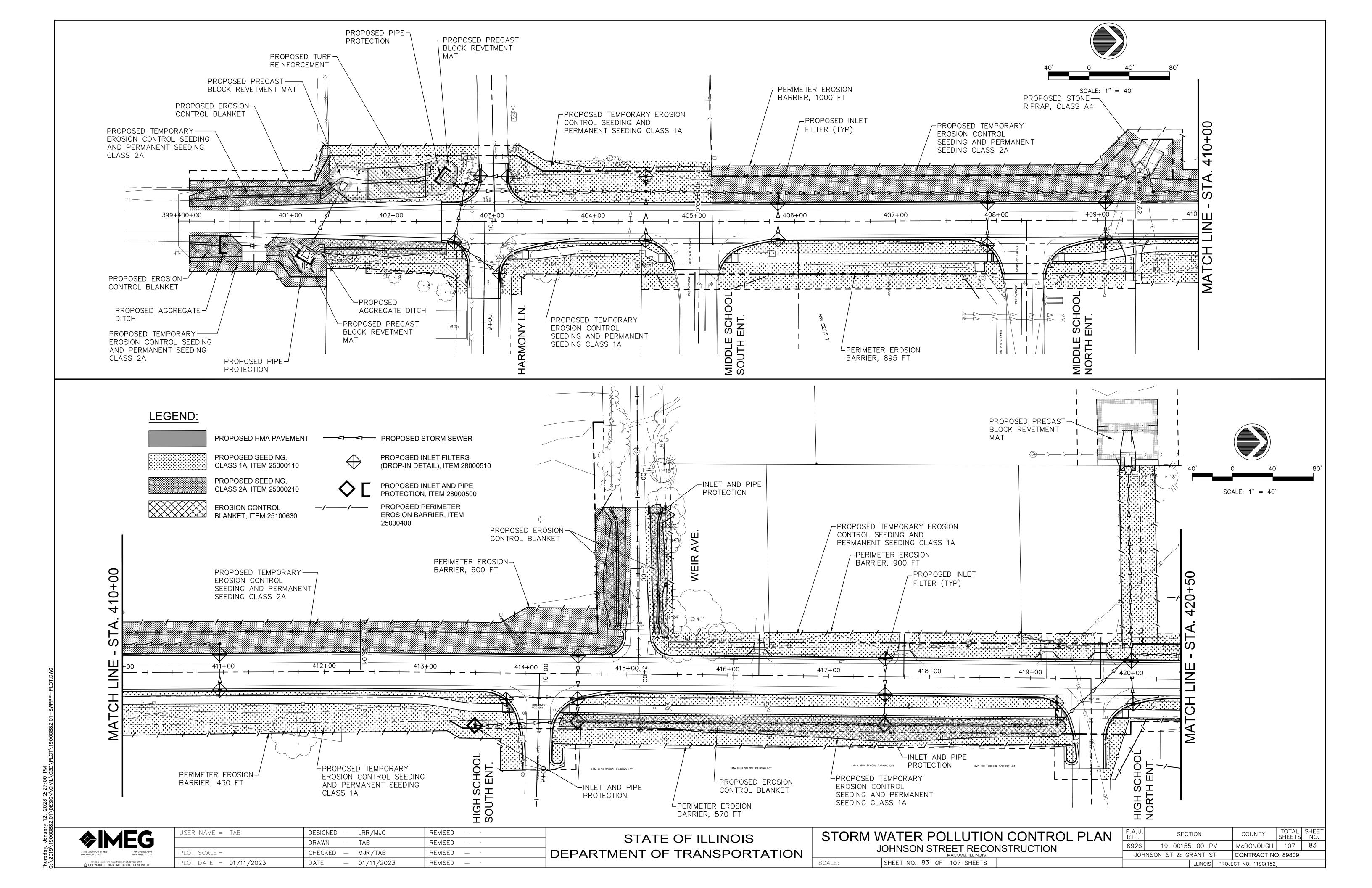
♦IM	EG
714 E. JACKSON STREET MACOMB, IL 61455	PH: 309.833.4594 www.imegcorp.com
Illinois Design Firm Registration COPYRIGHT 2023 ALL F	

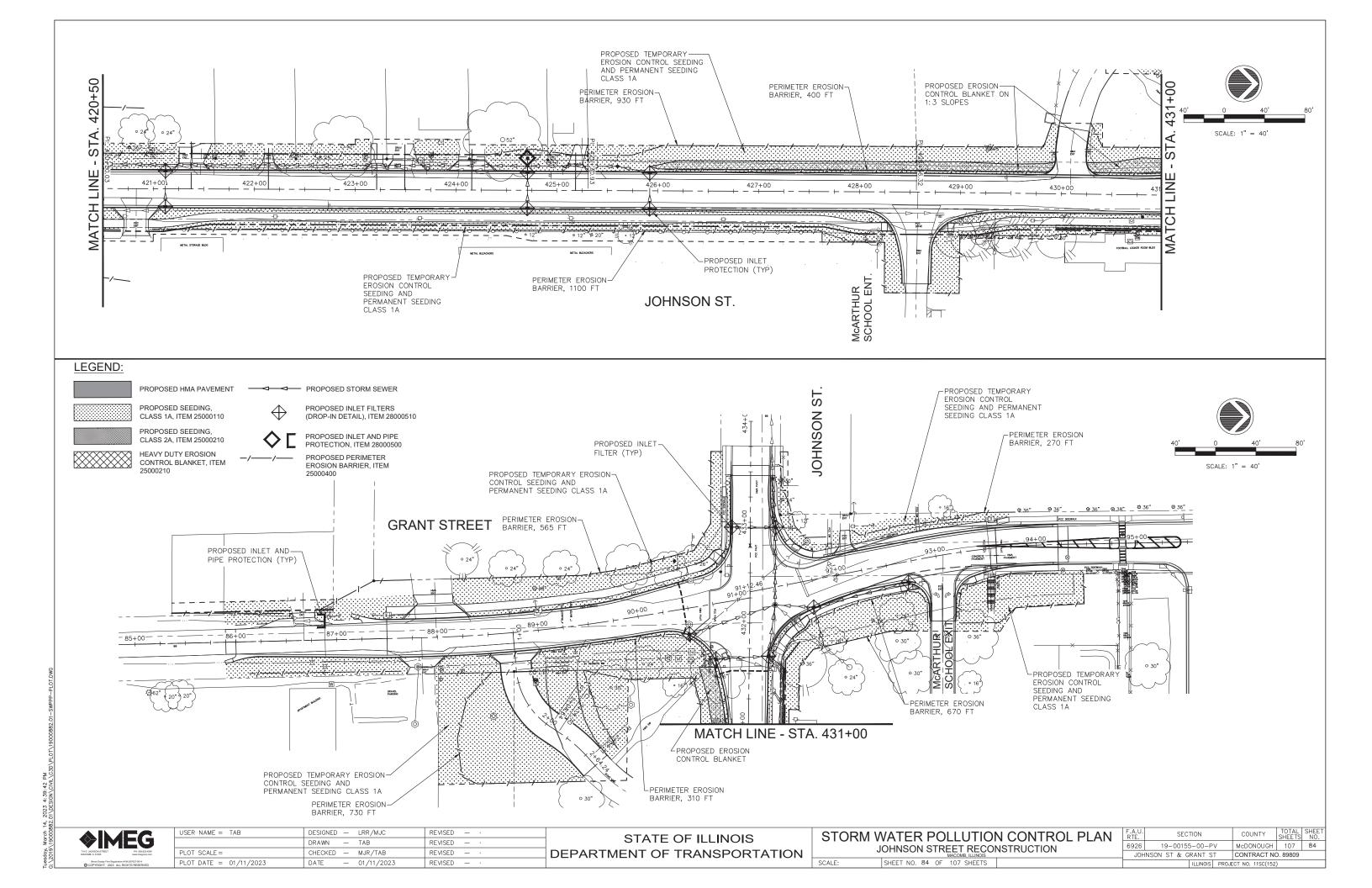
U	SER NAME = TAB	DESIGNED	_	LRR/MJC	REVISED — -	
		DRAWN	_	TAB	REVISED	
Р	LOT SCALE =	CHECKED	_	MJR/TAB	REVISED - ·	
Р	LOT DATE = 01/11/2023	DATE	_	01/11/2023	REVISED — ·	

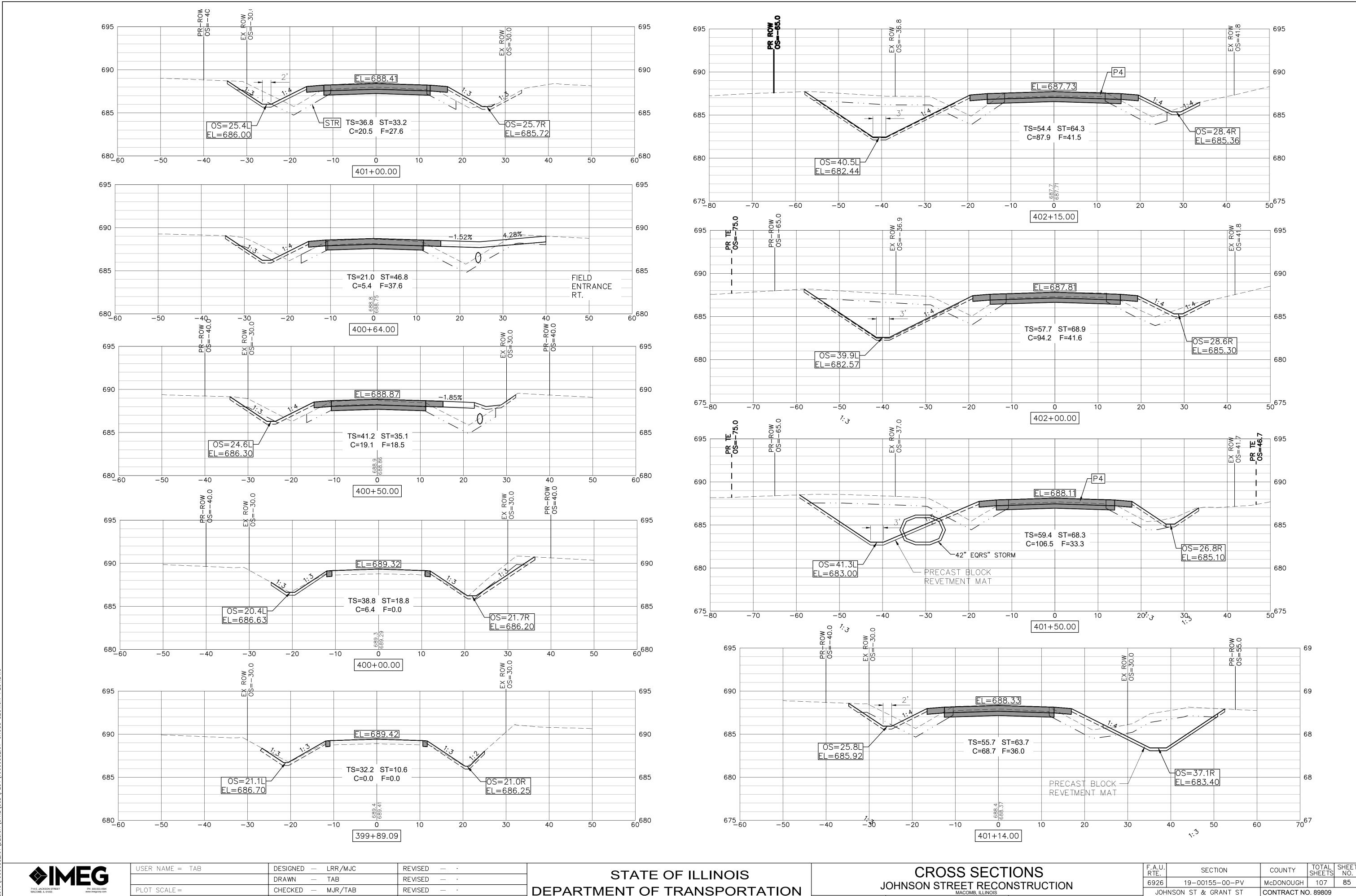
STATE OF ILLINOIS	
DEPARTMENT OF TRANSPORTATION	_

OFFSITE STORM SEWER PLAN AND PROFILE	F.A.U. RTE.	SEC	TION		COUNTY	SH
JOHNSON STREET RECONSTRUCTION	6926	19-00155	5-00-PV	/	McDONOUGH	
MACOMB, ILLINOIS	JOH	INSON ST & G	RANT ST CONT		CONTRACT NO	J. 8
SCALE: SHEET NO. 81 OF 107 SHEETS			ILLINOIS	PROJE	CT NO. 11SC(152))







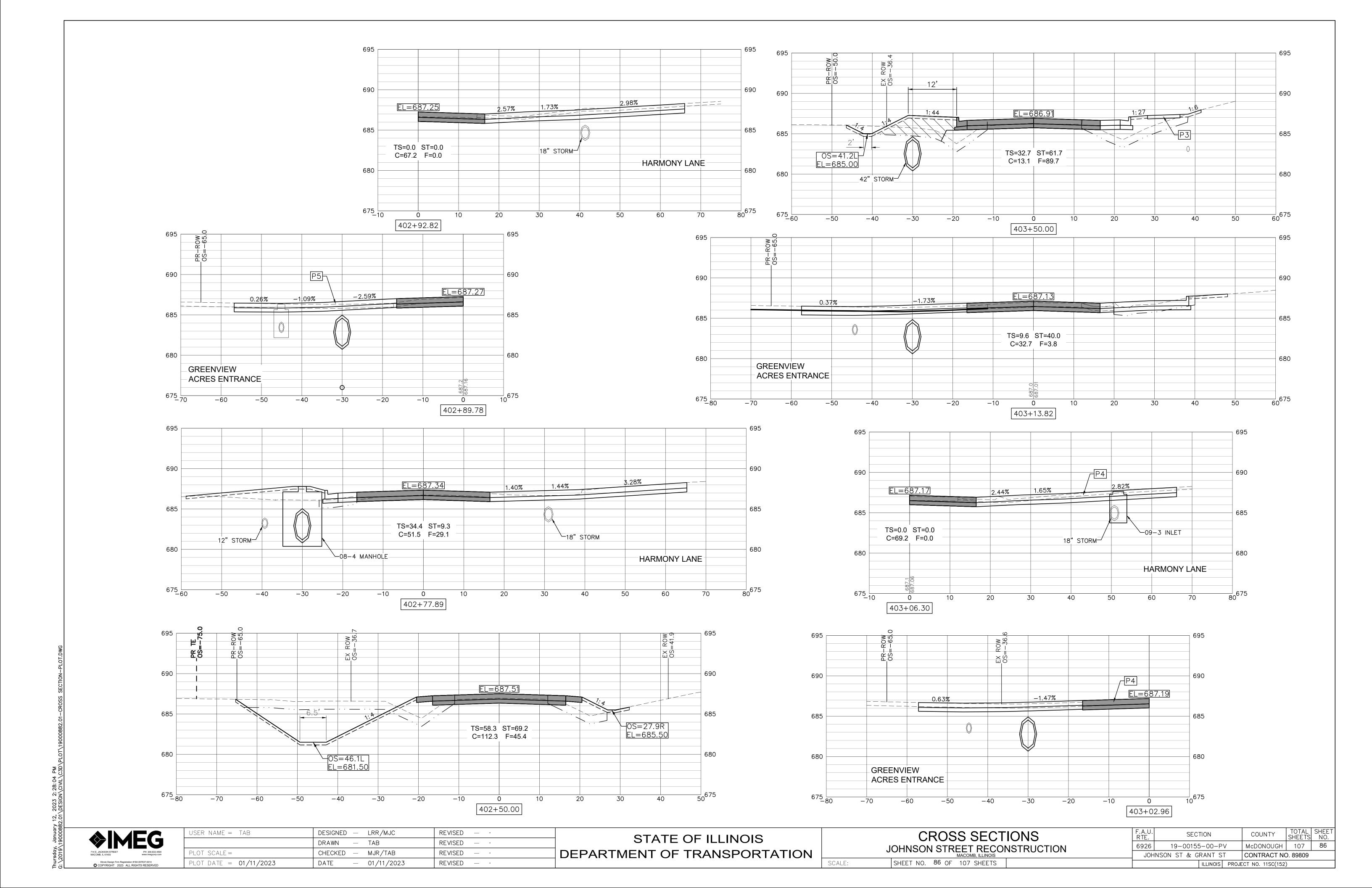


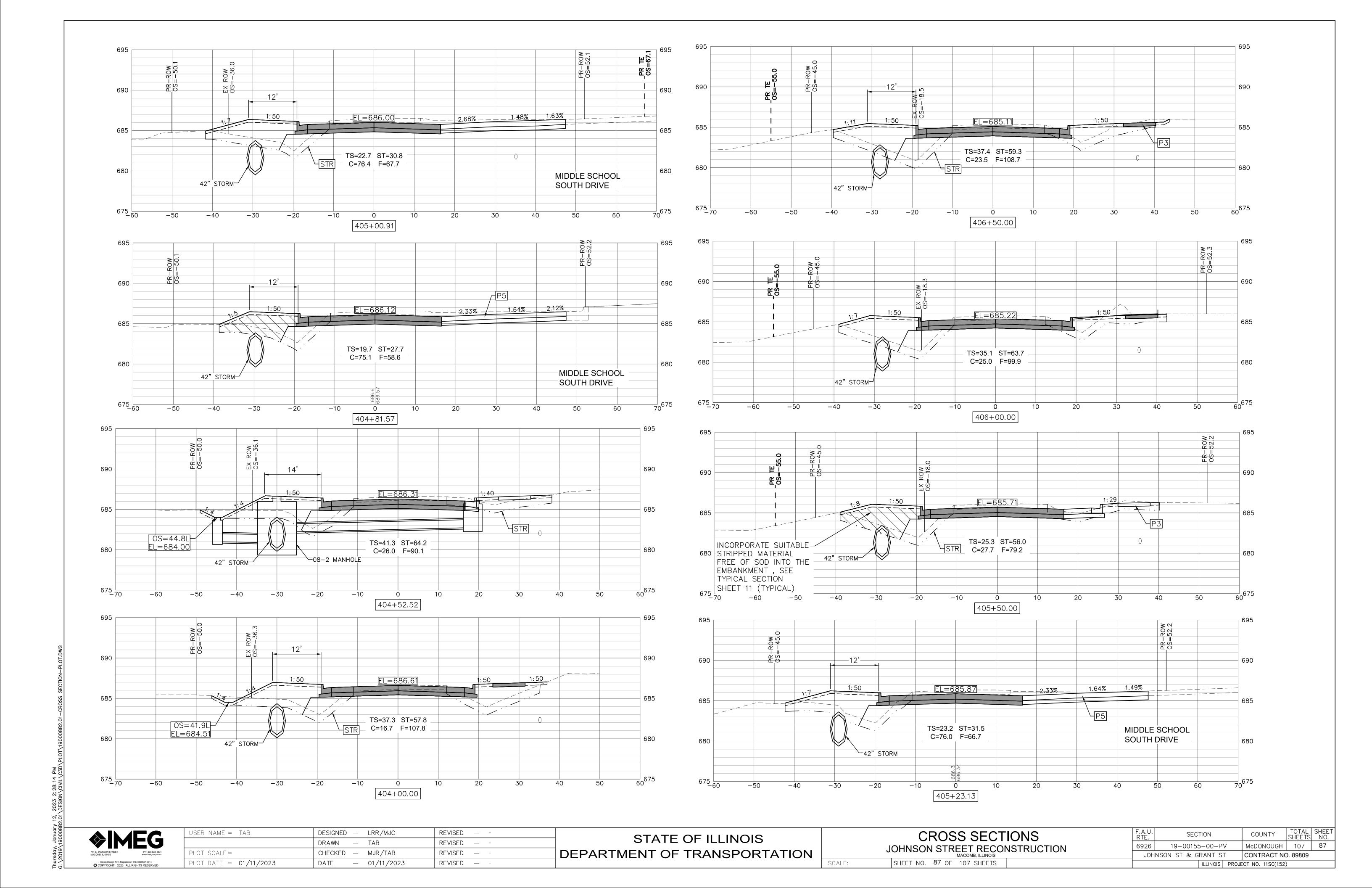
PLOT DATE = 01/11/2023- 01/11/2023 REVISED - -


DEPARTMENT OF TRANSPORTATION


SHEET NO. 85 OF 107 SHEETS

CONTRACT NO. 89809 ILLINOIS PROJECT NO. 11SC(152)









Thursday, January 12, 2023 2:28:34 PM G:\2019\19000882.01\DESIGN\CIVIL\C3D

714 E. JACKSON STREET PH: 309 833 4594 MACOMB, IL 61455 Pww.lmegcorp.com


Illinois Design Firm Registration #184.007637-0014

COPYRIGHT 2023 ALL RIGHTS RESERVED.

DEPARTMENT OF TRANSPORTATION

CROSS SECTIONS
JOHNSON STREET RECONSTRUCTION
MACOMB, ILLINOIS

SHEET NO. 89 OF 107 SHEETS




- MJR/TAB REVISED PLOT SCALE = CHECKED PLOT DATE = 01/11/2023REVISED - -— 01/11/2023

DEPARTMENT OF TRANSPORTATION

JOHNSON STREET RECONSTRUCTION SHEET NO. 90 OF 107 SHEETS

McDONOUGH 107 90 JOHNSON ST & GRANT ST CONTRACT NO. 89809 ILLINOIS PROJECT NO. 11SC(152)



714 E. JACKSON STREET PH: 309.833.4594 www.imegcorp.com

USER NAME = TABDESIGNED - LRR/MJCREVISED - -DRAWN - TABREVISED - -PLOT SCALE = CHECKED - MJR/TABREVISED - -PLOT DATE = 01/11/2023DATE - 01/11/2023REVISED - -

STATE OF ILLINOIS
DEPARTMENT OF TRANSPORTATION

CROSS SECTIONS

JOHNSON STREET RECONSTRUCTION


MACOMB, ILLINOIS

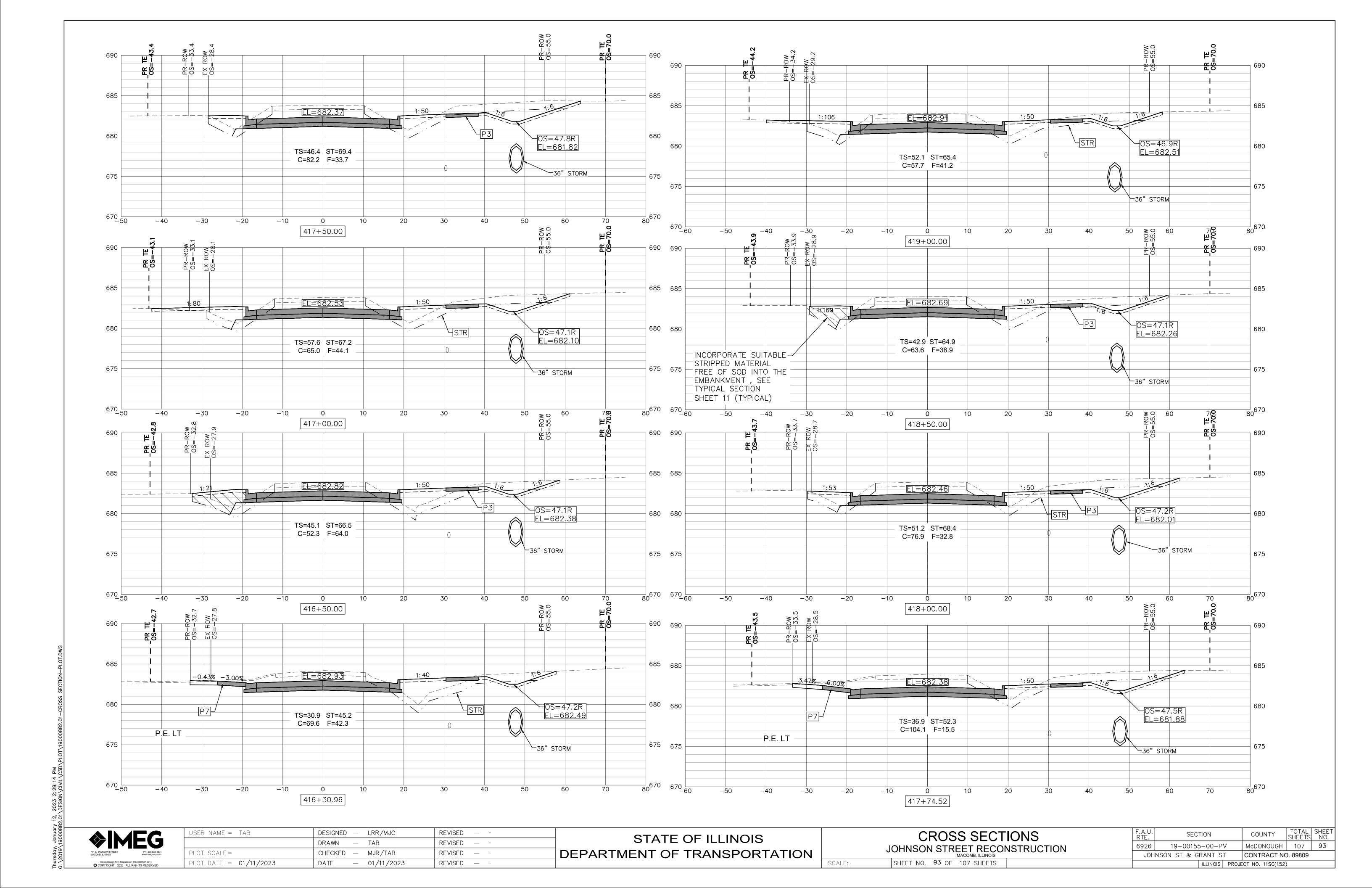
SHEET NO. 91 OF 107 SHEETS

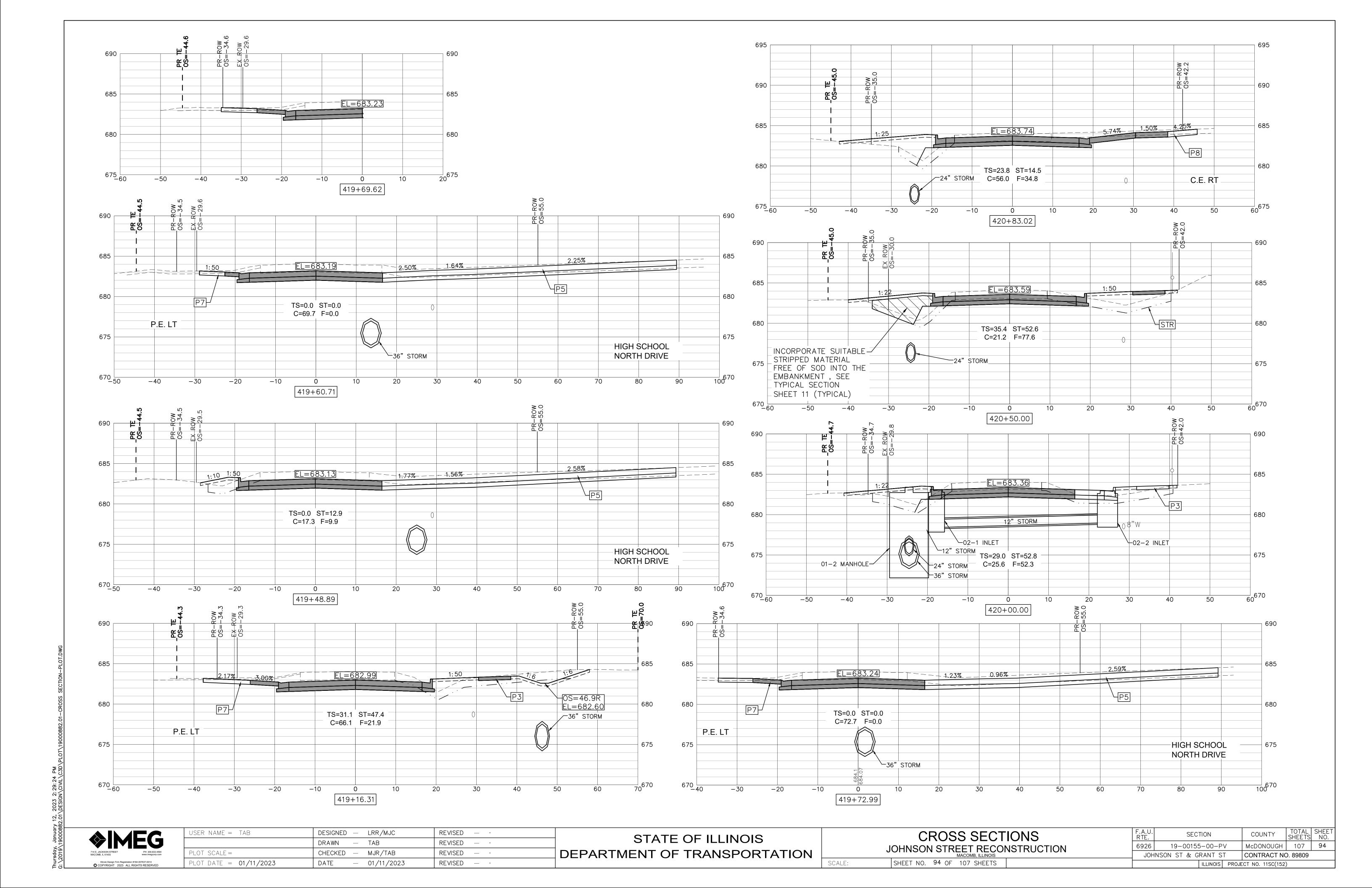
F.A.U. RTE. SECTION COUNTY TOTAL SHEET NO.
6926 19-00155-00-PV McDONOUGH 107 91


JOHNSON ST & GRANT ST CONTRACT NO. 89809

| ILLINOIS | PROJECT NO. 11SC(152)










MJR/TAB REVISED PLOT SCALE = CHECKED PLOT DATE = 01/11/2023— 01/11/2023 REVISED - -

DEPARTMENT OF TRANSPORTATION

JOHNSON STREET RECONSTRUCTION SHEET NO. 95 OF 107 SHEETS



714 E. JACKSON STREET
MACOMB, IL 61455

Illinois Design Firm Registration #184.007637-0014
COPYRIGHT 2023 ALL RIGHTS RESERVED

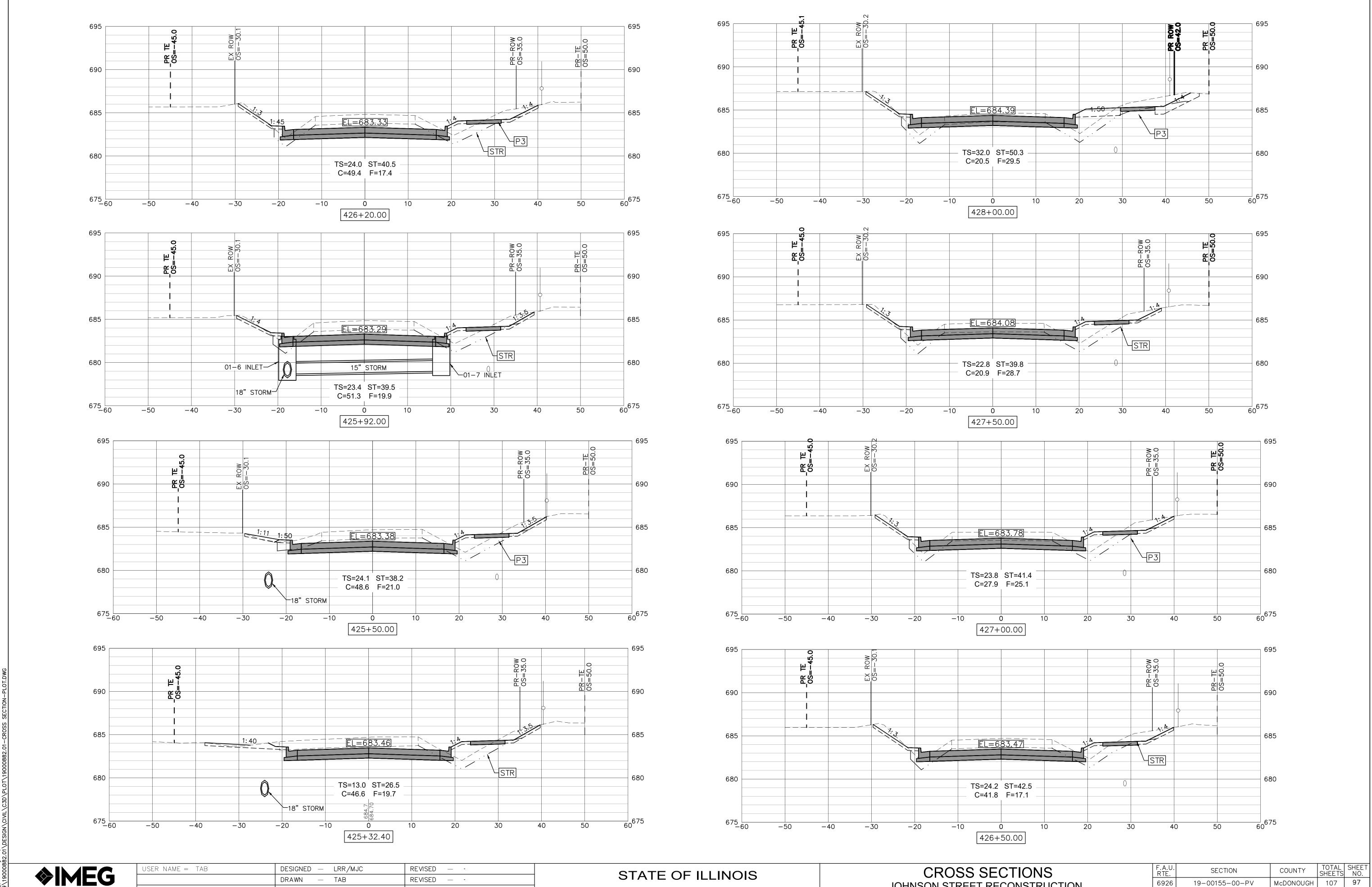
DEPARTMENT OF TRANSPORTATION

CROSS SECTIONS

JOHNSON STREET RECONSTRUCTION

MACOMB, ILLINOIS

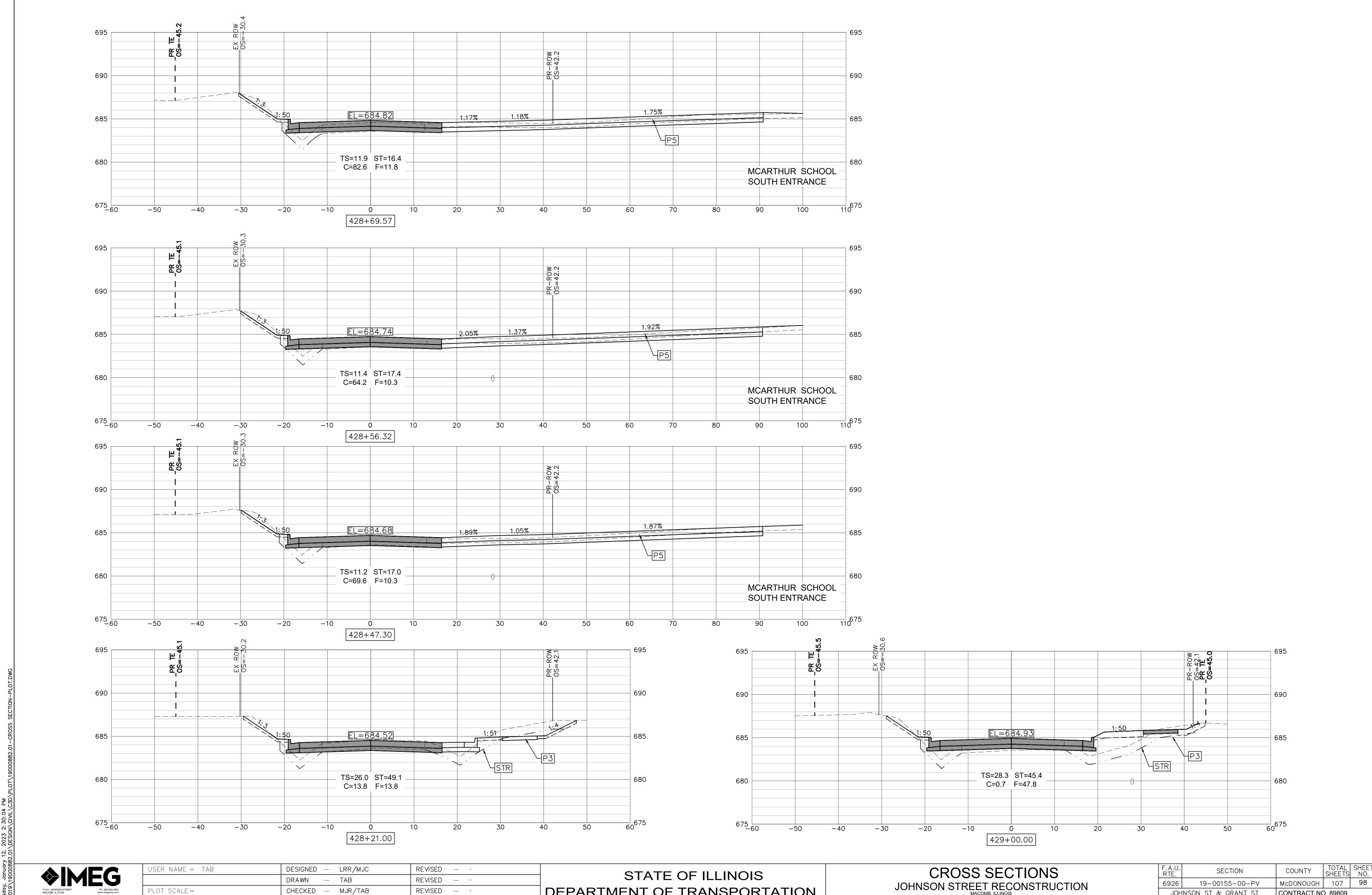
SHEET NO. 96 OF 107 SHEETS



MJR/TAB REVISED PLOT SCALE = CHECKED PLOT DATE = 01/11/2023— 01/11/2023 REVISED - -

DEPARTMENT OF TRANSPORTATION

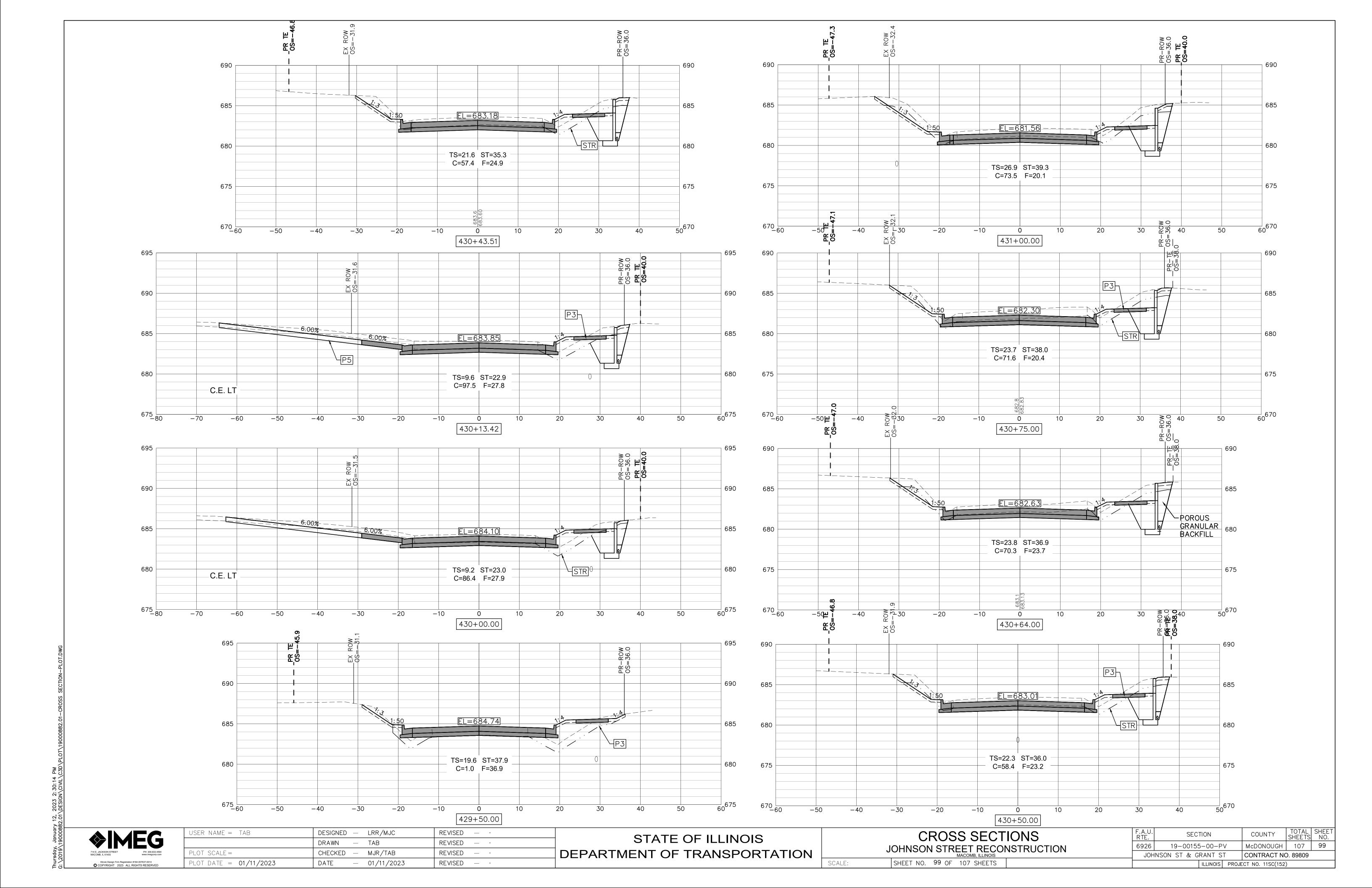
JOHNSON STREET RECONSTRUCTION SHEET NO. 97 OF 107 SHEETS

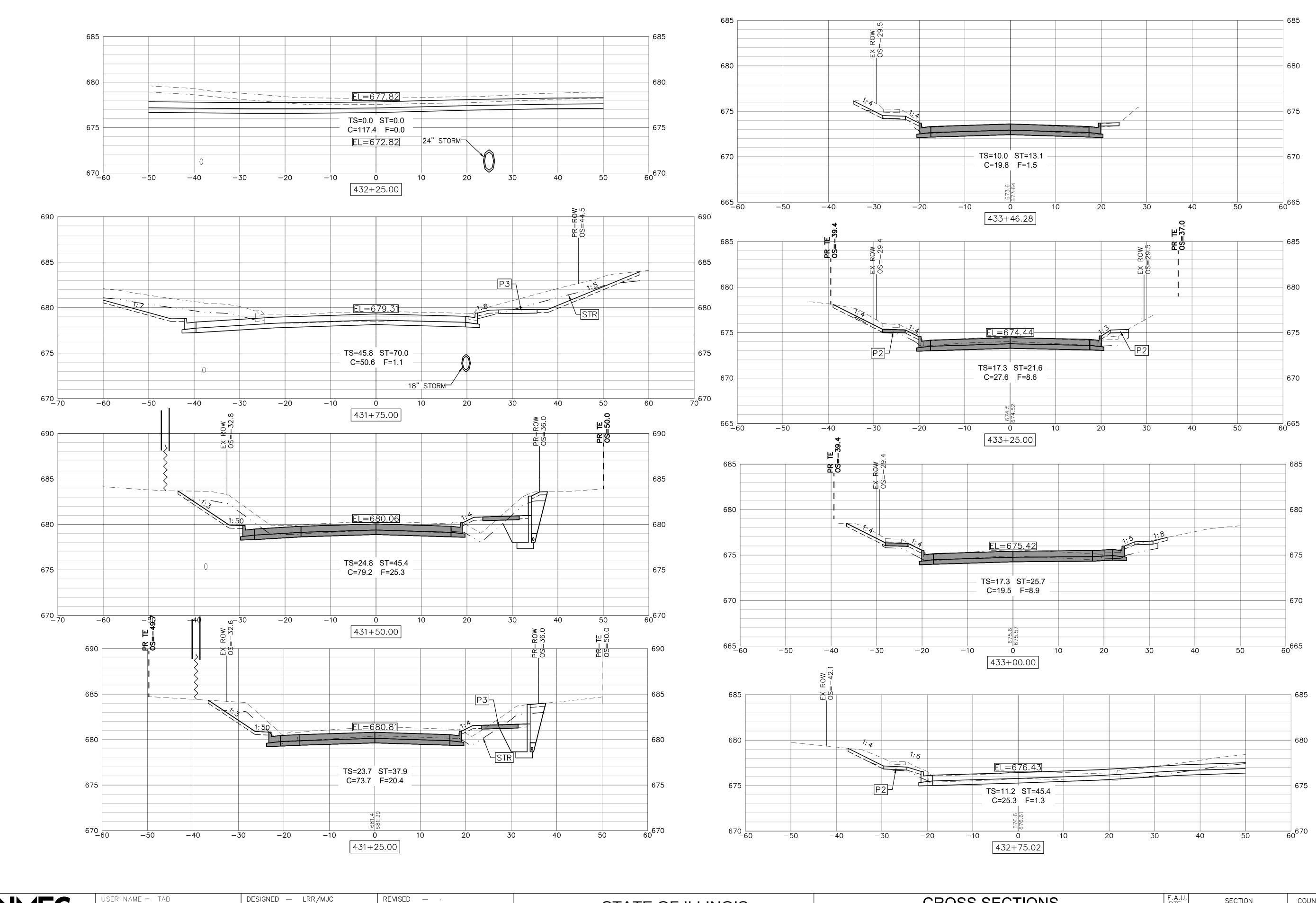


PLOT DATE = 01/11/2023— 01/11/2023 REVISED - -

DEPARTMENT OF TRANSPORTATION

SHEET NO. 98 OF 107 SHEETS





714 E. JACKSON STREET
PH: 309.833.4594
www.imegcorp.com

Illinois Design Firm Registration #184.007637-0014
COPYRIGHT 2023 ALL RIGHTS RESERVED

 USER NAME = TAB
 DESIGNED — LRR/MJC
 REVISED —

 DRAWN — TAB
 REVISED —

 PLOT SCALE =
 CHECKED — MJR/TAB
 REVISED —

 PLOT DATE = 01/11/2023
 DATE — 01/11/2023
 REVISED —

STATE OF ILLINOIS
DEPARTMENT OF TRANSPORTATION

CROSS SECTIONS

JOHNSON STREET RECONSTRUCTION

MACOMB, ILLINOIS

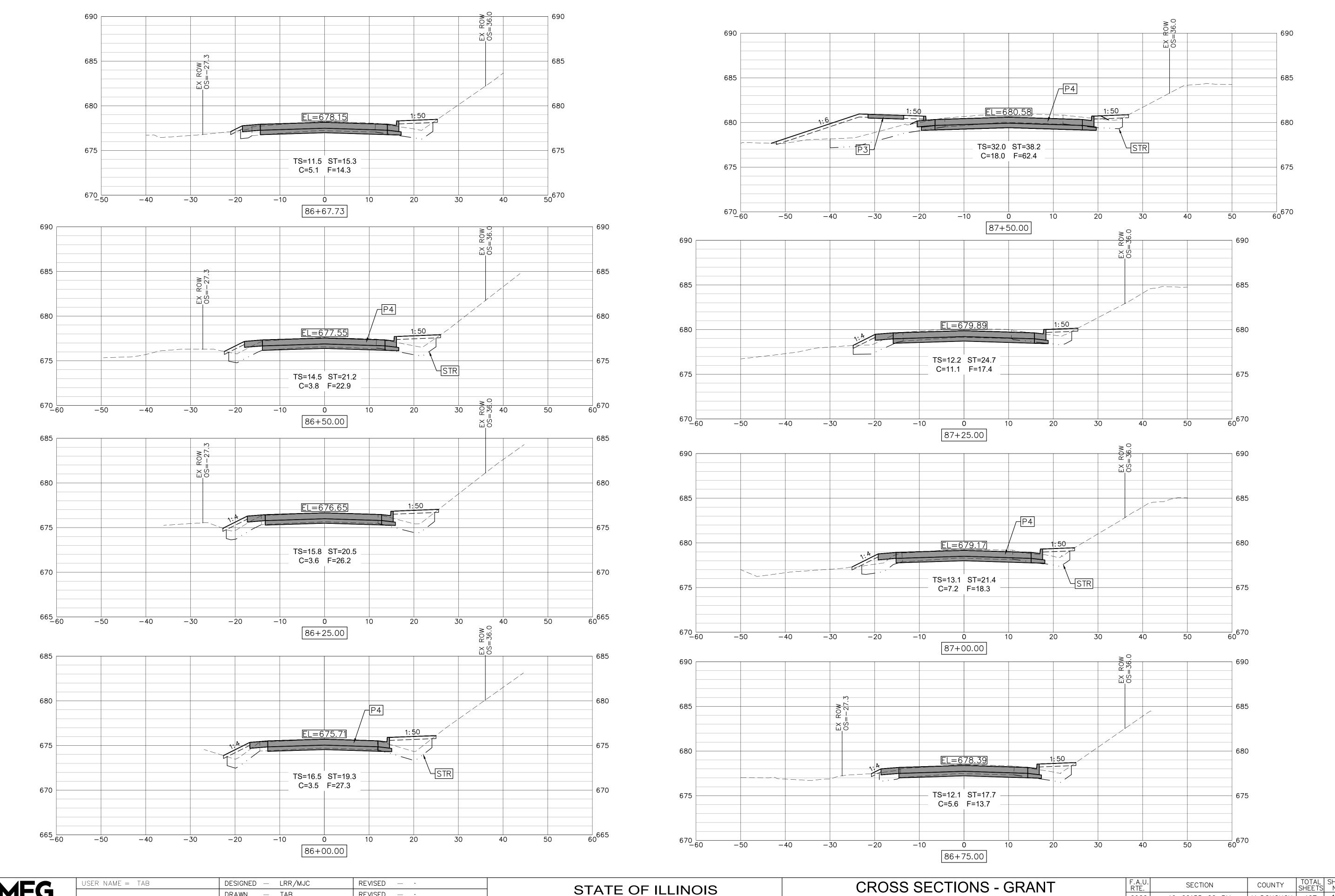
SHEET NO. 100 OF 107 SHEETS

F.A.U. RTE. SECTION COUNTY TOTAL SHEETS NO.

6926 19-00155-00-PV McDONOUGH 107 100

JOHNSON ST & GRANT ST CONTRACT NO. 89809

ILLINOIS PROJECT NO. 11SC(152)



714 E. JACKSON STREET
MACOMB, IL 61455
PH: 309.833.4594
www.imegcorp.com

 DESIGNED
 LRR/MJC
 REVISED

 DRAWN
 TAB
 REVISED

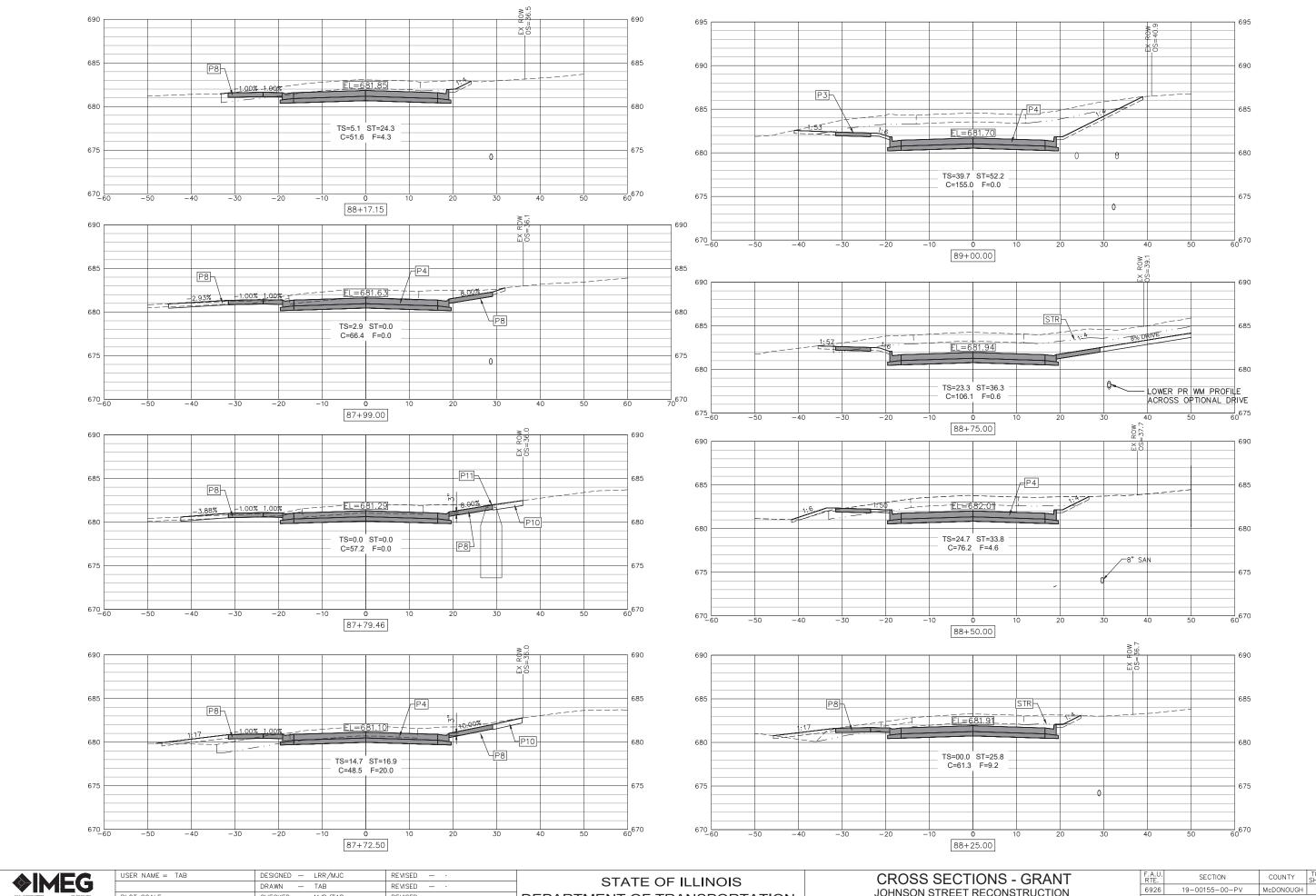
 PLOT SCALE =
 CHECKED
 MJR/TAB
 REVISED

 PLOT DATE =
 01/11/2023
 DATE
 01/11/2023
 REVISED

STATE OF ILLINOIS
DEPARTMENT OF TRANSPORTATION

CROSS SECTIONS - GRANT
JOHNSON STREET RECONSTRUCTION
MACOMB, ILLINOIS

SHEET NO. 101 OF 107 SHEETS




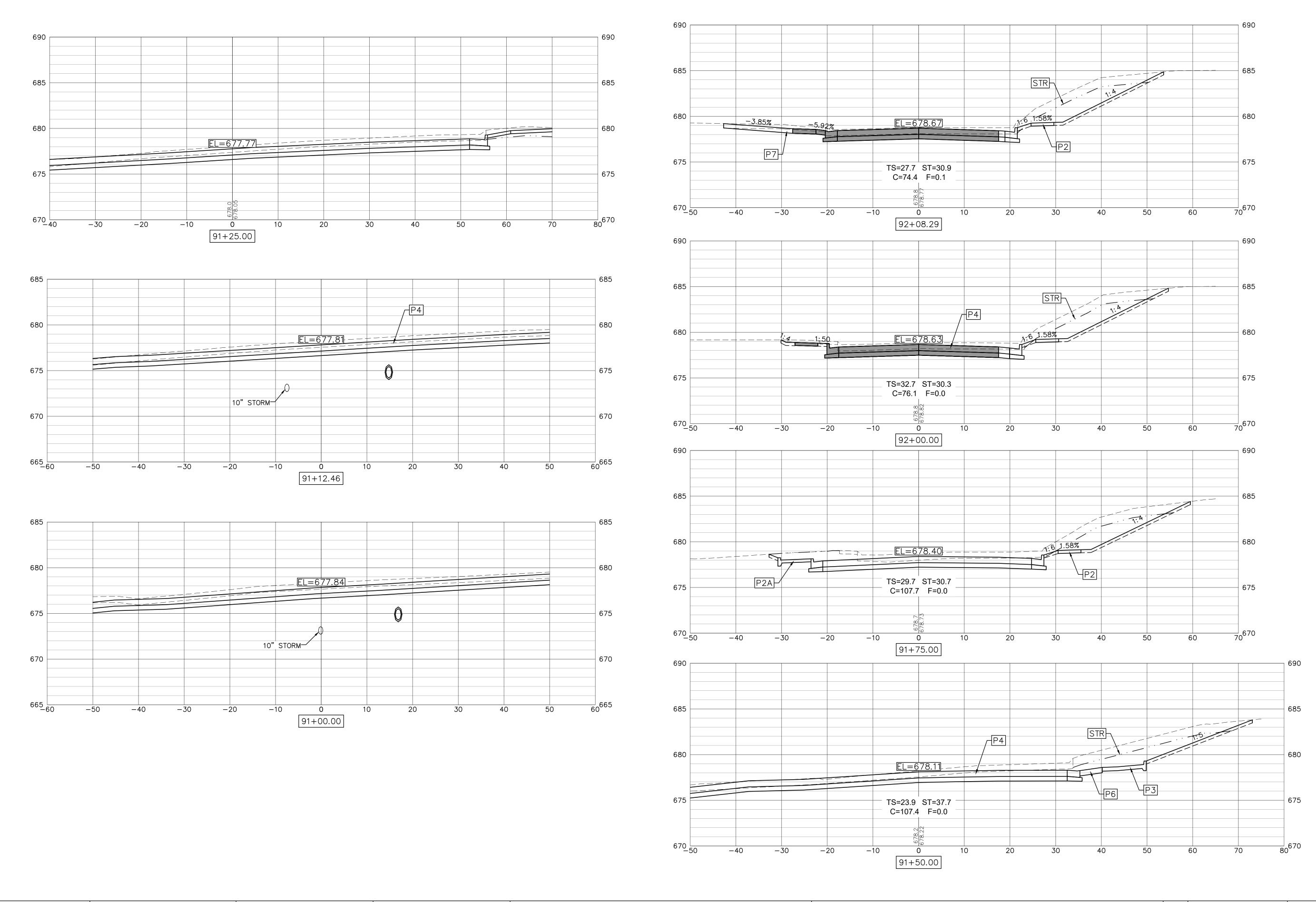
PLOT SCALE = CHECKED - MJR/TAB REVISED -PLOT DATE = 01/11/2023 - 01/11/2023 REVISED

DEPARTMENT OF TRANSPORTATION

JOHNSON STREET RECONSTRUCTION SHEET NO. 102 OF 107 SHEETS

JOHNSON ST & GRANT ST CONTRACT NO. 89809







 USER NAME = TAB
 DESIGNED — LRR/MJC
 REVISED —

 DRAWN — TAB
 REVISED —

 PLOT SCALE = CHECKED — MJR/TAB
 REVISED —

 PLOT DATE = 01/11/2023
 DATE — 01/11/2023
 REVISED —

STATE OF ILLINOIS
DEPARTMENT OF TRANSPORTATION

CROSS SECTIONS - GRANT
JOHNSON STREET RECONSTRUCTION
MACOMB, ILLINOIS

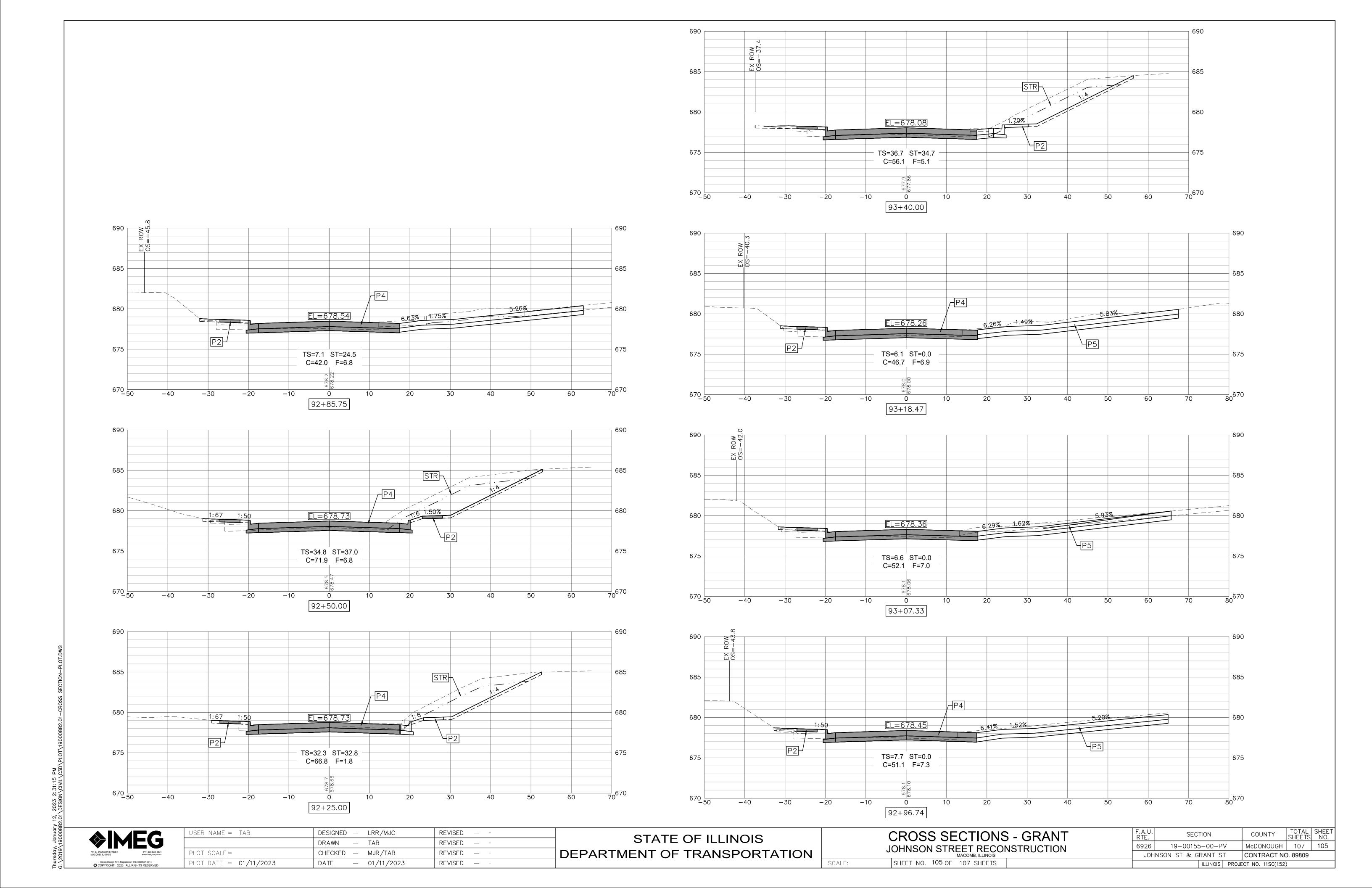
SHEET NO. 104 OF 107 SHEETS

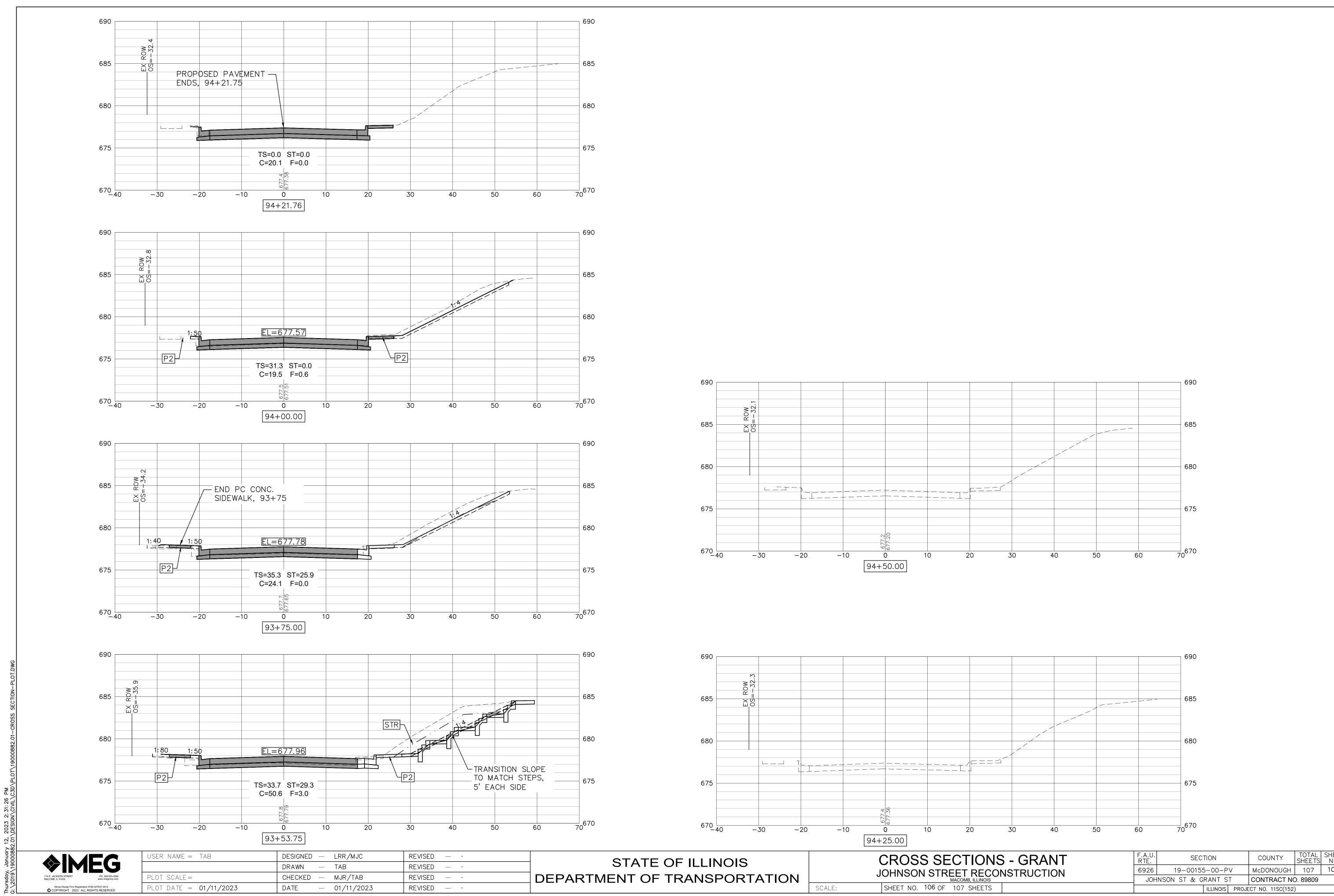
F.A.U. RTE. SECTION COUNTY SHEETS NO.

6926 19-00155-00-PV McDONOUGH 107 104

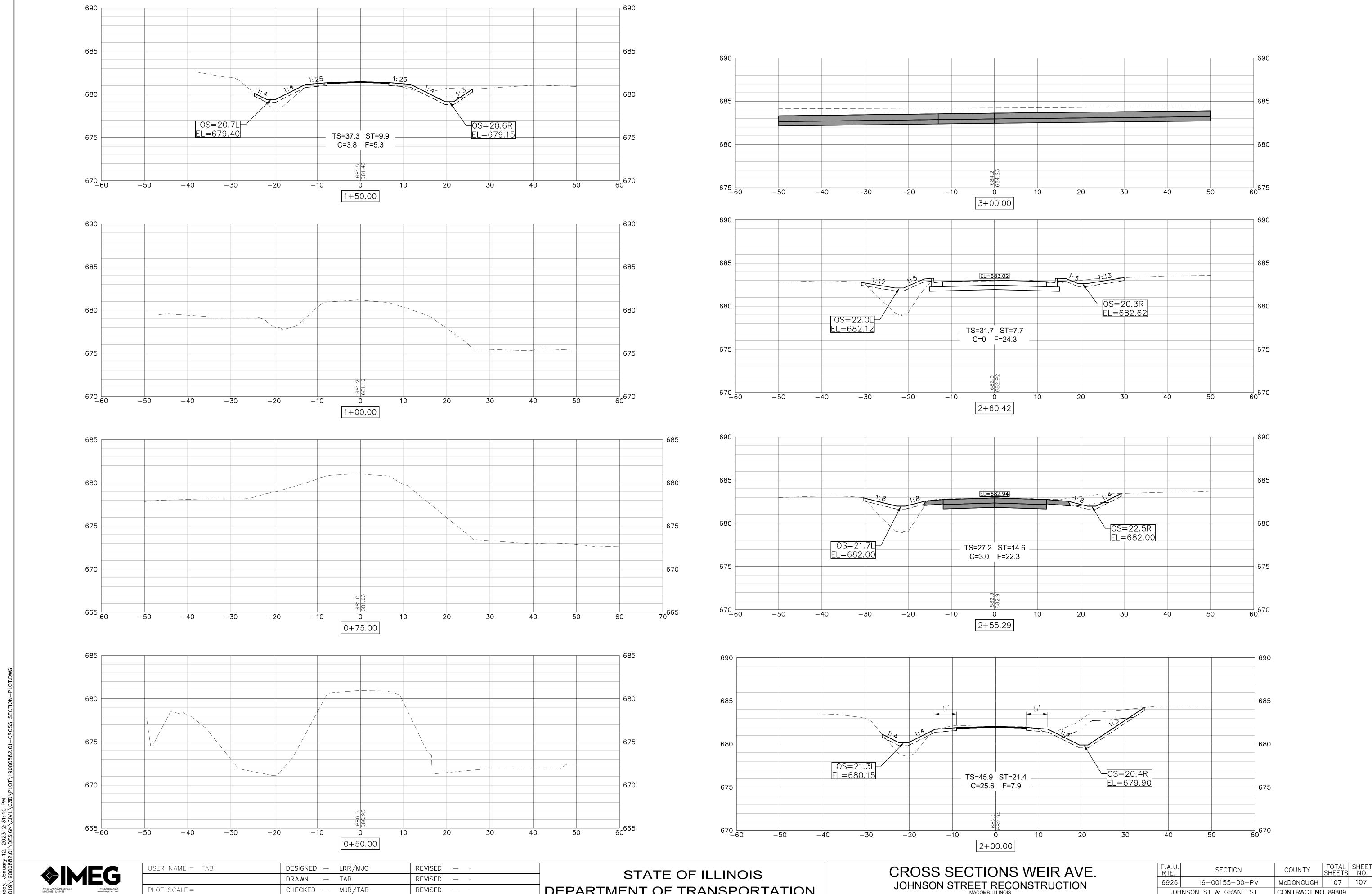
JOHNSON ST & GRANT ST CONTRACT NO. 89809

ILLINOIS PROJECT NO. 11SC(152)





McDONOUGH 107 106



REVISED - -PLOT DATE = 01/11/2023— 01/11/2023

DEPARTMENT OF TRANSPORTATION

SHEET NO. 107 OF 107 SHEETS