



p: 630-754-8700 f: 630-754-8705

Interra File No. 9294 12/9/2022

Mr. Alexander Lane, PE Infrastructure Engineering, Inc. 1 S. Wacker Dr. Suite 2650 Chicago, IL 60606

PAVEMENT COMPOSITION AND CONDITION REPORT

PTB 196-016, WO No. 34
IL Route 53 from Arsenal Road to Hoff Road
IL 53 (Baltimore Street) between IL 102 & Kankakee Street
City of Wilmington, Will County, Illinois

Dear Mr. Lane:

Interra, Inc. (INTERRA) is pleased to submit this summary report on pavement composition and condition for Infrastructure Engineering, Inc. (CLIENT) for Illinois Route 53, from Arsenal Road to Hoff Road, and Illinois Route 53/Baltimore Street, from Water Street to Kankakee Street in Will County, Illinois.

Scope of Work

The scope of work consisted of locating and coring a total of twenty (21) full depth pavement cores along Illinois Route 53, measuring the thickness of various layers, and providing photographic documentation.

Field Work

The fieldwork consisted of locating and obtaining seventeen (16) full depth pavement cores on Illinois Route 53 between Arsenal Rd. and Hoff Rd. and four pavement cores on Illinois Route 53/Baltimore St. between Water St. and Kankakee St. in Wilmington, Illinois. In addition, one pavement core was collected from an existing cracked concrete surface for observation and measurement.

Pavement core locations were selected based on general guidelines provided by the CLIENT. The



approximate location of the cores is presented on the attached Pavement Core Location Maps in Appendices A and B. All cores were taken between 3 and 8 feet from the edge of pavement or curb at the locations presented in Tables 1 and 2 – Pavement Core Thickness, in Appendices A and B of this report.

The core locations were marked in the field by INTERRA. Prior to coring, underground utilities were cleared by the coring sub-contractor Hard Rock Concrete Cutters (HARDROCK). During the coring operations, traffic control and protection, was provided by HARDROCK's subcontractor.

All cores were nominal 4 inches in diameter and extended to the full depth of pavement. After recovering the core, INTERRA's field inspector attempted to identify the type of subbase material below the pavement by visual inspection. In general, the subbase consisted of crushed aggregate with fines. Due to the granular nature of the subbase material, sampling or thickness determination could not be performed. Preliminary documentation and photographs were collected in the field by INTERRA before securing and transporting the cores to the laboratory for further examination and documentation. After completion of coring at each location, backfill and patching was performed by HARDROCK using non-shrink grout.

Report

The thicknesses of various layers of the cores were measured in INTERRA's laboratory and the information is presented in Tables 1 and 2 – Pavement Core Thickness, in Appendices A and B. Profile drawings were developed to visually display pavement core thickness, composition, and approximate distance north of Arsenal Rd. for the Illinois Route 53 section and is presented in Appendix A. Similarly, a pavement core profile drawing was provided for the Baltimore St. section and is provided in Appendix B. Photographs of the pavement cores are included in Appendices A and B of this report.

Findings and Observations

Southbound (SB) IL 53 (Cores C-01 through C-06)



- In general, no deterioration was noted within the core itself for the whitetopping concrete at majority of the core locations. The cores were intact.
- C-01 and C-03 cores were performed on existing asphalt patches and both cores indicated full depth hot-mix-asphalt underlain by gravel possibly CA-06 or similar.
- Debonding occurred between concrete surface and underlying asphalt at C-02 and C-06.
- C-04 indicated a lift of weathered asphalt about 4 inches in thickness. This was followed
 by approximately 1.79" of fractured/cracked asphalt (as seen on the core log). This is the
 only location that indicated deteriorated hot-mix-asphalt.
- The underlaying asphalt layers were comprised of surface and binder. The surface layer
 was mainly intact and did not indicate high voids. However, the binder layer indicated
 high air voids possibly due insufficient compaction during placement.
- Interlayer debonding occurred in all locations except for the patched locations at C-01 and C-03.
- The top surface concrete lift ranged from 3.00 to 4.15". Intermediate and bottom asphalt lifts ranged from 6.83 to 14.93". Total unit thicknesses ranged from 10.98 to 17.93" thick except for the patched locations.
- Poor drainage was noticed on the outside lane and shoulder areas.

Northbound (NB) IL 53 (C-07 through C-16A)

- In general, no deterioration was noted within the core itself for the whitetopping concrete at majority of the core locations. The cores were intact.
- Pavement core C-16A was intentionally placed on a cracked concrete surface and the core
 indicated cracking through the entire depth of the concrete lift see the pavement core log
 in Attachment A.
- In general, the NB lanes demonstrated increased pavement distress and cracking on from south to north. Also, Lane 2 (outside lane) indicated high severity cracking compared to Lane 1 (inside). Midpanel and edge cracking was also noticed in Lane 2.
- C-07 and C-12 were performed on existing asphalt patches and both cores indicated full depth hot-mix-asphalt underlain by gravel possibly CA-06 or similar.

Interra Project No. 9294 Page 3

- The underlaying asphalt layers were comprised of surface and binder. The surface layer
 was mainly intact and did not indicate high voids. However, the binder layer indicated
 high air voids possibly due to insufficient compaction during placement.
- Debonding was seen between the concrete surface and underlying asphalt at C-09, C-10,
 C-11, C-14, C-15, C-16, and C-16A.
- Interlayer debonding occurred in all locations except for C-14 and C-15.
- Intermediate and bottom lifts at C-08 through C-15 were relatively thin, ranging from 1.50 to 5.30". The thinnest intermediate/bottom lifts were encountered at C-11 (2.15"), C-14 (1.5"), and C-15 (2.84").
- The top surface concrete lift ranged from 2.87 to 4.42 inches. Intermediate and bottom lifts ranged from 1.50 to 15.51 inches. Total unit thicknesses ranged from 5.39 to 18.38 inches.
- Poor drainage was noticed on the outside lane and shoulder areas.
- It is possible that the pavement is showing failure and high severity cracking due to poor drainage and excessive traffic loadings.

Baltimore Street (C-17 through C-20)

- C-18 was collected from full depth asphalt patch underlain by gravel base.
- Debonding occurred between asphalt surface and underlying concrete at C-17, C-19, and C-20.
- Interlayer debonding was noticed at C-18.
- Rebar was encountered in C-17 at 6.84".
- Visible void spaces were encountered in the asphalt binder at C-18 and concrete at C-20.
- Asphalt surface ranged from 1.9 to 2.5" thick. Intermediate and bottom lifts ranged from
 6.84 to 10.89" thick. Total unit thicknesses ranged from 8.74 to 13.20" thick.

Compressive Strength of Existing Concrete

Cores C-06, C-11, C-15 were cleaned and capped for compressive strength. After the breaks were completed the final strengths were adjusted based upon the L/D Ratio as per the ASTM C-39.

4

Concrete compressive strength test results photos are presented in Appendix A. See Table below for details.

Cylinder	Length	Diameter					Corrected
(#)	(in)	(in)	L/D	Area (in²)	Load (lbf)	Break (psi)	(psi)
Core C-06	4.22	3.75	1.13	11.04	123873	11221	10270
Core C-11	4.54	3.75	1.21	11.04	104191	9438	8730
Core C-15	4.19	3.75	1.12	11.04	114043	10331	9440

Test Method (as applicable): ASTM C42, C39, C174, C617

Average:

10330

9480

Recommendation

The short-term recommendation is to repair highly distressed or deteriorated and high severity cracked areas with partial-depth concrete patches using high strength concrete. The minimum recommended depth for the patching is 6.0 inches but could be extended to 10 inches depending upon the severity of cracking and distress. It is recommended that the repair areas be slightly extended into the adjacent (less distressed) areas to ensure proper transverse bonding and load transfer with the adjacent panels. It is recommended to perform the patching as per SSRBC Art. 442 and could be Type Class C patches. The concrete mix composition should meet the design requirements as per Art. 1020 and the strength requirements in accordance with Art. 1020.04 for PP mixes.

We appreciate the opportunity to be of service to you. Please feel free to contact us if you have any questions.

Very truly yours,

Interra, Inc.

Ashok Guntaka

Project Manager Princ

Principal Engineer

Anshuman Balekai, P.E.

Sudhakar "Rao" Doppalapudi, PE

Principal Engineer



Appendix A

<u>IL 53 Between Arsenal Road & Hoff Road</u>

Pavement Core Location Maps

Table 1 – Pavement Core Thickness Summary

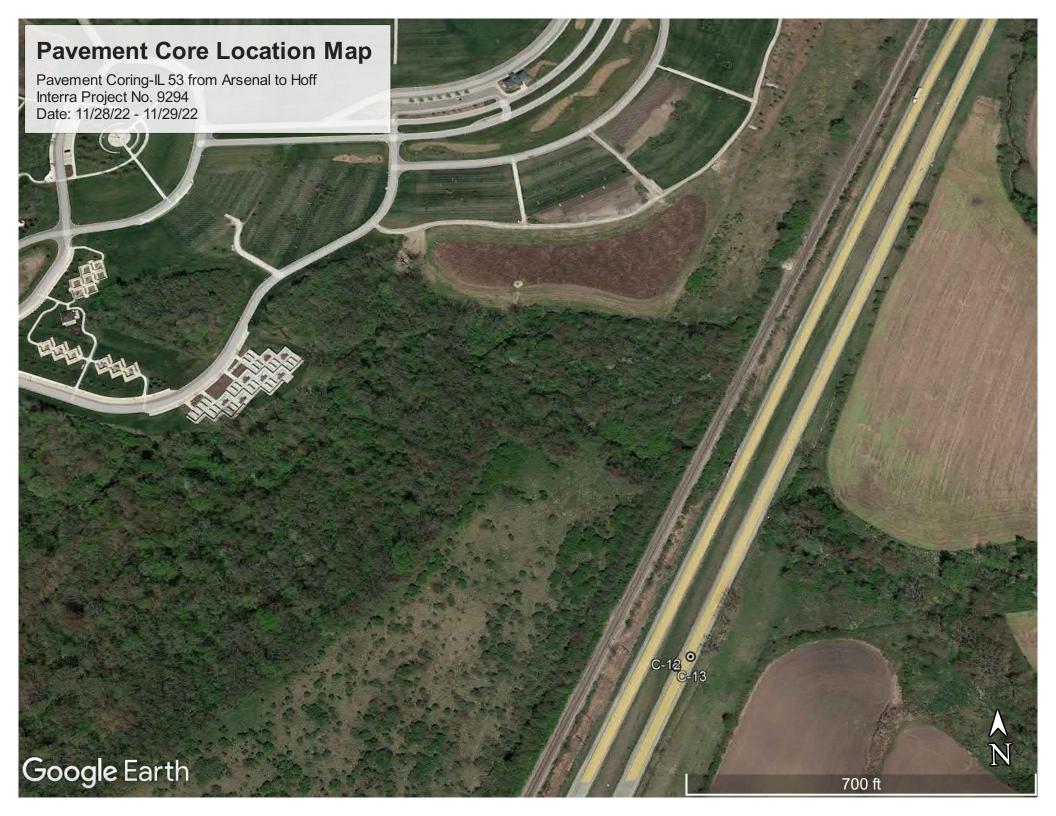
Pavement Core Profiles

Pavement Core Photo Logs

Concrete Compressive Strength Test Photos




















Table 1 - PAVEMENT CORE THICKNESS WORKSHEET

File No : 9294	Pavement Coring - IL 53 from Arsenal to Hoff - Wilmington - PTB 196-016
County: Will	Technician : Bipin Kumar Patel/Paul Sponaugle
Section: IL Route 53 from Aresenal Rd. to Hoff Rd.	Cores Taken on : 11/28/2022 & 11/29/22

		1	Coord	linates	Top Lift	Top Lift	Intermediate/Bottom Lifts	Intermediate/Bottom	Total Thickness
Core No.	Location	Offset ¹	Northing	Easting	Thickness (inches)	Pavement Type	Thickness (inches)	Lifts Pavement Types ²	(inches)
C-01	SB IL 53, Lane 2	1.4' LT	41.391890	-88.117390	5.03	Asphalt Surface	0.00	N/A	5.03
C-02	SB IL 53, Lane 1	5.3' RT	41.391960	-88.117280	3.00	Concrete	14.93	Asphalt Surface, Asphalt Binder, Concrete	17.93
C-03	SB IL 53, Lane 2	6.3' LT	41.376440	-88.129280	6.20	Asphalt Surface	0.00	N/A	6.20
C-04	SB IL 53, Lane 1	5.0' RT	41.361660	-88.134150	4.15	Concrete	6.83	Asphalt Surface, Weathered Asphalt, Asphalt Surface, Asphalt Binder	10.98
C-05	SB IL 53, Lane 2	4.8' LT	41.341930	-88.133390	4.05	Concrete	7.40	Asphalt Surface, Asphalt Binder	11.45
C-06	SB IL 53, Lane 1	2.0' RT	41.340290	-88.133270	4.15	Concrete	8.25	Asphalt Binder	12.40
C-07	NB IL 53, Lane 2	8.1' LT	41.337660	-88.133020	3.00	Asphalt Surface	14.52	Asphalt Binder	17.52
C-08	NB IL 53, Lane 1	5.8' RT	41.345990	-88.133320	4.25	Concrete	5.30	Asphalt Surface, Asphalt Binder, Asphalt Surface	9.55
C-09	NB IL 53, Lane 2	2.7' LT	41.351730	-88.133450	3.15	Concrete	5.24	Asphalt Surface, Asphalt Binder, Asphalt Surface	8.39
C-10	NB IL 53, Lane 2	4.7' LT	41.360770	-88.133770	3.63	Concrete	4.22	Asphalt Binder, Asphalt Surface	7.85
C-11	NB IL 53, Lane 2	2.8' LT	41.375330	-88.129690	4.42	Concrete	2.15	Asphalt Surface, Asphalt Binder	6.57
C-12	NB IL 53, Lane 2	5.2' LT	41.383640	-88.123380	4.29	Asphalt Surface	4.45	Asphalt Binder, Asphalt Surface	8.74
C-13	NB IL 53, Lane 1	3.1' RT	41.383586	-88.123497	4.42	Concrete	4.18	Asphalt Binder, Asphalt Surface	8.60

www.interraservices.com



Table 1 - PAVEMENT CORE THICKNESS WORKSHEET


File No : 9294	Pavement Coring - IL 53 from Arsenal to Hoff - Wilmington - PTB 196-016
County: Will	Technician : Bipin Kumar Patel/Paul Sponaugle
Section: IL Route 53 from Aresenal Rd. to Hoff Rd.	Cores Taken on : 11/28/2022 & 11/29/22

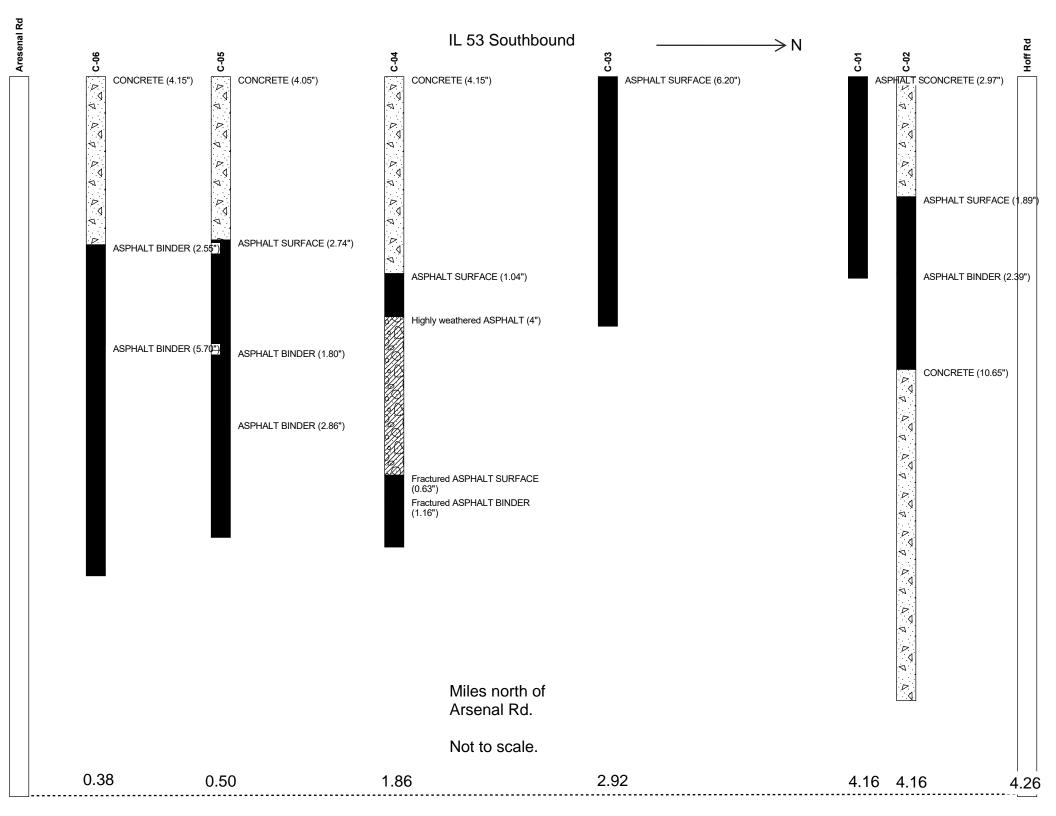
Core No.		Offset ¹	Coordinates		Top Lift	Top Lift	Intermediate/Bottom Lifts	Intermediate/Bottom	Total Thickness
	Location		Northing	Easting	Thickness (inches)	Pavement Type	Thickness (inches)	Lifts Pavement Types ²	(inches)
C-14	NB IL 53, Lane 2	5.8' LT	41.389800	-88.118670	3.89	Concrete	1.50	Asphalt Surface, Asphalt Binder	5.39
C-15	NB IL 53, Lane 1	5.1' RT	41.390070	-88.118560	4.03	Concrete	2.84	Asphalt Binder	6.87
C-16	NB IL 53, Lane 2	13.3' LT	41.392650	-88.116570	2.87	Concrete	15.51	Asphalt Surface, Asphalt Binder	18.38
C-16A	NB IL 53, Lane 2	13.3' LT	41.392645	-88.116570	3.19	Concrete	15.24	Asphalt Surface, Asphalt Binder	18.43

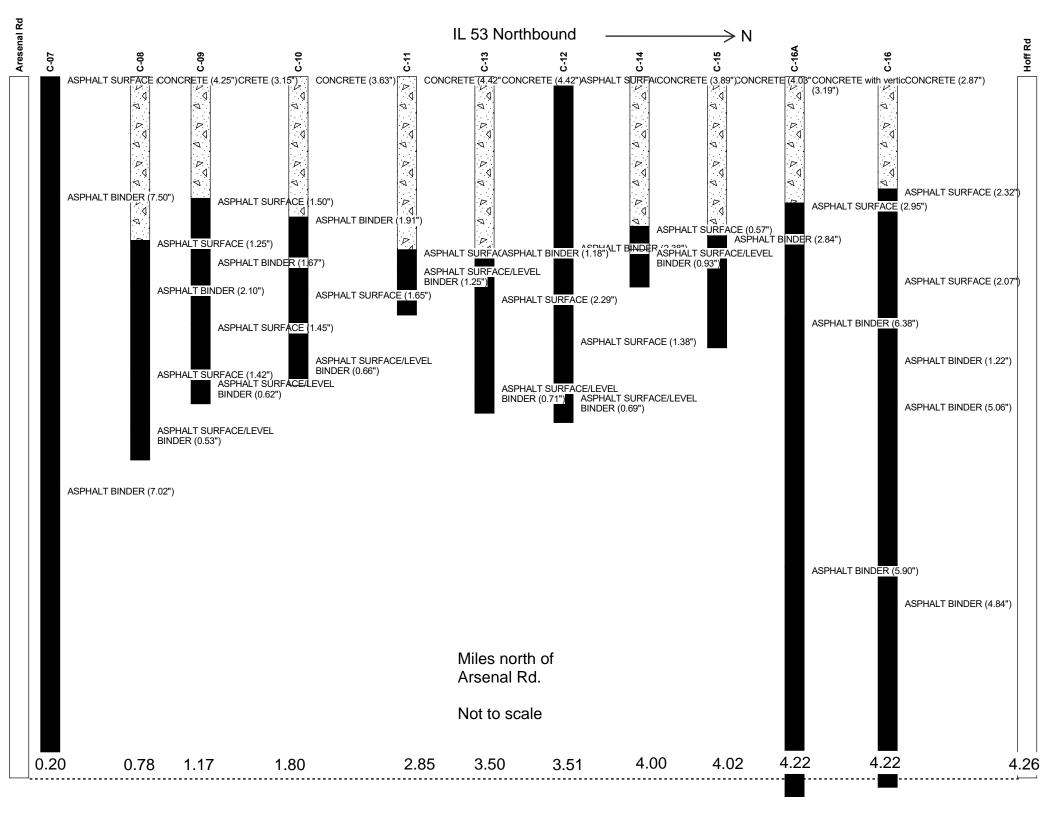
¹ Offset measured from the outside/inside edge of pavement.


www.interraservices.com

² Refer to attached core logs for details.











PAVEMENT CORE LOG

File No.:	9294	Project Name: Pavement Coring -IL 53 from Arsenal Road to Hoff Road, Wilmington, Illinois									
Client:	Infrastructu	Infrastructure Engineering, Inc.									
Core No.	C-01	Date Cored:	11/28/22	Cored By:	Hard Rock Concrete Cutters	Measured By:	ВКР				
Core Location:	SB IL 53, L	SB IL 53, Lane 2, N41.391890, E-88.117390 (See attached location map)									
Core Diameter (in):	3.74	74 Core Height (in): 5.03 Notes:									





Asphalt Surface - 5.03"

C-01 cored in an asphalt patch. Once the core barrel passed through asphalt, it no longer advanced at usual production rate due to CA-6 or similar below asphalt.



PAVEMENT CORE LOG

File No.:	9294	Project Name: Pavement Coring -IL 53 from Arsenal Road to Hoff Road, Wilmington, Illinois									
Client:	Infrastructu	Infrastructure Engineering, Inc.									
Core No.	C-02	Date Cored:	11/29/22	Cored By:	Hard Rock Concrete Cutters	Measured By:	Sponaugle				
Core Location:	SB IL 53, L	SB IL 53, Lane 1, N41.391960, E-88.117280 (See attached location map)									
Core Diameter (in):	3.74										



Separation/Debonding

Separation/Debonding



Concrete - 2.97"

Asphalt Surface - 1.89"


Asphalt Binder - 2.39"

Concrete - 10.65"



PAVEMENT CORE LOG

File No.:	9294	9294 Project Name: Pavement Coring -IL 53 from Arsenal Road to Hoff Road, Wilmington, Illinois									
Client:	Infrastructu	Infrastructure Engineering, Inc.									
Core No.	C-03	Date Cored:	11/28/22	Cored By:	Hard Rock Concrete Cutters	Measured By:	ВКР				
Core Location:	SB IL 53, L	SB IL 53, Lane 2, N41.376440, E-88.129280 (See attached location map)									
Core Diameter (in):	3.74	74 Core Height (in): 6.20 Notes:									





Asphalt Surface - 6.20"



PAVEMENT CORE LOG

File No.:	9294	9294 Project Name: Pavement Coring -IL 53 from Arsenal Road to Hoff Road, Wilmington, Illinois									
Client:	ent: Infrastructure Engineering, Inc.										
Core No.	C-04	Date Cored:	11/29/22	Cored By:	Hard Rock Concrete Cutters	Measured By:	Sponaugle				
Core Location:	SB IL 53, L	SB IL 53, Lane 1, N41.361660, E-88.134150 (See attached location map)									
Core Diameter (in):	3.74										





Concrete - 4.15"

Asphalt Surface - 1.04"

Weathered/Fractured Asphalt - ~4" Thickness based on operator observation.

Fractured Asphalt Surface - 0.63"

Fractured Asphalt Binder - 1.16"



PAVEMENT CORE LOG

File No.:	9294	9294 Project Name: Pavement Coring -IL 53 from Arsenal Road to Hoff Road, Wilmington, Illinois									
Client:	Infrastructu	Infrastructure Engineering, Inc.									
Core No.	C-05	Date Cored:	11/29/22	Cored By:	Hard Rock Concrete Cutters	Measured By:	Sponaugle				
Core Location:	ocation: SB IL 53, Lane 2, N41.341930, E-88.133390 (See attached location map)										
Core Diameter (in):	3.74	74 Core Height (in): 11.45 Notes:									



Separation/Debonding

Separation/Debonding



Concrete - 4.05"

Asphalt Surface - 2.74"

Asphalt Binder - 1.80"

Asphalt Binder - 2.86"



PAVEMENT CORE LOG

File No.:	9294	9294 Project Name: Pavement Coring -IL 53 from Arsenal Road to Hoff Road, Wilmington, Illinois									
Client:	Infrastructu	Infrastructure Engineering, Inc.									
Core No.	C-06	Date Cored:	11/28/22 Cored By: Hard Rock Concrete Cutters Measured By: BKP								
Core Location:	Core Location: SB IL 53, Lane 1, N41.340290, E-88.133270 (See attached location map)										
Core Diameter (in):	3.74	74 Core Height (in): 12.40 Notes:									



Separation/Debonding

Separation/Debonding



Concrete - 4.15"

Asphalt Binder - 2.55"

Asphalt Binder - 5.70"



PAVEMENT CORE LOG

File No.:	9294	Project Name: Pavement Coring -IL 53 from Arsenal Road to Hoff Road, Wilmington, Illinois									
Client:	Infrastructu	Infrastructure Engineering, Inc.									
Core No.	C-07	Date Cored:	11/28/22	Cored By:	Hard Rock Concrete Cutters	Measured By:	ВКР				
Core Location:	NB IL 53, L	NB IL 53, Lane 2, N41.337660, E-88.133020 (See attached location map)									
Core Diameter (in):	3.74										



Separation/Debonding

Separation/Debonding



Asphalt Surface - 3.00"

Asphalt Binder - 7.50"

Asphalt Binder - 7.02"



PAVEMENT CORE LOG

File No.:	9294	Project Name:	Pavement Coring -IL 53 from Arsenal Road to Hoff Road, Wilmington, Illinois								
Client:	Infrastructu	Infrastructure Engineering, Inc.									
Core No.	C-08	Date Cored:	11/28/22	Cored By:	Hard Rock Concrete Cutters	Measured By:	ВКР				
Core Location:	NB IL 53, L	ane 1, N41.345990, E-88.133	320 (See attached location m	ар)							
Core Diameter (in):	3.74	3.74 Core Height (in): 9.55 Notes:									







Concrete - 4.25"

Asphalt Surface - 1.25"

Asphalt Binder - 2.10"

Asphalt Surface - 1.42"

Asphalt Surface/Level Binder - 0.53"

Separation/Debonding



PAVEMENT CORE LOG

File No.:	9294	Project Name:	Project Name: Pavement Coring -IL 53 from Arsenal Road to Hoff Road, Wilmington, Illinois								
Client:	Infrastructu	Infrastructure Engineering, Inc.									
Core No.	C-09	Date Cored:	11/28/22	Cored By:	Hard Rock Concrete Cutters	Measured By:	ВКР				
Core Location:	NB IL 53, L	NB IL 53, Lane 2, N41.351730, E-88.133450 (See attached location map)									
Core Diameter (in):	3.74	3.74 Core Height (in): 8.39 Notes:									



Separation/Debonding

Separation/Debonding

Separation/Debonding



Concrete - 3.15"

Asphalt Surface - 1.50"

Asphalt Binder - 1.67"

Asphalt Surface - 1.45"

Asphalt Surface/Level Binder - 0.62"



PAVEMENT CORE LOG

File No.:	9294	Project Name:	Project Name: Pavement Coring -IL 53 from Arsenal Road to Hoff Road, Wilmington, Illinois								
Client:	Infrastructu	Infrastructure Engineering, Inc.									
Core No.	C-10	Date Cored:	11/28/22	Cored By:	Hard Rock Concrete Cutters	Measured By:	ВКР				
Core Location:	NB IL 53, L	ane 2, N41.360770, E-88.133	770 (See attached location m	ap)							
Core Diameter (in):	3.74	3.74 Core Height (in): 7.85 Notes:									







Concrete - 3.63"

Asphalt Binder - 1.91"

Asphalt Surface - 1.65"

Asphalt Surface/Level Binder - 0.66"



PAVEMENT CORE LOG

File No.:	9294	Project Name:	Pavement Coring -IL 53 fr	Pavement Coring -IL 53 from Arsenal Road to Hoff Road, Wilmington, Illinois							
Client:	Infrastructu	Infrastructure Engineering, Inc.									
Core No.	C-11	Date Cored:	11/28/22	Cored By:	Hard Rock Concrete Cutters	Measured By:	ВКР				
Core Location:	Core Location: NB IL 53, Lane 2, N41.375330, E-88.129690 (See attached location map)										
Core Diameter (in):	3 /4	Core Height (in):	6.57	Notes:							





Concrete - 4.42"

Asphalt Surface - 0.90"

Asphalt Surface/Level Binder - 1.25"



PAVEMENT CORE LOG

File No.:	9294	Project Name:	Project Name: Pavement Coring -IL 53 from Arsenal Road to Hoff Road, Wilmington, Illinois								
Client:	Infrastructu	Infrastructure Engineering, Inc.									
Core No.	C-12	Date Cored:	11/28/22	Cored By:	Hard Rock Concrete Cutters	Measured By:	ВКР				
Core Location:	NB IL 53, L	NB IL 53, Lane 2, N41.383640, E-88.123380 (See attached location map)									
Core Diameter (in):	3.74	3.74 Core Height (in): 8.74 Notes:									







Asphalt Surface - 4.29"

Asphalt Binder - 2.38"

Asphalt Surface - 1.38"

Asphalt Surface/Level Binder - 0.69"



PAVEMENT CORE LOG

File No.:	9294	Project Name:	Pavement Coring -IL 53 from Arsenal Road to Hoff Road, Wilmington, Illinois								
Client:	Infrastructu	Infrastructure Engineering, Inc.									
Core No.	C-13	Date Cored:	11/28/22	Cored By:	Hard Rock Concrete Cutters	Measured By:	ВКР				
Core Location:	NB IL 53, L	ane 1, N41.383586, E-88.123	497 (See attached location m	ар)							
Core Diameter (in):	3.74	3.74 Core Height (in): 8.60 Notes:									





Concrete - 4.42"

Asphalt Binder - 1.18"

Asphalt Surface - 2.29"

Asphalt Surface/Level Binder - 0.71"



PAVEMENT CORE LOG

File No.:	9294	Project Name: Pavement Coring -IL 53 from Arsenal Road to Hoff Road, Wilmington, Illinois									
Client:	Infrastructu	Infrastructure Engineering, Inc.									
Core No.	C-14	Date Cored:	11/29/22	Cored By:	Hard Rock Concrete Cutters	Measured By:	Sponaugle				
Core Location:	Location: NB IL 53, Lane 2, N41.389800, E-88.118670 (See attached location map)										
Core Diameter (in):	3 /4	3.74 Core Height (in): 5.39 Notes:									





Concrete - 3.89"

Asphalt Surface - 0.57"

Asphalt Surface/Level Binder - 0.93"



PAVEMENT CORE LOG

File No.:	9294	9294 Project Name: Pavement Coring -IL 53 from Arsenal Road to Hoff Road, Wilmington, Illinois									
Client:	Infrastructu	Infrastructure Engineering, Inc.									
Core No.	C-15	Date Cored:	11/29/22	Cored By:	Hard Rock Concrete Cutters	Measured By:	Sponaugle				
Core Location:	on: NB IL 53, Lane 1, N41.390070, E-88.118560 (See attached location map)										
Core Diameter (in):	3.74	3.74 Core Height (in): 6.87 Notes:									





Concrete - 4.03"

Asphalt Binder - 2.84"



PAVEMENT CORE LOG

File No.:	9294	9294 Project Name: Pavement Coring -IL 53 from Arsenal Road to Hoff Road, Wilmington, Illinois									
Client:	Infrastructu	Infrastructure Engineering, Inc.									
Core No.	C-16	Date Cored:	11/29/22	Cored By:	Hard Rock Concrete Cutters	Measured By:	Sponaugle				
Core Location:	NB IL 53, L	ane 2, N41.392650, E-88.116	570 (See attached location m	ap)							
Core Diameter (in):	3.74	Core Height (in):	18.38	Notes:							



Separation/Debonding

Separation/Debonding

Separation/Debonding



Concrete - 2.87"

Asphalt Surface - 2.32"

Asphalt Surface - 2.07"

Asphalt Binder - 1.22"

Asphalt Binder - 5.06"

Visible void spaces

Asphalt Binder - 4.84"

All measurements are average.



PAVEMENT CORE LOG

File No.:	9294	Project Name:	Pavement Coring -IL 53 fr	Pavement Coring -IL 53 from Arsenal Road to Hoff Road, Wilmington, Illinois									
Client:	Infrastructu	Infrastructure Engineering, Inc.											
Core No.	C-16A	Date Cored:	11/29/22	Cored By:	Hard Rock Concrete Cutters	Measured By:	Sponaugle						
Core Location:	NB IL 53, L	NB IL 53, Lane 2, N41.392645, E-88.116570 (See attached location map)											
Core Diameter (in):	3.74	Core Height (in):	18.43	Notes:									





Separation/Debonding

Separation/Debonding

Separation/Debonding



Concrete - 3.19"

Vertical crack throughout

Asphalt Surface - 2.95"

Asphalt Binder - 1.20"

Asphalt Binder - 5.18"

Asphalt Binder - 5.90"



View N: C-16A location 5' S of C-16

All measurements are average.



Concrete Compressive Strength Testing 12/9/22



C-06, C-11, and C-15 concrete prior to testing.




C-06 after break

Concrete Compressive Strength Testing 12/9/22



C-11 after break



C-15 after break

Appendix B

IL Route 53/Baltimore Street Between Water Street and Kankakee Street

Pavement Core Location Maps

Table 2 – Pavement Core Thickness Summary

Pavement Core Profile

Pavement Core Photo Logs









Table 2 - PAVEMENT CORE THICKNESS WORKSHEET


File No : 9294	Pavement Coring - IL 53 from Arsenal to Hoff - Wilmington - PTB 196-016
County: Will	Technician : Bipin Kumar Patel/Paul Sponaugle
Section: IL Route 53/Baltimore St. from Water St. to Kankakee St.	Cores Taken on : 11/29/22

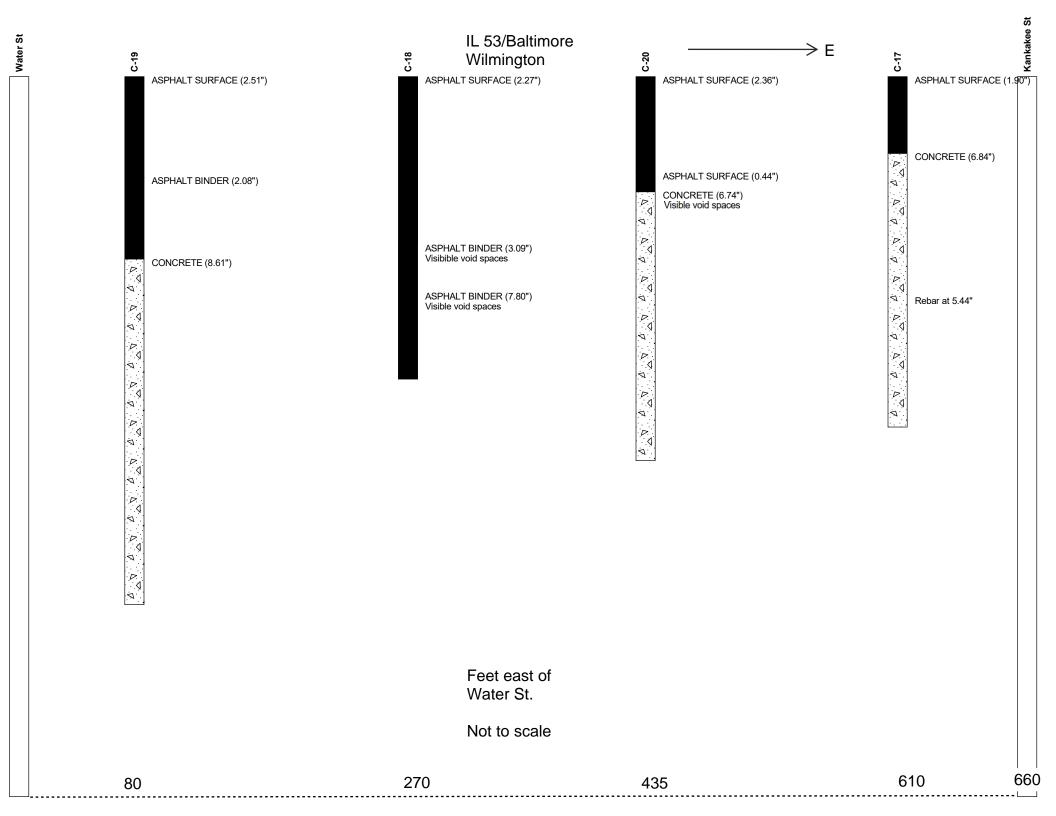
Core No.		Offset ¹	Coordinates		Top Lift	Top Lift	Intermediate/Bottom Lifts	Intermediate/Bottom	Total Thickness
	Location		Northing	Easting	Thickness (inches)	Pavement Type	Thickness (inches)	Lifts Pavement Types ²	(inches)
C-17	WB IL 53/Baltimore, Lane 1	6.9' LT	41.308511	-88.144832	1.90	Asphalt Surface	6.84	Concrete	8.74
C-18	WB IL 53/Baltimore, Lane 1	4.6' LT	41.308162	-88.145983	2.27	Asphalt Surface	10.89	Asphalt Binder	13.16
C-19	EB IL 53/Baltimore, Lane 1	6.2' LT	41.307894	-88.146570	2.51	Asphalt Surface	10.69	Asphalt Binder, Concrete	13.20
C-20	EB IL 53/Baltimore, Lane 1	4.0' LT	41.308276	-88.145392	2.36	Asphalt Surface	7.18	Asphalt Surface, Concrete	9.54

¹ Offset measured from the outside/inside edge of pavement.

www.interraservices.com

² Refer to attached core logs for details.









PAVEMENT CORE LOG

File No.:	9294	Project Name:	Pavement Coring -IL 53 from Arsenal Road to Hoff Road, Wilmington, Illinois								
Client:	Infrastructure Engineering, Inc.										
Core No.	C-17	Date Cored:	11/29/22	Cored By:	Hard Rock Concrete Cutters	Measured By:	Sponaugle				
Core Location:	Core Location: WB Baltimore, Lane 1, N41.308511, E-88.144832 (See attached location map)										
Core Diameter (in):	3 /4	3.74 Core Height (in): 8.74 Notes:									



Separation/Debonding

Break at rebar



Asphalt Surface - 1.90"

Concrete - 6.84"



PAVEMENT CORE LOG

File No.:	9294	Project Name: Pavement Coring -IL 53 from Arsenal Road to Hoff Road, Wilmington, Illinois									
Client:	Infrastructure Engineering, Inc.										
Core No.	C-18	Date Cored:	11/29/22	Cored By:	Hard Rock Concrete Cutters	Measured By:	Sponaugle				
Core Location:	WB Baltime	WB Baltimore, Lane 1, N41.308162, E-88.145983 (See attached location map)									
Core Diameter (in):	3.74	3.74 Core Height (in): 13.16 Notes:									



Separation/Debonding



Asphalt Surface - 2.27"

Asphalt Binder - 3.09"
Visible void spaces

Asphalt Binder - 7.80"

Visible void spaces



PAVEMENT CORE LOG

File No.:	9294	9294 Project Name: Pavement Coring -IL 53 from Arsenal Road to Hoff Road, Wilmington, Illinois									
Client:	Infrastructure Engineering, Inc.										
Core No.	C-19	Date Cored:	11/29/22	Cored By:	Hard Rock Concrete Cutters	Measured By:	Sponaugle				
Core Location:	ation: EB Baltimore, Lane 1, N41.307894, E-88.146570 (See attached location map)										
Core Diameter (in):	3.74	3.74 Core Height (in): 13.20 Notes:									



Separation/Debonding



Asphalt Surface - 2.51"

Asphalt Binder - 2.08"

Concrete - 8.61"



PAVEMENT CORE LOG

File No.:	9294 Project Name: Pavement Coring -IL 53 from Arsenal Road to Hoff Road, Wilmington, Illinois									
Client:	Infrastructure Engineering, Inc.									
Core No.	C-20	Date Cored:	11/29/22	Cored By:	Hard Rock Concrete Cutters	Measured By:	Sponaugle			
Core Location:	n: EB Baltimore, Lane 1, N41.308276, E-88.145392 (See attached location map)									
Core Diameter (in):	3.74	3.74 Core Height (in): 9.54 Notes:								



Separation/Debonding



Asphalt Surface - 2.36"

Asphalt Surface - 0.44"

Concrete - 6.74"

Visible void spaces