01-15-2021 LETTING ITEM 058

STATE OF ILLINOIS DEPARTMENT OF TRANSPORTATION

FOR INDEX OF SHEETS, SEE SHEET NO. 2

TRAFFIC DATA

2019 ADT = 13800 (ACTUAL)2021 ADT = 14100 (ESTIMATED)2041 ADT = 16800 (ESTIMATED)SU = 4.0% MU = 2.4%

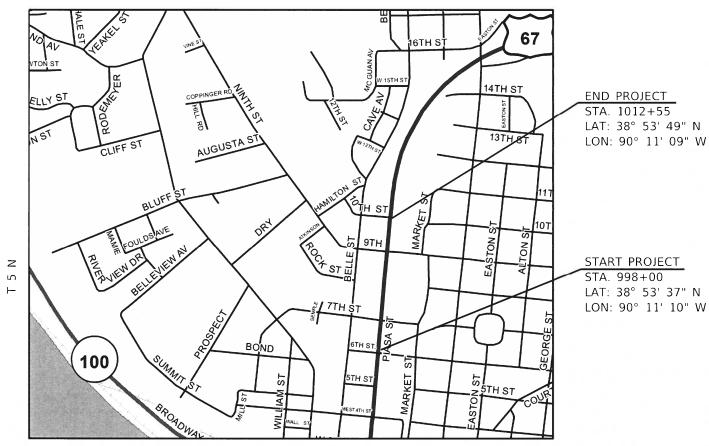
DESIGN DESIGNATION

OTHER PRINCIPAL ARTERIAL

PROPOSED HIGHWAY PLANS

FAP ROUTE 10 (US 067) SECTION 261PP-1 PATCHING MADISON COUNTY

C-98-130-20





GROSS LENGTH = 1320 FT. = .25 MILE NET LENGTH = 1320 FT. = .25 MILE

FULL SIZE PLANS HAVE BEEN PREPARED USING STANDARD

ENGINEERING SCALES. REDUCED SIZED PLANS WILL NOT CONFORM TO STANDARD SCALES. IN MAKING MEASUREMENTS ON REDUCED PLANS, THE ABOVE SCALES MAY BE USED.

JOINT UTILITY LOCATION INFORMATION FOR EXCAVATORS 1-800-892-0123 OR 811

PROJECT ENGINEER: HERVE GELIN (618)-346-3179 PROJECT MANAGER: ROBERT HUGHES (618)-346-3187

CONTRACT NO. 76N91


J.U.L.I.E.

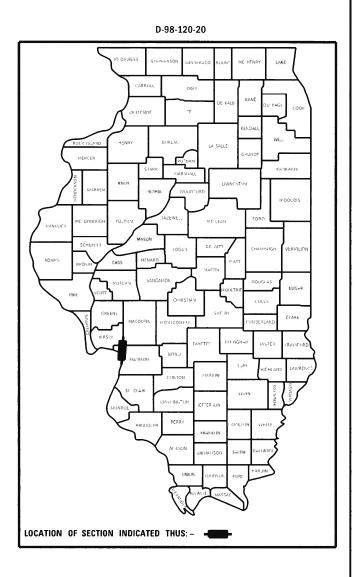
Ο


Ο

Ο

Ο







INDEX OF SHEETS

- COVER SHEET 1
- INDEX OF SHEETS, HIGHWAY STANDARDS, 2 GENERAL NOTES AND COMMITMENTS
- 3 SUMMARY OF OUANTITIES
- 4 TYPICAL SECTIONS
- 5 PARTIAL DEPTH PATCHING, FULL DEPTH PATCHING SCHEDULES
- 6 PAVEMENT MARKING SCHEDULES

HIGHWAY STANDARDS

- 000001-08 STANDARD SYMBOLS, ABBREVIATIONS AND PATTERNS
- 001001-02 AREAS OF REINFORCEMENT BARS
- 001006 DECIMAL OF AN INCH AND OF A FOOT
- 420001-09 PAVEMENT JOINTS
- 442101-09 CLASS B PATCHES
- 442201-03 CLASS C AND D PATCHES
- 701101-05 OFF-ROAD OPERATIONS, MULTILANE, 15' (4.5m) TO 24" (600mm) FROM PAVEMENT EDGE
- 701106-02 OFF-ROAD OPERATIONS, MULTILANE, MORE THAN 15' (4.5m) AWAY
- 701427-05 LANE CLOSURE, MULTILANE, INTERMITTENT OR MOVING OPERATION, FOR SPEEDS ≤ 40 MPH
- URBAN LANE CLOSURE, MULTILANE, 1W OR 2W WITH MOUNTABLE MEDIAN 701606-10
- 701701-10 URBAN LANE CLOSURE, MULTILANE INTERSECTION
- TRAFFIC CONTROL DEVICES 701901-08
- 780001-05 TYPICAL PAVEMENT MARKINGS
- 781001-04 TYPICAL APPLICATIONS RAISED REFLECTIVE PAVEMENT MARKERS

GENERAL NOTES

UTILITIES KNOWN TO HAVE FACILITIES WITHIN THE PROJECT AREA ARE AS FOLLOWS: 1.

CITY OF ALTOI SANITARY SEWER 101 EAST THIRD S	N BURI STREET, ALTON IL 62002		JULIE ME	MBER		7. ONL BE F	
CITY OF ALTO LIGHTING 101 EAST THIRD S		ed, Aerial	JULIE ME	MBER		8. THE UND	
AMEREN ILLIN GAS & ELECTRIC 2143 VADALABEN		ed, aerial	JULIE ME	MBER		MIXT AC/P RAP	G:
AT&T ILLINOIS COMMUNICATIONS 213 E. 3RD ST., 2		IED, AERIAL	JULIE ME	MBER		DESI MIX (GR4 FRIC	CON ADAT TION
CABLE TV	, -	IED, AERIAL	JULIE ME	MBER*		QUA PRO	
WATER AND SANI	ICAN WATER COMPANY TARY SEWER BUR DRIVE P.O. BOX 186, ALTON,	IED	JULIE ME	MBER*			ΊΙΤ
	U.L.I.E. (800)892-0123 A TED INDIVIDUALLY.	RE INDICATED	BY AN *.	NON-J.U.L.I.E. MEMBERS		NONE	
	USER NAME = HUGHESRD	DESIGNED -		REVISED -			
		DRAWN		REVISED	STATE OF IL	LINOIS	
	PLOT SCALE = 40.0000 ' / in.	CHECKED		REVISED	DEPARTMENT OF TR	ANSPORTATI	ON
	PLOT DATE = 9/30/2020	DATE		REVISED			

- 2. NO SURVEY WAS PERFORMED FOR THIS PROJECT AND THE PLANS WERE CREATED USING MICROFILM AND FIELD MEASUREMENTS.
- 3. THE USE OF VIBRATORY ROLLERS WILL NOT BE PERMITTED WITHIN THE CITY LIMITS OF ALTON. THIS DOES NOT RELIEVE THE CONTRACTOR OF DENSITY REOUIREMENTS FOR THE CONSTRUCTION OF THE BITUMINOUS PAVEMENTS AS SPECIFIED IN SECTIONS 406 & 407 OF THE STANDARD SPECIFICATIONS
- SUFFICIENT PAVEMENT MARKING HAS BEEN CALCULATED TO PROVIDE FOR 4 TEMPORARY PAVEMENT MARKING SHOULD IT BE DEEMED NECESSARY. IF NEEDED, IT SHOULD BE APPLIED ACCORDING TO THE PAVEMENT MARKING SCHEDULE.
- THE RESIDENT ENGINEER SHALL VERIFY THE EXISTENCE OF HIGHWAY LIGHTING AND/OR 5. INTELLIGENT TRANSPORTATION SYSTEMS (I.T.S) UTILITIES WITHIN THE PROJECT LIMITS. IF HIGHWAY LIGHTING AND/OR I.T.S. EXISTS WITHIN THE PROJECT LIMITS, AND IF THESE ITEMS REQUIRE LOCATING, THE CONTRACTOR SHALL BE DIRECTED TO DO SO ACCORDING TO SECTION 803 OF THE STANDARD SPECIFICATIONS. THIS WORK SHALL BE PAID FOR ACCORDING TO ARTICLE 109.04 OF THE STANDARD SPECIFICATIONS.
- 6 THE DEPARTMENT STRONGLY ENCOURAGES THE PRIME CONTRACTOR AND THEIR APPROVED SUB-CONTRACTORS TO HIRE MINORITY, WOMEN AND DISADVANTAGED INDIVIDUALS FROM ITS FEDERALLY FUNDED HIGHWAY CONSTRUCTION CAREERS TRAINING PROGRAM (HCCTP) TO HELP DISADVANTAGED INDIVIDUALS IN HIGHWAY CONSTRUCTION-RELATED SKILLS, E.G., MATH FOR THE TRADES, JOB READINESS, TECHNICAL SKILLS COURSEWORK (CARPENTRY, CONCRETE FLATWORK, BLUEPRINT READING, SITE PLANS, SITE WORK, TOOLS USE, ETC.) AND OSHA 10 AND TRAINEE GOALS.
- 7. ONLY SHORT TERM PAVEMENT MARKING REMOVAL FROM THE FINAL SURFACE SHALL BE PAID FOR AS "SHORT TERM PAVEMENT MARKING REMOVAL"
- THE INTENT OF THE MILLING IS TO REMOVE THE HMA RESURFACING ONLY. THE 8. UNDERLYING CONCRETE SHALL NOT BE DISTURBED.

MIXTURE USE:	PATCHING
AC/PG:	PG 64-22
RAP % (MAX):	SEE SPECIAL PROVISI
DESIGN AIR VOIDS:	4.0% @ NDES=90
MIX COMPOSITION:	IL 9.5
(GRADATION)	
FRICTION AGG:	MIXTURE "D"
QUALITY MGMT:	QC/QA
PROGRAM	

COMMITMENTS

SCALE: NTS SHEET 1 OF 1 SHEET

GENERAL N

MEET WORKFORCE AND TRAINEE GOALS. THIS PROGRAM IS TRAINING MINORITIES, WOMEN AND HOUR CERTIFICATION. TO PREPARE THEM FOR A CAREER IN THE HIGHWAY CONSTRUCTION TRADES. GRADUATES ARE WELL-TRAINED AND READY TO BECOME PRODUCTIVE ENTRY-LEVEL CONSTRUCTION WORKERS. CONTACT THE DISTRICT 8 EEO OFFICE AT 618-346-3360 AND/OR THE HCCTP COORDINATOR AT 618-874-6528 TO LEARN MORE ABOUT THE PROGRAM AND FOR ASSISTANCE IN MEETING WORKFORCE

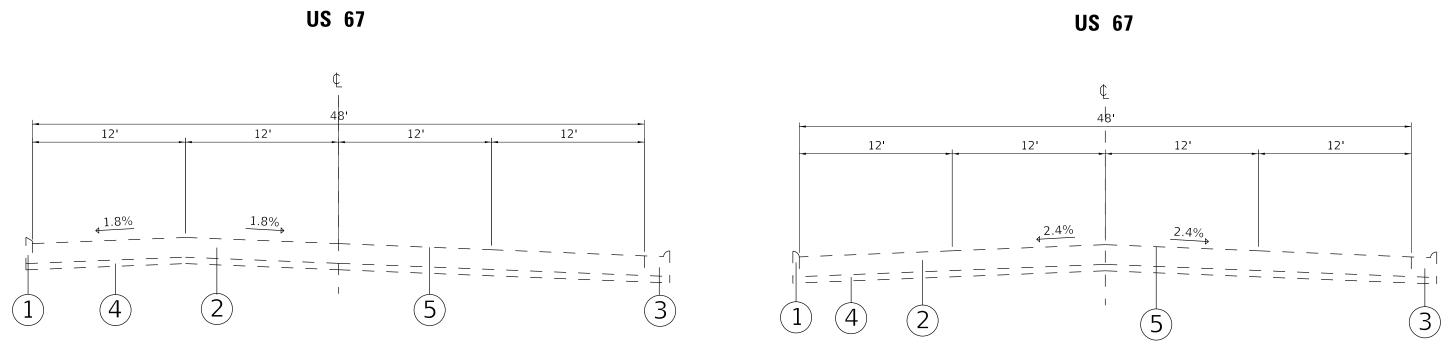
REV. - MS

NOTES		SECTION	COUNTY	TOTAL SHEETS	SHEET NO.
		261PP-1	MADISON	6	2
			CONTRACT	NO. 76	5N91
TS STA TO STA		ILLINOIS FED. AI	D PROJECT		

		SUMMARY OF QUANT	ITIES		CONSTR.CODE 100% STATE
	1				ROADWAY
	CODE NO.	ITEM	UNIT	TOTAL QUANTITY	006
					URBAN
	40600290	BITUMINOUS MATERIALS (TACK COAT)	POUND	1010	1010
	44200970	CLASS B PATCHES, TYPE II, 10 INCH	SQ YD	16	16
	44201298	DOWEL BAR 1 1/4"	EACH	20	20
	44213200	SAW CUTS	FOOT	72	72
	67100100	MOBILIZATION	L SUM	1	1
	70102625	TRAFFIC CONTROL AND PROTECTION, STANDARD 701606	L SUM	1	1
	,0102023			-	-
	70102635	TRAFFIC CONTROL AND PROTECTION, STANDARD 701701	L SUM	1	1
	/0102055	TRAFFIC CONTROL AND PROTECTION, STANDARD /01/01		1	1
	70300100	SHORT TERM PAVEMENT MARKING	FOOT	301	301
	70300150	SHORT TERM PAVEMENT MARKING REMOVAL	SQ FOOT	100.4	100.4
k _	78001110	PAINT PAVEMENT MARKING - LINE 4"	FOOT	6230	6230
* _	78100100	RAISED REFLECTIVE PAVEMENT MARKER	EACH	74	74
	78300200	RAISED REFLECTIVE PAVEMENT MARKER REMOVAL	EACH	74	74
	X4406620	PARTIAL DEPTH REMOVAL, TYPE IV, 2"	SQ YD	1802	1802
┢	X4421000	PARTIAL DEPTH PATCHING	TON	203	203

* SPECIALTY ITEM

USER NAME = HUGHESRD	DESIGNED	REVISED			F.A.P. BTE	SECTION		OTAL SHEET HEETS NO	
	DRAWN	REVISED	STATE OF ILLINOIS	SUMMARY OF	10	261PP-1	MADISON	6 3	
PLOT SCALE = 40.0000 ' / in.	CHECKED -	REVISED -	DEPARTMENT OF TRANSPORTATION					CONTRACT N	VO. 76N91
PLOT DATE = 9/30/2020	DATE	REVISED		SCALE: NTS SHEET 1 OF 1 SHE	ETS STA TO STA		ILLINOIS FED. A	D PROJECT	



TYPICAL SECTION

STA. 998+00 TO STA. 1009+02

LEGEND

- 1) EXISTING PCC CURB
- 2) EXISTING REINFORCED PCC PAVEMENT 9 1/4"
- 3) EXISTING COMBINATION CONCRETE CURB AND GUTTER TYPE B 6.24
- 4) EXISTING SUBBASE GRANULAR MATERIAL TYPE C
- 5) HMA SURFACE COURSE 2" INTERMITTENT PATCHES

USER NAME = HUGHESRD	DESIGNED -	REVISED -						F.A.P. BTE	SECTION	COUNTY TOTAL S	HEET
	DRAWN	REVISED -	STATE OF ILLINOIS			TYPICAL SECTIONS		10	261 PP-1	MADISON 6	4
PLOT SCALE = 40.0000 ' / in.	CHECKED	REVISED -	DEPARTMENT OF TRANSPORTATION							CONTRACT NO. 76N	91
PLOT DATE = 9/30/2020	DATE	REVISED -		SCALE: NTS	SHEET 1	OF 1 SHEETS STA. 998+00	TO STA. 1012+55		ILLINOIS FED. A	ID PROJECT	

TYPICAL SECTION

STA. 1009+02 TO STA. 1012+55

PARTIAL DEPTH PATCHING SCHEDULE

					001120022	
STATION	LOCATION	LENGTH	WIDTH	DEPTH	PARTIAL DEPTH REMOVAL TYPE 4, 2"	PARTIAL DEPTH PATCHING
		(FT)	(FT)	(IN)	(SQ YD)	(TON)
998+79.01 to 1012+55.62	NORTHBOUND PAVEMENT STRIP	1380	4	2	614	69
998+79.01 to 1008+57.62	CENTERLINE PAVEMENT STRIP, SOUTH OF 9TH STREET	980	4	2	436	49
1009+01.62 to 1012+55.62	CENTERLINE PAVEMENT STRIP, NORTH OF 9TH STREET	355	4	2	158	18
998+79.01 to 1008+57.62	SOUTHBOUND PAVEMENT STRIP, SOUTH OF 9TH STREET	980	4	2	436	49
1009+01.62 to 1012+55.62	SOUTHBOUND PAVEMENT STRIP, NORTH OF 9TH STREET	355	4	2	158	18
	TOTAL	•	·		1802	203

	FULL DEPTH PATCHING SCHEDULE										
STATION	LOCATION	CLASS	LENGTH	WIDTH	THICKNESS	CLASS B PATCHES, TYPE II, 10 INCH	DOWEL BARS 1 1/4"	SAWCUTS			
		(FT)	(FT)	(FT)	(IN)	(SQ YD)	(EACH)	(FT)			
998+79.01	IN FRONT OF BUS STOP	В	6	12	12	8	10	36			
998+79.01	IN FRONT OF BUS STOP	В	6	12	12	8	10	36			
	TOTAL	,	16	20	72						

USER NAME = HUGHESRD	DESIGNED	REVISED -						F.A.P. BTE	SECTION	COUNTY TO	JTAL SHEET
	DRAWN	REVISED	STATE OF ILLINOIS			SCHEDULES		10	261PP-1	MADISON	6 5
PLOT SCALE = 40.0000 ' / in.	CHECKED	REVISED	DEPARTMENT OF TRANSPORTATION							CONTRACT N	IO. 76N91
PLOT DATE = 9/30/2020	DATE	REVISED		SCALE: NTS	SHEET 1	OF 2 SHEETS STA	TO STA		ILLINOIS FED. A	ID PROJECT	

	PAVEN	IENT N	IARK I	NG SC	HEDULI	Ξ			
		PAINT	PAINT PAVEMENT MARKING - LINE 4"				VE PAVEMENT MARKERS	RAISED REFLECTIVE PAVEMENT	
STATION	LOCATION	SOLID WHITE	SOLID YELLOW	SKIP DASH WHITE	SKIP DASH YELLOW	AMBER	CRYSTAL	MARKER REMOVAL	
		(FT)	(FT)	(FT)	(FT)	(EACH)	(EACH)	(EACH)	
998+79.01 to 1008+14.01	NORTHBOUND PAVEMENT STRIP, SOUTH OF 9TH STREET			230			23	23	
1009+25.62 to 1010+25.62	NORTHBOUND PAVEMENT STRIP, NORTH OF 9TH STREET			50			5	5	
998+79.01 to 1005+69.01	CENTERLINELINE PAVEMENT STRIP, SOUTH OF 9TH STREET		1380			18		18	
1009+25.62 to 1012+55.62	CENTERLINELINE PAVEMENT STRIP, NORTH OF 9TH STREET		660			8		8	
1006+32.62 to 1008+57.62	SOUTHBOUND PAVEMENT STRIP, SOUTH OF 9TH STREET		450			6		6	
998+79.01 to 1002+59.01	SOUTHBOUND PAVEMENT STRIP, SOUTH OF 9TH STREET			100			9	9	
1011+95.62 to 1012+55.62	SOUTHBOUND PAVEMENT STRIP, NORTH OF 9TH STREET		120			2		2	
1009+25.62 to 1010+50.62	SOUTHBOUND PAVEMENT STRIP, NORTH OF 9TH STREET	125					3	3	
	SUBTOTAL	125	2610	380	0	34	40	74	
	TOTAL		·	3115			74	74	

SHOF	RT TERM PAVEMENT MARKI	NG SCHEDUL	.E
		SHORT TERM PAV	/EMENT MARKING
STATION	LOCATION	SKIP DASH YELLOW	SKIP DASH WHITE
		(FT)	(FT)
998+79.01 to 1008+14.01	NORTHBOUND PAVEMENT STRIP, SOUTH OF 9TH STREET		92
1009+25.62 to 1010+25.62	NORTHBOUND PAVEMENT STRIP, NORTH OF 9TH STREET		20
998+79.01 to 1005+69.01	CENTERLINE PAVEMENT STRIP, SOUTH OF 9TH STREET	69	
1009+25.62 to 1012+55.62	CENTERLINE PAVEMENT STRIP, NORTH OF 9TH STREET	33	
1006+32.62 to 1008+57.62	SOUTHBOUND PAVEMENT STRIP, SOUTH OF 9TH STREET	22.5	
998+79.01 to 1002+59.01	SOUTHBOUND PAVEMENT STRIP, SOUTH OF 9TH STREET		40
1011+95.62 to 1012+55.62	SOUTHBOUND PAVEMENT STRIP, NORTH OF 9TH STREET	12	
1009+25.62 to 1010+50.62	SOUTHBOUND PAVEMENT STRIP, NORTH OF 9TH STREET		12.5
	SUBTOTAL	136.5	164.5
	TOTAL	3()1

	USER NAME = HUGHESRD	DESIGNED	REVISED								F.A.P. BTE	SECTION	COUNTY	TOTAL SHEETS	SHEET NO.
		DRAWN	REVISED -	STATE OF ILLINOIS	SCHEDULES					10	261PP-1	MADISON	6	6	
	PLOT SCALE = 40.0000 ' / in.	CHECKED	REVISED -	DEPARTMENT OF TRANSPORTATION									CT NO. 76N91		
	PLOT DATE = 9/30/2020	DATE	REVISED		SCALE: NTS	SHEET 2	OF 2 S	SHEETS	STA	to sta	ILLINOIS FED. AID PROJECT				